

# Minnesota Department of Health WEEKLY COVID-19 REPORT 3/25/2021

This MDH Weekly COVID-19 Report presents data in an easy to interpret way and enhances the information provided in the daily Situation Update for COVID-19 web page with trends and situational insights as well as trends over time.

- <u>Minnesota Situation Update for Coronavirus Disease 2019 (COVID-19) (https://www.health.state.mn.us/diseases/coronavirus/situation.html)</u> updated daily at 11 a.m.
- Coronavirus Disease 2019 (COVID-19) (https://www.cdc.gov/coronavirus/2019-nCoV/)
- Neighboring states' COVID-19 information:
- Wisconsin: COVID-19 (Coronavirus Disease) (https://www.dhs.wisconsin.gov/covid-19/)
- <u>Iowa: Novel Coronavirus (COVID-19) (https://idph.iowa.gov/Emerging-Health-Issues/Novel-Coronavirus)</u>
- North Dakota: Coronavirus (https://www.health.nd.gov/diseases-conditions/coronavirus/)
- South Dakota: Novel Coronavirus Updates and Information (https://doh.sd.gov/news/Coronavirus.aspx)

#### **Contents**

| About Minnesota COVID-19 Data2         |
|--|
| COVID-19 Overview Summary3             |
| Laboratory Tests for COVID-19          |
| Positive COVID-19 Cases                |
| Cases by County of Residence           |
| Hospitalizations, ICU Hospitalizations |
| COVID-19 Deaths                        |
| Demographics: Age                      |
| Demographics: Gender24                 |
| Demographics: Race & Ethnicity         |
| Demographics: Interview Language       |
| Likely Exposure                        |
| Residence Type31                       |

| Cases among Health Care Workers<br>High Risk Exposures in Health Care Workers                                    |    |
|--|----|
| Potential Exposure in Child Care Settings  | 34 |
| Cases Associated with PK - Grade 12 School Buildings<br>PreK-12 School Buildings Reporting Cases                 |    |
| Cases that have an Affiliation with nstitutes of Higher Education (IHE) Minnesota IHE Facilities Reporting Cases |    |
| Cases Associated with Congregate Care Settings<br>Congregate Care Facility Outbreaks                             |    |
| Response Metrics: Testing and Interview Timing   | 41 |
| Syndromic Surveillance   | 42 |
|  |    |

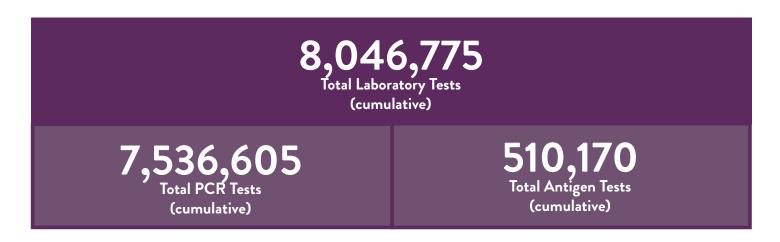


health.mn.gov/coronavirus

## About Minnesota COVID-19 Data

- Data is for cases that were tested and returned positive. Many people with COVID-19 are not tested, so the cases in this report represent only a fraction of the total number of people in Minnesota who have had COVID-19.
  - The COVID-19 case definition now includes both polymerase chain reaction (PCR) testing and antigen testing. Positive PCR test results are considered confirmed cases. Positive antigen test results are considered probable cases.
- All data is preliminary and may change as cases are investigated.
  - Many data points are collected during case interviews. Data presented below is for all cases, regardless of interview status. Data for cases pending interview may be listed as "unknown/missing".
- Weekly data is reported by MMWR week, which is the week of the year assigned by the National Notifiable Diseases Surveillance System for the purposes of disease reporting and publishing.
- Numbers listed as cumulative total are cumulative since Jan. 20, 2020 for confirmed (PCR) tests and cases, and since Sept. 1, 2020 for probable (antigen) tests and cases.
- More information on the MN Phases of Reopening can be found in the Minnesota's Stay Safe Plan (https://mn.gov/covid19/stay-safe/stay-safe-plan/index.jsp) Phase 3+ includes: Phase 3 with mask mandate (starting 7/25), Phase 3 with mask mandate and changes in social gathering limits (starting 11/13), "Dial back to save lives" (starting 11/20), "Safely reopening pools..." (starting 1/4), and "Protecting recent progress and cautiously resuming certain activities" (starting 1/10).

## **COVID-19 Overview Summary**





26,936
Total Hospitalizations
(cumulative)

5,536
Total ICU Hospitalizations
(cumulative)

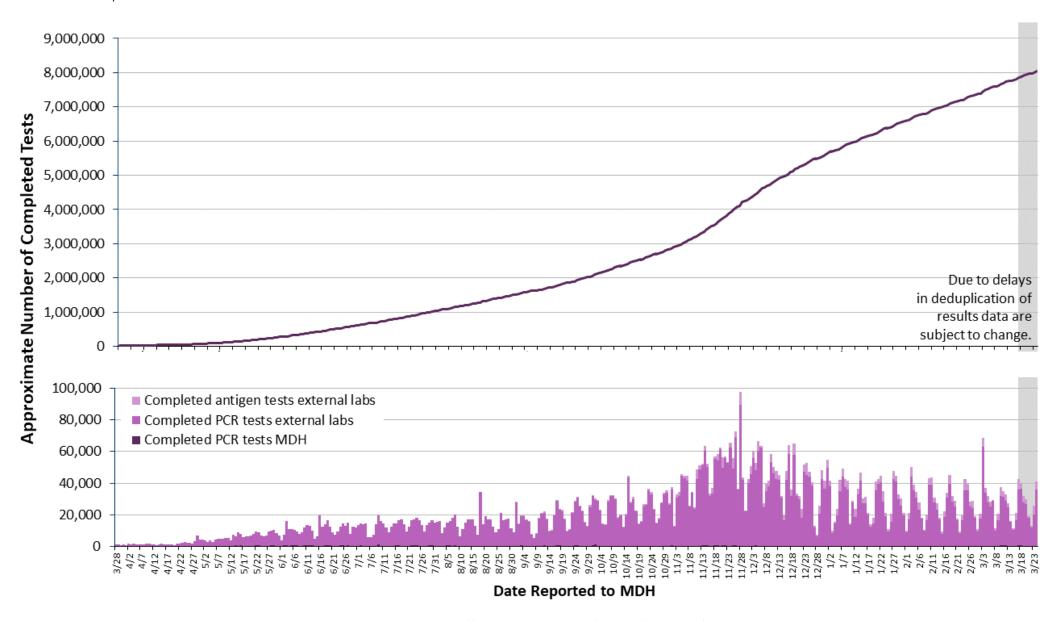
6,814
Total Deaths
(cumulative)

492,058
Total No Longer Needing Isolation (cumulative)

## **Laboratory Tests for COVID-19**

8,046,775
Total Laboratory Tests
(cumulative)

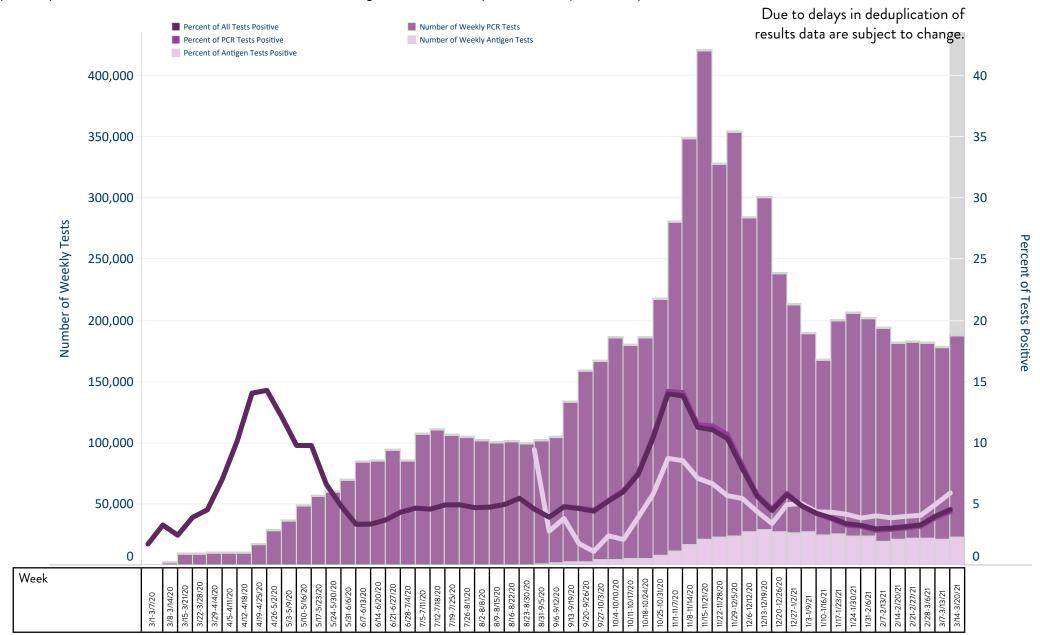
Testing numbers show how many total tests have been done for people who live in Minnesota. Some people get tested more than once. Tests are reported per test to account for changes in testing capacity and for individuals who are tested more than once over the course of the pandemic. Total laboratory tests includes both PCR and antigen tests. Tests are reported by the date the test was run in the laboratory.



■ Current data: Minnesota Situation Update for Coronavirus Disease 2019 (COVID-19) (https://www.health.state.mn.us/diseases/coronavirus/situation.html)

## Number of Tests and Percent Positive by Week

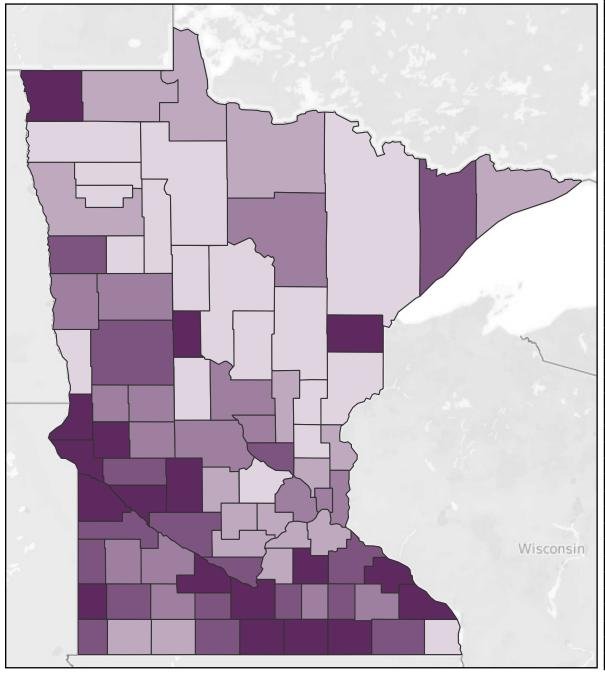
Number of tests and percentage positive by date of laboratory testing. Only tests reported by laboratories reporting both positive and negative results are included in positivity calculations. Numbers include both PCR and antigen tests. Percent positive is the percent of positive tests from the total number of tests.



## Laboratory Test Rates by County of Residence

14,364 tests per 10,000 people statewide

Cumulative rate of tests by county of residence per 10,000 people. Only tests reported by laboratories reporting both positive and negative results are included. Numbers include both PCR and antigen tests.

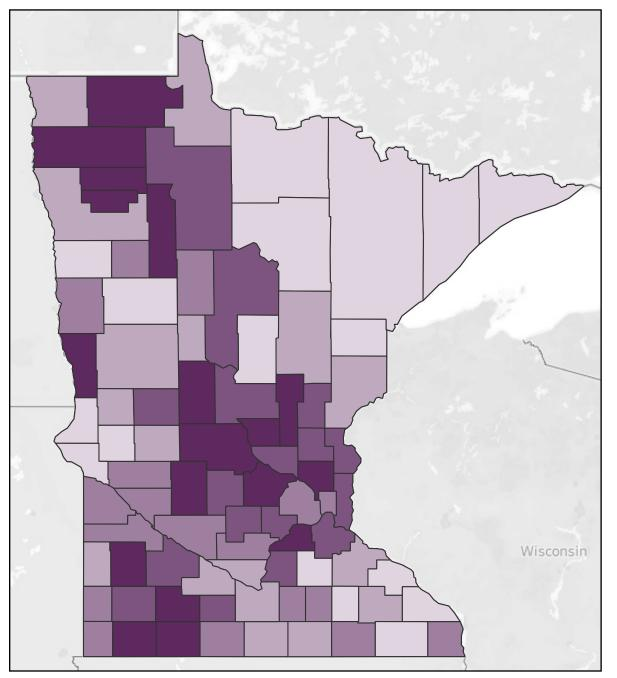


| ACIIC             | <b>G</b>        |                 | tests per 10,000 people statewide |                 |                 |
|-------------------|-----------------|-----------------|-----------------------------------|-----------------|-----------------|
| County            | Number of Tests | Cumulative Rate | County                            | Number of Tests | Cumulative Rate |
| Aitkin            | 14,089          | 8,898           | Martin                            | 31,357          | 15,707          |
| Anoka             | 407,204         | 11,720          | McLeod                            | 44,869          | 12,524          |
| Becker            | 47,214          | 13,980          | Meeker                            | 27,420          | 11,881          |
| Beltrami          | 46,358          | 10,052          | Mille Lacs                        | 31,953          | 12,420          |
| Benton            | 57,324          | 14,411          | Morrison                          | 46,783          | 14,199          |
| Big Stone         | 10,590          | 21,112          | Mower                             | 67,351          | 17,007          |
| Blue Earth        | 106,829         | 16,108          | Murray                            | 12,773          | 15,292          |
| Brown             | 43,870          | 17,401          | Nicollet                          | 51,247          | 15,169          |
| Carlton           | 58,939          | 16,584          | Nobles                            | 25,353          | 11,609          |
| Carver            | 112,111         | 11,165          | Norman                            | 10,078          | 15,365          |
| Cass              | 23,788          | 8,197           | Olmsted                           | 224,138         | 14,643          |
| Chippewa          | 21,253          | 17,696          | Otter Tail                        | 86,782          | 14,964          |
| Chisago           | 67,433          | 12,322          | Pennington                        | 13,481          | 9,504           |
| Clay              | 90,444          | 14,402          | Pine                              | 26,400          | 9,063           |
| Clearwater        | 7,552           | 8,570           | Pipestone                         | 15,647          | 17,035          |
| Cook              | 6,481           | 12,203          | Polk                              | 34,399          | 10,889          |
| Cottonwood        | 16,163          | 14,213          | Pope                              | 15,537          | 14,150          |
| Crow Wing         | 64,482          | 10,098          | Ramsey                            | 747,526         | 13,805          |
| Dakota            | 534,156         | 12,773          | Red Lake                          | 3,476           | 8,673           |
| Dodge             | 30,364          | 14,753          | Redwood                           | 20,303          | 13,243          |
| Douglas           | 53,163          | 14,290          | Renville                          | 23,260          | 15,801          |
| Faribault         | 24,287          | 17,478          | Rice                              | 138,851         | 21,113          |
| Fillmore          | 33,369          | 15,975          | Rock                              | 15,159          | 16,104          |
| Freeborn          | 53,611          | 17,562          | Roseau                            | 19,170          | 12,398          |
| Goodhue           | 69,924          | 15,129          | Scott                             | 173,798         | 12,122          |
| Grant             | 7,834           | 13,193          | Sherburne                         | 141,121         | 15,137          |
| Hennepin          | 1,745,271       | 14,126          | Sibley                            | 19,201          | 12,876          |
| Houston           | 18,657          | 9,997           | St. Louis                         | 297,185         | 14,853          |
| Hubbard           | 16,741          | 8,025           | Stearns                           | 215,015         | 13,711          |
| Isanti            | 39,844          | 10,223          | Steele                            | 51,607          | 14,071          |
| Itasca            | 59,580          | 13,181          | Stevens                           | 16,312          | 16,672          |
| Jackson           | 10,854          | 10,803          | Swift                             | 14,983          | 15,921          |
| Kanabec           | 11,429          | 7,141           | Todd                              | 25,906          | 10,600          |
| Kandiyohi         | 68,754          | 16,117          | Traverse                          | 6,076           | 18,208          |
| Kittson           | 7,374           | 17,003          | Wabasha                           | 38,847          | 18,068          |
| Koochiching       | 15,358          | 12,146          | Wadena                            | 25,485          | 18,676          |
| Lac qui Parle     | 11,047          | 16,310          | Waseca                            | 27,640          | 14,695          |
| Lake              | 15,878          | 15,023          | Washington                        | 353,334         | 13,948          |
| Lake of the Woods | 4,429           | 11,628          | Watonwan                          | 16,422          | 14,966          |
| Le Sueur          | 34,008          | 12,153          | Wilkin                            | 6,238           | 9,834           |
| Lincoln           | 8,566           | 15,010          | Winona                            | 90,974          | 17,892          |
| Lyon              | 36,167          | 13,997          | Wright                            | 142,523         | 10,737          |
| Mahnomen          | 5,090           | 9,244           | Yellow Medicine                   | 15,211          | 15,414          |
| Marshall          | 8,497           | 9,047           | Unknown/missing                   | 402,080         |                 |

## Percent of Tests Positive by County of Residence

6.5%
% positive statewide (cumulative)

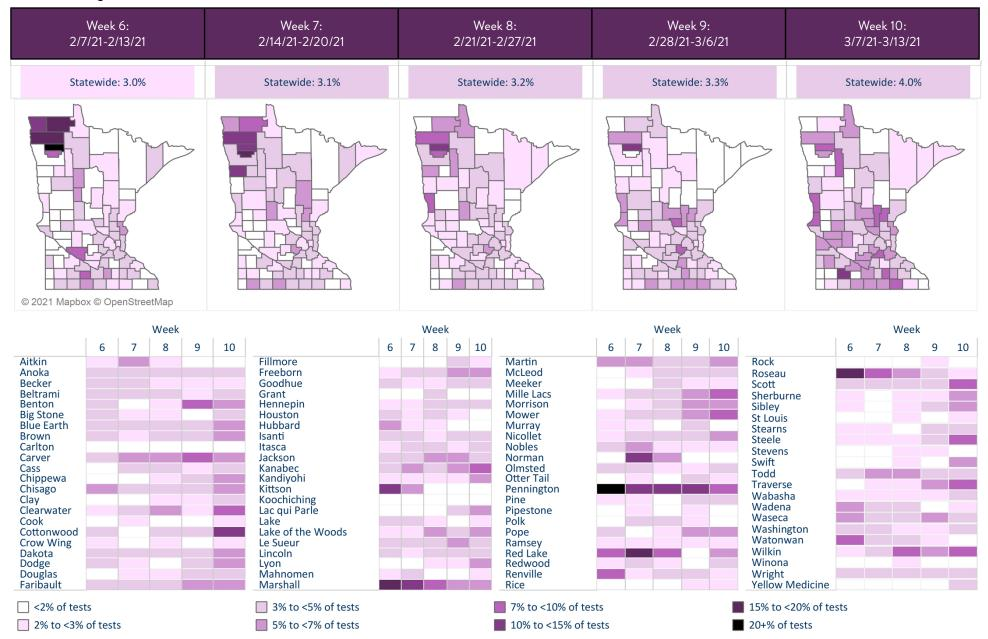
Positive number of tests and positivity calculations include only tests reported by labs that report both positive and negative results. Percent positive is the percent of positive tests from the total number of tests by county of residence. Numbers include both PCR and antigen tests.



|                   |            | % positive states | ride (cumulative) |
|-------------------|------------|-------------------|-------------------|
| County            | % Positive | County            | % Positive        |
| Aitkin            | 5.2%       | Martin            | 6.5%              |
| Anoka             | 8.5%       | McLeod            | 7.0%              |
| Becker            | 5.0%       | Meeker            | 7.8%              |
| Beltrami          | 7.1%       | Mille Lacs        | 7.8%              |
| Benton            | 7.9%       | Morrison          | 7.3%              |
| Big Stone         | 4.6%       | Mower             | 6.4%              |
| Blue Earth        | 6.0%       | Murray            | 7.6%              |
| Brown             | 6.0%       | Nicollet          | 5.6%              |
| Carlton           | 4.5%       | Nobles            | 15.2%             |
| Carver            | 7.5%       | Norman            | 3.7%              |
| Cass              | 7.1%       | Olmsted           | 5.3%              |
| Chippewa          | 6.6%       | Otter Tail        | 5.4%              |
| Chisago           | 7.2%       | Pennington        | 8.2%              |
| Clay              | 6.7%       | Pine              | 5.7%              |
| Clearwater        | 8.7%       | Pipestone         | 6.6%              |
| Cook              | 2.4%       | Polk              | 5.6%              |
| Cottonwood        | 8.8%       | Pope              | 5.5%              |
| Crow Wing         | 4.8%       | Ramsey            | 6.4%              |
| Dakota            | 7.5%       | Red Lake          | 8.2%              |
| Dodge             | 5.0%       | Redwood           | 7.0%              |
| Douglas           | 7.6%       | Renville          | 6.5%              |
| Faribault         | 5.8%       | Rice              | 5.0%              |
| Fillmore          | 4.5%       | Rock              | 6.8%              |
| Freeborn          | 5.7%       | Roseau            | 10.0%             |
| Goodhue           | 5.8%       | Scott             | 8.0%              |
| Grant             | 5.9%       | Sherburne         | 7.3%              |
| Hennepin          | 6.4%       | Sibley            | 6.5%              |
| Houston           | 6.5%       | St. Louis         | 4.7%              |
| Hubbard           | 6.1%       | Stearns           | 8.9%              |
| Isanti            | 7.4%       | Steele            | 6.3%              |
| Itasca            | 5.2%       | Stevens           | 4.7%              |
| Jackson           | 9.2%       | Swift             | 6.6%              |
| Kanabec           | 7.4%       | Todd              | 9.0%              |
| Kandiyohi         | 8.7%       | Traverse          | 4.9%              |
| Kittson           | 5.7%       | Wabasha           | 5.1%              |
| Koochiching       | 4.0%       | Wadena            | 5.9%              |
| Lac qui Parle     | 6.0%       | Waseca            | 6.4%              |
| Lake              | 4.9%       | Washington        | 6.9%              |
| Lake of the Woods | 5.5%       | Watonwan          | 6.8%              |
| Le Sueur          | 6.9%       | Wilkin            | 8.7%              |
| Lincoln           | 5.8%       | Winona            | 4.6%              |
| Lyon              | 9.2%       | Wright            | 8.5%              |
| Mahnomen          | 6.4%       | Yellow Medicine   | 6.4%              |
| Marshall          | 9.0%       | Unknown/missing   | 2.8%              |
| ious day          |            |                   | Page 7            |

## Weekly Percent of Tests Positive by County of Residence

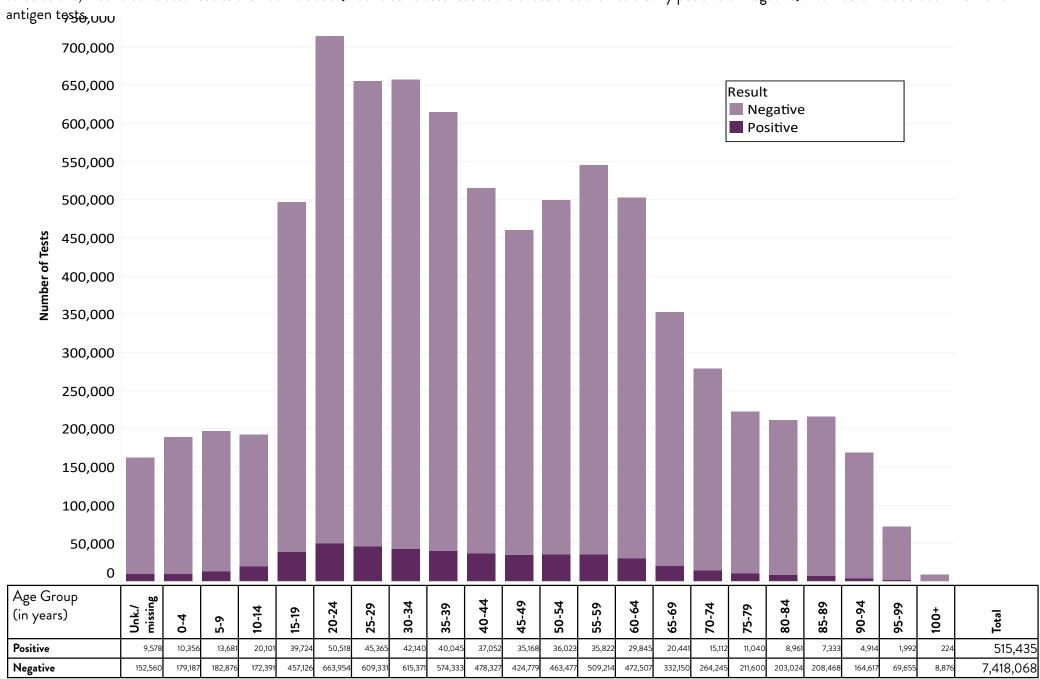
Percent of positive tests by county of residence in Minnesota by week of specimen collection. Only tests reported by laboratories reporting both positive and negative results are included in positivity calculations. Percent positive is the percent of positive tests from the total number of tests by county of residence. Numbers include both PCR and antigen tests.



Downloadable CSV file of current data for these maps is provided at: Minnesota COVID-19 Weekly Report (https://www.health.state.mn.us/diseases/coronavirus/stats/index.html)

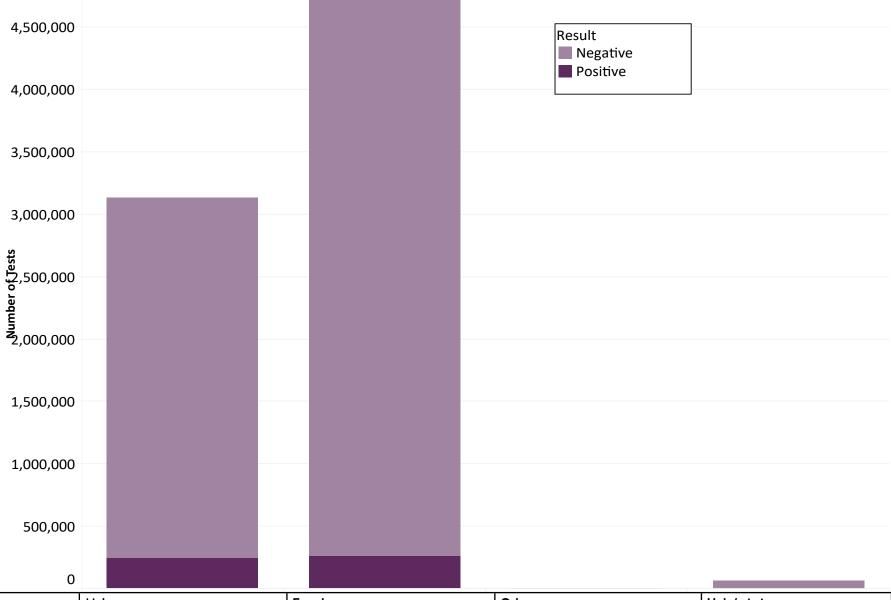
## Testing Demographics: Age

Number of positive and negative tests by age group. Only tests reported by laboratories reporting both positive and negative results are included in positivity calculations, inconclusive test results are not included (inconclusive test results are those that are not clearly positive or negative). Numbers include both PCR and



## Testing Demographics: Gender

Number of positive and negative tests by gender. Only tests reported by laboratories reporting both positive and negative results are included in positivity calculations, inconclusive test results are not included (inconclusive test results are those that are not clearly positive or negative). Numbers include both PCR and antigen tests.

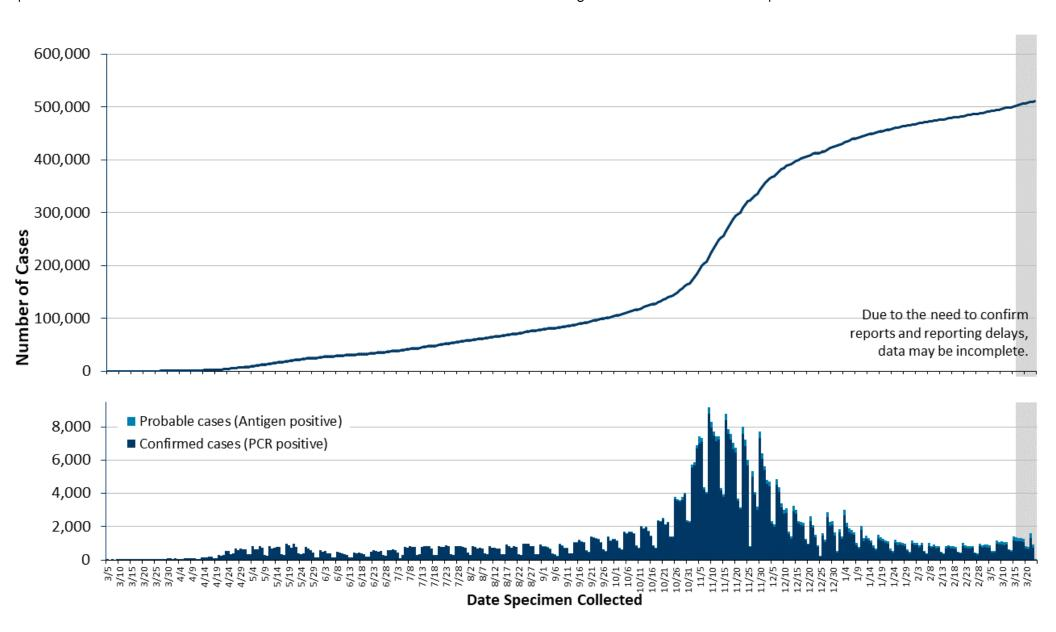


| Gender   | Male      | Female    | Other | Unk./missing | Total     |
|----------|-----------|-----------|-------|--------------|-----------|
| Positive | 250,099   | 263,271   | 11    | 2,054        | 515,435   |
| Negative | 2,880,515 | 4,475,184 | 14    | 62,355       | 7,418,068 |

### Positive COVID-19 Cases

510,398
Total Positive Cases
(cumulative)

Cases are individual people who live in Minnesota that tested positive for COVID-19. Cases are represented by the initial date of positive specimen collection. Positive PCR test results are considered confirmed cases. Positive antigen test results are considered probable cases.



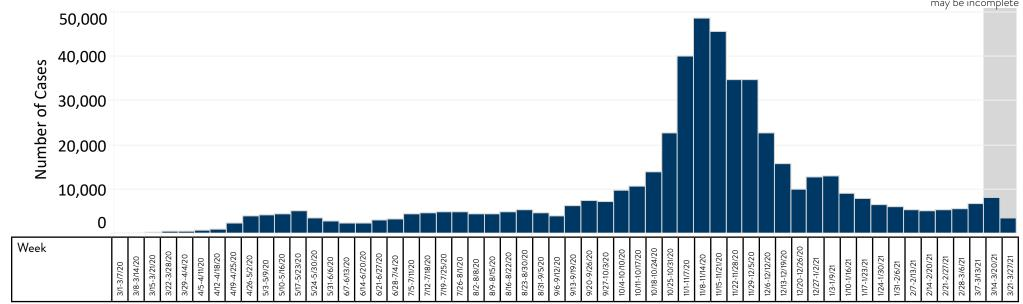
■ Tables of current data: Minnesota Situation Update for Coronavirus Disease 2019 (COVID-19) (https://www.health.state.mn.us/diseases/coronavirus/situation.html)

## New Cases by Week, 7-Day Average

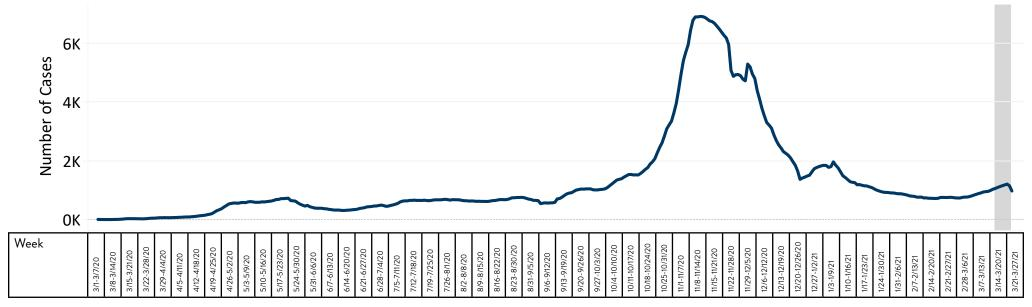
Cases by week of specimen collection date, and 7-day moving average of new cases. Numbers include confirmed and probable cases.



Due to the need to confirm reports and reporting delays, data may be incomplete

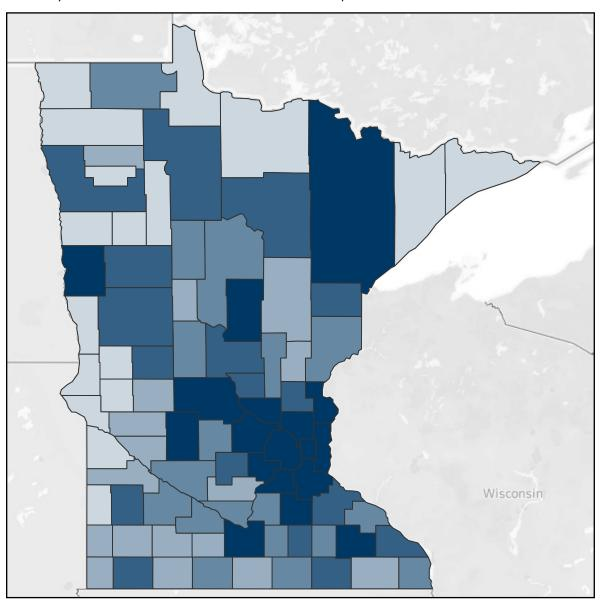


#### Seven Day Moving Average of New Cases



## Cases by County of Residence Cumulative number of positive cases by county of residence, patients no longer needing

Cumulative number of positive cases by county of residence, patients no longer needing isolation. Patients no longer needing isolation represents individuals with COVID-19 who no longer need to self-isolate. MDH does not track cases over time to determine whether they have fully recovered. Numbers include confirmed and probable cases.



- Up to date data for this chart is provided in the Minnesota Situation Update for Coronavirus Disease 2019 (COVID-19) (https://www.health.state.mn.us/diseases/coronavirus/situation.html)
- Confirmed cases by USPS zip code of residence is available as a downloadable CSV file at: Minnesota COVID-19
   Weekly Report (https://www.health.state.mn.us/diseases/coronavirus/stats/index.html)

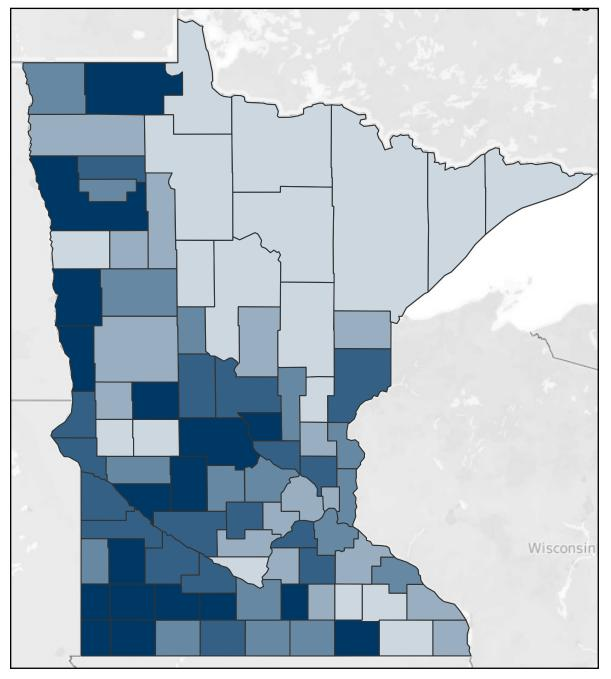
#### 510,398 Total Positive Cases (cumulative)

492,058
No Longer Needing Isolation (cumulative)

| Anoka         34,868         33,779         McLeod         3,585         3,4           Becker         3,241         3,145         Meeker         2,153         2,0           Beltrami         3,492         3,374         Mille Lacs         2,457         2,2           Benton         4,818         4,579         Morrison         3,574         3,3           Big Stone         537         527         Mower         4,319         4,1           Big Stone         6,407         6,208         Murray         970         99           Brown         2,660         2,525         Nicollet         2,780         2,6           Carlton         3,092         2,981         Nobles         3,903         3,8           Carver         8,589         8,194         Norman         492         4,4           Cass         2,283         2,230         Olmsted         12,232         11,5           Chisage         5,146         5,056         Pennington         1,469         1,4           Clay         7,206         6,963         Pine         2,932         2,8           Cola         135         128         Polk         3,49         3,4  | County            | Cases   | Cases no longer<br>needing isolation | County          | Cases  | Cases no longer needing isolation |
|--|-------------------|---------|--------------------------------------|-----------------|--------|-----------------------------------|
| Becker         3,241         3,145         Meeker         2,153         2,0           Beltrami         3,492         3,374         Mille Lacs         2,457         2,2           Benton         4,818         4,579         Morrison         3,574         3,3           Big Stone         537         527         Mower         4,319         4,1           Blue Earth         6,407         6,208         Murray         970         9           Brown         2,680         2,252         Nobles         3,903         3,8           Carlton         3,092         2,981         Nobles         3,903         3,8           Carver         8,589         8,194         Norman         492         4           Cass         2,283         2,230         Olmsted         12,232         11,5           Chiage         5,146         5,056         Pennington         1,469         1,4           Chiage         5,146         5,056         Pennington         1,469         1,4           Clay         7,206         6,963         Pine         2,932         2,2           Claerwater         732         774         Pipestone         1,042         1,0  | Aitkin            | 1,207   | 1,163                                | Martin          | 2,003  | 1,907                             |
| Beltrami         3,492         3,374         Mille Lacs         2,457         2,2           Benton         4,818         4,579         Morrison         3,574         3,3           Big Stone         537         527         Mower         4,319         4,1           Blue Earth         6,407         6,208         Murray         970         9           Brown         2,680         2,525         Nicollet         2,780         2,6           Cartron         3,092         2,981         Nobles         3,903         3,8           Carver         8,589         8,194         Norman         492         4           Cass         2,283         2,230         Olmsted         12,232         11,5           Chisago         5,146         5,056         Pennington         1,469         1,4           Clay         7,206         6,963         Pine         2,932         2,6           Cleawater         732         714         Pipestone         1,042         1,0           Color         135         128         Polk         3,497         3,4           Cottonwood         1,434         1,378         Pope         900         8   | Anoka             | 34,868  | 33,719                               | McLeod          | 3,585  | 3,442                             |
| Benton         4,818         4,579         Morrison         3,574         3,3           Big Stone         537         527         Mower         4,319         4,1           Blue Earth         6,407         6,208         Murrey         970         99           Brown         2,680         2,525         Nicollet         2,780         2,6           Carlon         3,092         2,981         Nobles         3,903         3,8           Carver         8,589         8,194         Norman         492         2           Cars         2,283         2,230         Olmsted         12,232         115           Chisago         5,146         5,056         Pennington         1,469         1,4           Clay         7,206         6,963         Pine         2,932         2,2           Clearwater         732         714         Pipestone         1,042         1,0           Cock         135         128         Polk         3,497         3,4           Cottonwood         1,434         1,378         Pope         900         8           Crow Wing         5,421         5,211         Romsey         44,649         43,0 <t< td=""><td>Becker</td><td>3,241</td><td>3,145</td><td>Meeker</td><td>2,153</td><td>2,069</td></t<>                       | Becker            | 3,241   | 3,145                                | Meeker          | 2,153  | 2,069                             |
| Big Stone         537         527         Mower         4,319         4,1           Blue Earth         6,407         6,208         Murray         970         9           Brown         2,680         2,525         Nicollet         2,780         2,6           Carlton         3,092         2,981         Nobles         3,903         3,8           Carver         8,589         8,194         Norman         492         4           Cass         2,283         2,230         Olmsted         12,232         11,5           Chisago         5,146         5,056         Pennington         1,469         1,4           Chisago         5,146         5,056         Pennington         1,469         1,4           Clay         7,206         6,963         Pine         2,932         2,4           Clay         7,206         6,963         Pine         2,932         2,4           Cook         135         128         Polk         3,497         3,4           Cottonwood         1,434         1,378         Pope         900         8           Crow Wing         5,421         5,211         Ramsey         44,649         43,0  | Beltrami          | 3,492   | 3,374                                | Mille Lacs      | 2,457  | 2,319                             |
| Blue Earth         6,407         6,208         Murray         970         9           Brown         2,680         2,525         Nicollet         2,780         2,6           Carlton         3,092         2,981         Nobles         3,903         3,8           Carver         8,589         8,194         Norman         492         4           Cass         2,283         2,230         Olnsted         12,232         11,5           Chipewa         1,417         1,357         Otter Tail         5,072         4,8           Chisago         5,146         5,056         Pennington         1,469         1,4           Clay         7,206         6,963         Pine         2,932         2,8           Clearwater         732         714         Pipestone         1,042         1,0           Cook         1335         128         Polk         3,497         3,4           Crow Wing         5,421         5,211         Ramsey         44,649         43,0           Crow Wing         5,421         5,211         Ramsey         44,649         43,0           Dodge         1,590         1,569         Redwood         1,528         1,4   | Benton            | 4,818   | 4,579                                | Morrison        | 3,574  | 3,356                             |
| Brown         2,680         2,525         Nicollet         2,780         2,6           Carlton         3,092         2,981         Nobles         3,903         3,8           Carver         8,589         8,194         Norman         492         4           Cass         2,283         2,230         Olmsted         12,232         11,5           Chippewa         1,417         1,357         Otter Tail         5,072         4,8           Chiago         5,146         5,056         Pennington         1,469         1,4           Clay         7,206         6,963         Pine         2,932         2,8           Clearwater         732         714         Pipestone         1,042         1,0           Cook         135         128         Polk         3,497         3,4           Cottonwood         1,434         1,378         Pope         900         8           Crow Wing         5,421         5,211         Ramsey         44,649         43,0           Douglas         1,590         1,569         Red Lake         371         3,0           Paribault         1,352         1,276         Rice         7,031         6,7 <td>Big Stone</td> <td>537</td> <td>527</td> <td>Mower</td> <td>4,319</td> <td>4,188</td>                           | Big Stone         | 537     | 527                                  | Mower           | 4,319  | 4,188                             |
| Carton         3,092         2,981         Nobles         3,903         3,8           Carver         8,589         8,194         Norman         492         4           Cass         2,283         2,230         Olmsted         12,232         11,5           Chippewa         1,417         1,357         Otter Tail         5,072         4,8           Chisago         5,146         5,056         Pennington         1,469         1,4           Clay         7,206         6,963         Pine         2,932         2,6           Clay         7,206         6,963         Pine         2,932         2,6           Clearwater         732         714         Pipestone         1,042         1,0           Cook         135         128         Polk         3,497         3,4           Cottonwood         1,434         1,378         Pope         900         8           Crow Wing         5,421         5,211         Ramsey         44,649         43,0           Dakota         38,523         37,091         Red Lake         371         3           Douglas         4,097         3,929         Rerville         1,590         1,5   | Blue Earth        | 6,407   | 6,208                                | Murray          | 970    | 954                               |
| Carver         8,589         8,194         Norman         492         4           Cass         2,283         2,230         Olmsted         12,232         11,5           Chippewa         1,417         1,357         Otter Tail         5,072         4,8           Chisago         5,146         5,056         Pennington         1,469         1,4           Clay         7,206         6,963         Pine         2,932         2,8           Clearwater         732         714         Pipestone         1,042         1,0           Cook         135         128         Polk         3,497         3,4           Cottonwood         1,434         1,378         Pope         900         8           Crow Wing         5,421         5,211         Ramsey         44,649         43,0           Dakota         38,523         37,091         Red Lake         371         3           Douglas         1,590         1,569         Redwood         1,528         1,4           Douglas         4,097         3,929         Revville         1,590         1,5           Faribault         1,352         1,276         Rice         7,031         6,7     <  | Brown             | 2,680   | 2,525                                | Nicollet        | 2,780  | 2,668                             |
| Cass         2,283         2,230         Olinsted         12,232         11,32           Chippewa         1,417         1,357         Otter Tail         5,072         4,8           Chisago         5,146         5,056         Pennington         1,469         1,4           Clay         7,206         6,963         Pine         2,932         2,8           Clearwater         732         714         Pipestone         1,042         1,0           Cook         135         128         Polk         3,497         3,4           Cottonwood         1,434         1,378         Pope         900         8           Grow Wing         5,421         5,211         Ramsey         44,649         43,0           Dakota         38,523         37,091         Red Lake         371         3           Dodge         1,590         1,569         Redwood         1,528         1,4           Douglas         4,097         3,929         Renville         1,590         1,5           Faribault         1,352         1,276         Rice         7,031         6,7           Fillmore         1,458         1,427         Rock         1,187         1,1  | Carlton           | 3,092   | 2,981                                | Nobles          | 3,903  | 3,842                             |
| Chippewa         1,417         1,357         Otter Tail         5,072         4,8           Chisago         5,146         5,056         Pennington         1,469         1,4           Clay         7,206         6,963         Pine         2,932         2,8           Clearwater         732         714         Pipestone         1,042         1,0           Cook         135         128         Polk         3,497         3,4           Cottonwood         1,434         1,378         Pope         900         8           Crow Wing         5,421         5,211         Ramsey         44,649         43,0           Dakota         38,523         37,091         Red Lake         371         3           Dodge         1,590         1,569         Redwood         1,528         1,4           Douglas         4,097         3,929         Renville         1,590         1,5           Faribault         1,332         1,276         Rice         7,031         6,7           Fillmore         1,458         1,427         Rock         1,187         1,1           Freeborn         3,030         2,920         Roseau         1,852         1,8   | Carver            | 8,589   | 8,194                                | Norman          | 492    | 481                               |
| Chisago         5,146         5,056         Pennington         1,469         1,4           Clay         7,206         6,963         Pine         2,932         2,8           Clearwater         732         714         Pipestone         1,042         1,0           Cook         135         128         Polk         3,497         3,4           Cotk         1,434         1,378         Pope         900         8           Crow Wing         5,421         5,211         Ramsey         44,649         43,0           Dakota         38,523         37,091         Red Lake         371         3           Dakota         1,590         1,569         Redwood         1,528         1,4           Douglas         4,097         3,929         Renville         1,590         1,5           Faribault   | Cass              | 2,283   | 2,230                                | Olmsted         | 12,232 | 11,961                            |
| Clay         7,206         6,963         Pine         2,932         2,8           Clearwater         732         714         Pipestone         1,042         1,0           Cook         135         128         Polk         3,497         3,4           Cottonwood         1,434         1,378         Pope         900         8           Crow Wing         5,421         5,211         Ramsey         44,649         43,0           Dakota         38,523         37,091         Red Lake         371         3           Dodge         1,590         1,569         Redwood         1,528         1,4           Douglas         4,097         3,929         Rerville         1,590         1,5           Faribault         1,352         1,276         Rice         7,031         6,7           Fillmore         1,458         1,427         Rock         1,1187         1,1           Freeborn         3,030         2,920         Roseau         1,852         1,8           Goodhue         4,105         3,899         Scott         14,322         13,7           Hennepin         105,974         101,873         Sibley         1,243         1,1   | Chippewa          | 1,417   | 1,357                                | Otter Tail      | 5,072  | 4,874                             |
| Clearwater         732         714         Pipestone         1,042         1,044         2,044         4,049         3,430         1,042         1,042         1,043         1,042         1,043         1,042         1,043         1,042         1,043         1,042         1,043         1,043         1,044         1,044         1,044         1,044         1,044         1,044         1,044         1,044         1,044         1,044         1,044         1,147         1,147         1,147         1,147         1,147         1,147         1,147         1,147         1,147         1,147         1,147         1,147         1,147         1,147         1,147         1,147         1,147         1,147 | Chisago           | 5,146   | 5,056                                | Pennington      | 1,469  | 1,425                             |
| Cook         135         128         Polk         3,497         3,4           Cottonwood         1,434         1,378         Pope         900         8           Crow Wing         5,421         5,211         Ramsey         44,649         43,0           Dakota         38,523         37,091         Red Lake         371         3           Dodge         1,590         1,569         Redwood         1,528         1,4           Douglas         4,097         3,929         Renville         1,590         1,5           Faribault         1,352         1,276         Rice         7,031         6,7           Fillmore         1,458         1,427         Rock         1,187         1,1           Freeborn         3,030         2,920         Roseau         1,852         1,6           Goodhue         4,105         3,899         Scott         14,322         13,7           Grant         510         487         Sherburne         9,323         8,9           Hennepin         105,974         101,873         Sibley         1,243         1,1           Houston         1,598         1,579         St. Louis         15,500         14,9   | Clay              | 7,206   | 6,963                                | Pine            | 2,932  | 2,851                             |
| Cottonwood         1,434         1,378         Pope         900         8           Crow Wing         5,421         5,211         Ramsey         44,649         43,0           Dakota         38,523         37,091         Red Lake         371         3           Dodge         1,590         1,569         Redwood         1,528         1,4           Douglas         4,097         3,929         Renville         1,590         1,5           Faribault         1,352         1,276         Rice         7,031         6,7           Fillmore         1,458         1,427         Rock         1,187         1,1           Freeborn         3,030         2,920         Roseau         1,852         1,8           Goodhue         4,105         3,899         Scott         14,322         13,7           Grant         510         487         Sherburne         9,323         8,9           Hennepin         105,974         101,873         Sibley         1,243         1,1           Houston         1,598         1,579         St. Louis         15,500         14,9           Hubbard         1,625         1,580         Stearns         19,18 <td< td=""><td>Clearwater</td><td>732</td><td>714</td><td>Pipestone</td><td>1,042</td><td>1,001</td></td<>    | Clearwater        | 732     | 714                                  | Pipestone       | 1,042  | 1,001                             |
| Crow Wing         5,421         5,211         Ramsey         44,649         43,0           Dakota         38,523         37,091         Red Lake         371         3           Dodge         1,590         1,569         Redwood         1,528         1,4           Douglas         4,097         3,929         Renville         1,590         1,5           Faribault         1,352         1,276         Rice         7,031         6,7           Fillmore         1,458         1,427         Rock         1,187         1,1           Freeborn         3,030         2,920         Roseau         1,852         1,6           Goodhue         4,105         3,899         Scott         14,322         13,7           Grant         510         487         Sherburne         9,323         8,9           Hennepin         105,974         101,873         Sibley         1,243         1,1           Houston         1,598         1,579         St. Louis         15,500         14,9           Hubbard         1,625         1,580         Stearns         19,518         18,8           Isanti         3,247         3,095         Steele         3,277   | Cook              | 135     | 128                                  | Polk            | 3,497  | 3,406                             |
| Dakota         38,523         37,091         Red Lake         371         3           Dodge         1,590         1,569         Redwood         1,528         1,4           Douglas         4,097         3,929         Renville         1,590         1,5           Faribault         1,352         1,276         Rice         7,031         6,7           Fillmore         1,458         1,427         Rock         1,187         1,1           Freeborn         3,030         2,920         Roseau         1,852         1,8           Goodhue         4,105         3,899         Scott         14,322         13,7           Grant         510         487         Sherburne         9,323         8,9           Hennepin         105,974         101,873         Sibley         1,243         1,1           Houston         1,598         1,579         St. Louis         15,500         14,9           Hubbard         1,625         1,580         Stearns         19,518         18,8           Isanti         3,247         3,095         Steele         3,277         3,           Itasca         3,342         3,181         Stevens         771         7<   | Cottonwood        | 1,434   | 1,378                                | Pope            | 900    | 840                               |
| Dodge         1,590         1,569         Redwood         1,528         1,4           Douglas         4,097         3,929         Renville         1,590         1,5           Faribault         1,352         1,276         Rice         7,031         6,7           Fillmore         1,458         1,427         Rock         1,187         1,1           Freeborn         3,030         2,920         Roseau         1,852         1,8           Goodhue         4,105         3,899         Scott         14,322         13,7           Grant         510         487         Sherburne         9,323         8,9           Hennepin         105,974         101,873         Sibley         1,243         1,1           Houston         1,598         1,579         St. Louis         15,500         14,9           Hubbard         1,625         1,580         Stearns         19,518         18,8           Isanti         3,247         3,095         Steele         3,277         3,           Itasca         3,342         3,181         Stevens         771         7           Jackson         984         944         Swift         919         8  | Crow Wing         | 5,421   | 5,211                                | Ramsey          | 44,649 | 43,070                            |
| Douglas         4,097         3,929         Renville         1,590         1,5           Faribault         1,352         1,276         Rice         7,031         6,7           Fillmore         1,458         1,427         Rock         1,187         1,1           Freeborn         3,030         2,920         Roseau         1,852         1,8           Goodhue         4,105         3,899         Scott         14,322         13,7           Grant         510         487         Sherburne         9,323         8,9           Hennepin         105,974         101,873         Sibley         1,243         1,1           Houston         1,598         1,579         St. Louis         15,500         14,9           Hubbard         1,625         1,580         Stearns         19,518         18,8           Isanti         3,247         3,095         Steele         3,277         3,           Itasca         3,342         3,181         Stevens         771         7           Jackson         984         944         Swift         919         8           Kanabec         1,170         1,102         Todd         2,570         2,4   | Dakota            | 38,523  | 37,091                               | Red Lake        | 371    | 364                               |
| Faribault         1,352         1,276         Rice         7,031         6,7           Fillmore         1,458         1,427         Rock         1,187         1,1           Freeborn         3,030         2,920         Roseau         1,852         1,8           Goodhue         4,105         3,899         Scott         14,322         13,7           Grant         510         487         Sherburne         9,323         8,9           Hennepin         105,974         101,873         Sibley         1,243         1,1           Houston         1,598         1,579         St. Louis         15,500         14,9           Hubbard         1,625         1,580         Stearns         19,518         18,8           Isanti         3,247         3,095         Steele         3,277         3,           Itasca         3,342         3,181         Stevens         771         7           Jackson         984         944         Swift         919         8           Kanabec         1,170         1,102         Todd         2,570         2,4           Kandiyohi         5,990         5,822         Traverse         341         3 </td <td>Dodge</td> <td>1,590</td> <td>1,569</td> <td>Redwood</td> <td>1,528</td> <td>1,462</td>                  | Dodge             | 1,590   | 1,569                                | Redwood         | 1,528  | 1,462                             |
| Fillmore         1,458         1,427         Rock         1,187         1,1           Freeborn         3,030         2,920         Roseau         1,852         1,8           Goodhue         4,105         3,899         Scott         14,322         13,7           Grant         510         487         Sherburne         9,323         8,9           Hennepin         105,974         101,873         Sibley         1,243         1,1           Houston         1,598         1,579         St. Louis         15,500         14,9           Hubbard         1,625         1,580         Stearns         19,518         18,8           Isanti         3,247         3,095         Steele         3,277         3,           Itasca         3,342         3,181         Stevens         771         7           Jackson         984         944         Swift         919         8           Kanabec         1,170         1,102         Todd         2,570         2,4           Kandiyohi         5,990         5,822         Traverse         341         3           Kittson         422         394         Wabasha         1,932         1,90 <td>Douglas</td> <td>4,097</td> <td>3,929</td> <td>Renville</td> <td>1,590</td> <td>1,510</td>                      | Douglas           | 4,097   | 3,929                                | Renville        | 1,590  | 1,510                             |
| Freeborn         3,030         2,920         Roseau         1,852         1,8           Goodhue         4,105         3,899         Scott         14,322         13,7           Grant         510         487         Sherburne         9,323         8,9           Hennepin         105,974         101,873         Sibley         1,243         1,1           Houston         1,598         1,579         St. Louis         15,500         14,9           Hubbard         1,625         1,580         Stearns         19,518         18,8           Isanti         3,247         3,095         Steele         3,277         3,           Itasca         3,342         3,181         Stevens         771         7           Jackson         984         944         Swift         919         8           Kanabec         1,170         1,102         Todd         2,570         2,4           Kandiyohi         5,990         5,822         Traverse         341         3           Kittson         422         394         Wabasha         1,932         1,90           Koochiching         656         614         Wadena         1,358         1,3 <td>Faribault</td> <td>1,352</td> <td>1,276</td> <td>Rice</td> <td>7,031</td> <td>6,796</td>                       | Faribault         | 1,352   | 1,276                                | Rice            | 7,031  | 6,796                             |
| Goodhue         4,105         3,899         Scott         14,322         13,74           Grant         510         487         Sherburne         9,323         8,9           Hennepin         105,974         101,873         Sibley         1,243         1,1           Houston         1,598         1,579         St. Louis         15,500         14,9           Hubbard         1,625         1,580         Stearns         19,518         18,8           Isanti         3,247         3,095         Steele         3,277         3,           Itasca         3,342         3,181         Stevens         771         7           Jackson         984         944         Swift         919         8           Kanabec         1,170         1,102         Todd         2,570         2,4           Kandiyohi         5,990         5,822         Traverse         341         3           Kittson         422         394         Wabasha         1,932         1,9           Koochiching         656         614         Wadena         1,358         1,3           Lac qui Parle         710         683         Waseca         2,174         2; <td>Fillmore</td> <td>1,458</td> <td>1,427</td> <td>Rock</td> <td>1,187</td> <td>1,159</td>                        | Fillmore          | 1,458   | 1,427                                | Rock            | 1,187  | 1,159                             |
| Grant         510         487         Sherburne         9,323         8,9           Hennepin         105,974         101,873         Sibley         1,243         1,1           Houston         1,598         1,579         St. Louis         15,500         14,9           Hubbard         1,625         1,580         Stearns         19,518         18,8           Isanti         3,247         3,095         Steele         3,277         3,           Itasca         3,342         3,181         Stevens         771         7           Jackson         984         944         Swift         919         8           Kanabec         1,170         1,102         Todd         2,570         2,4           Kandiyohi         5,990         5,822         Traverse         341         3           Kittson         422         394         Wabasha         1,932         1,99           Koochiching         656         614         Wadena         1,358         1,3           Lac qui Parle         710         683         Waseca         2,174         2;           Lake         760         730         Washington         22,997         22,2  | Freeborn          | 3,030   | 2,920                                | Roseau          | 1,852  | 1,816                             |
| Hennepin         105,974         101,873         Sibley         1,243         1,1           Houston         1,598         1,579         St. Louis         15,500         14,9           Hubbard         1,625         1,580         Stearns         19,518         18,8           Isanti         3,247         3,095         Steele         3,277         3,           Itasca         3,342         3,181         Stevens         771         7           Jackson         984         944         Swift         919         8           Kanabec         1,170         1,102         Todd         2,570         2,4           Kandiyohi         5,990         5,822         Traverse         341         3           Kittson         422         394         Wabasha         1,932         1,91           Koochiching         656         614         Wadena         1,358         1,3           Lac qui Parle         710         683         Waseca         2,174         2;           Lake         760         730         Washington         22,997         22,2  | Goodhue           | 4,105   | 3,899                                | Scott           | 14,322 | 13,740                            |
| Houston         1,598         1,579         St. Louis         15,500         14,9           Hubbard         1,625         1,580         Stearns         19,518         18,8           Isanti         3,247         3,095         Steele         3,277         3,           Itasca         3,342         3,181         Stevens         771         7           Jackson         984         944         Swift         919         8           Kanabec         1,170         1,102         Todd         2,570         2,4           Kandiyohi         5,990         5,822         Traverse         341         3           Kittson         422         394         Wabasha         1,932         1,90           Koochiching         656         614         Wadena         1,358         1,3           Lac qui Parle         710         683         Waseca         2,174         2;           Lake         760         730         Washington         22,997         22,2  | Grant             | 510     | 487                                  | Sherburne       | 9,323  | 8,947                             |
| Hubbard         1,625         1,580         Stearns         19,518         18,8           Isanti         3,247         3,095         Steele         3,277         3,           Itasca         3,342         3,181         Stevens         771         7           Jackson         984         944         Swift         919         8           Kanabec         1,170         1,102         Todd         2,570         2,4           Kandiyohi         5,990         5,822         Traverse         341         3           Kittson         422         394         Wabasha         1,932         1,94           Koochiching         656         614         Wadena         1,358         1,3           Lac qui Parle         710         683         Waseca         2,174         2,           Lake         760         730         Washington         22,997         22,2  | Hennepin          | 105,974 | 101,873                              | Sibley          | 1,243  | 1,197                             |
| Isanti         3,247         3,095         Steele         3,277         3,           Itasca         3,342         3,181         Stevens         771         7           Jackson         984         944         Swift         919         8           Kanabec         1,170         1,102         Todd         2,570         2,4           Kandiyohi         5,990         5,822         Traverse         341         3           Kittson         422         394         Wabasha         1,932         1,9           Koochiching         656         614         Wadena         1,358         1,3           Lac qui Parle         710         683         Waseca         2,174         2,7           Lake         760         730         Washington         22,997         22,2  | Houston           | 1,598   | 1,579                                | St. Louis       | 15,500 | 14,934                            |
| Itasca         3,342         3,181         Stevens         771         7           Jackson         984         944         Swift         919         8           Kanabec         1,170         1,102         Todd         2,570         2,4           Kandiyohi         5,990         5,822         Traverse         341         3           Kittson         422         394         Wabasha         1,932         1,9           Koochiching         656         614         Wadena         1,358         1,3           Lac qui Parle         710         683         Waseca         2,174         2;           Lake         760         730         Washington         22,997         22,2  | Hubbard           | 1,625   | 1,580                                | Stearns         | 19,518 | 18,898                            |
| Jackson         984         944         Swift         919         8           Kanabec         1,170         1,102         Todd         2,570         2,4           Kandiyohi         5,990         5,822         Traverse         341         3           Kittson         422         394         Wabasha         1,932         1,91           Koochiching         656         614         Wadena         1,358         1,3           Lac qui Parle         710         683         Waseca         2,174         2;           Lake         760         730         Washington         22,997         22,2  | Isanti            | 3,247   | 3,095                                | Steele          | 3,277  | 3,131                             |
| Kanabec         1,170         1,102         Todd         2,570         2,4           Kandiyohi         5,990         5,822         Traverse         341         3           Kittson         422         394         Wabasha         1,932         1,91           Koochiching         656         614         Wadena         1,358         1,3           Lac qui Parle         710         683         Waseca         2,174         2;           Lake         760         730         Washington         22,997         22,2  | Itasca            | 3,342   | 3,181                                | Stevens         | 771    | 748                               |
| Kandiyohi         5,990         5,822         Traverse         341         3           Kittson         422         394         Wabasha         1,932         1,91           Koochiching         656         614         Wadena         1,358         1,3           Lac qui Parle         710         683         Waseca         2,174         2,           Lake         760         730         Washington         22,997         22,2   | Jackson           | 984     | 944                                  | Swift           | 919    | 879                               |
| Kittson         422         394         Wabasha         1,932         1,91           Koochiching         656         614         Wadena         1,358         1,3           Lac qui Parle         710         683         Waseca         2,174         2,           Lake         760         730         Washington         22,997         22,2  | Kanabec           | 1,170   | 1,102                                | Todd            | 2,570  | 2,499                             |
| Koochiching         656         614         Wadena         1,358         1,3           Lac qui Parle         710         683         Waseca         2,174         2;           Lake         760         730         Washington         22,997         22,2   | Kandiyohi         | 5,990   | 5,822                                | Traverse        | 341    | 314                               |
| Lac qui Parle         710         683         Waseca         2,174         2;           Lake         760         730         Washington         22,997         22,2  | Kittson           | 422     | 394                                  | Wabasha         | 1,932  | 1,900                             |
| Lake 760 730 Washington 22,997 22,2  | Koochiching       | 656     | 614                                  | Wadena          | 1,358  | 1,316                             |
|  | Lac qui Parle     | 710     | 683                                  | Waseca          | 2,174  | 2,118                             |
| Lake of the Woods 245 238 Watonwan 1,208 1,1   | Lake              | 760     | 730                                  | Washington      | 22,997 | 22,250                            |
|  | Lake of the Woods | 245     | 238                                  | Watonwan        | 1,208  | 1,182                             |
| Le Sueur 2,493 2,412 Wilkin 718 6  | Le Sueur          | 2,493   | 2,412                                | Wilkin          | 718    | 683                               |
| Lincoln 525 513 Winona 4,276 4,1   | Lincoln           | 525     | 513                                  | Winona          | 4,276  | 4,197                             |
| Lyon 3,252 3,137 Wright 13,225 12,7  | Lyon              | 3,252   | 3,137                                | Wright          | 13,225 | 12,749                            |
| Mahnomen         455         441         Yellow Medicine         1,019         9   | Mahnomen          | 455     | 441                                  | Yellow Medicine | 1,019  | 973                               |
| Marshall         818         786         Unknown/missing         483         4   | Marshall          | 818     | 786                                  | Unknown/missing | 483    | 468                               |

## Cumulative Case Rate by County of Residence

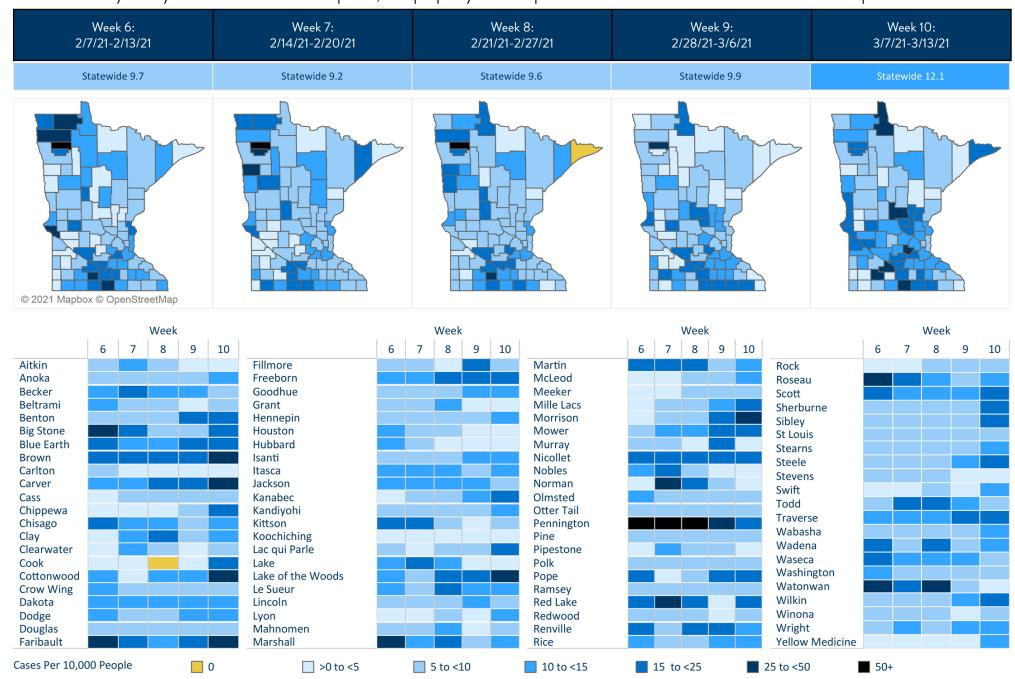
Cumulative number of cases by county of residence per 10,000 people. Numbers include confirmed and probable cases.



|                   |                 | cases           | per 10,000 people |
|-------------------|-----------------|-----------------|-------------------|
| County            | Cumulative Rate | County          | Cumulative Rate   |
| Aitkin            | 762             | Martin          | 1,003             |
| Anoka             | 1,004           | McLeod          | 1,001             |
| Becker            | 960             | Meeker          | 933               |
| Beltrami          | 757             | Mille Lacs      | 955               |
| Benton            | 1,211           | Morrison        | 1,085             |
| Big Stone         | 1,071           | Mower           | 1,091             |
| Blue Earth        | 966             | Murray          | 1,161             |
| Brown             | 1,063           | Nicollet        | 823               |
| Carlton           | 870             | Nobles          | 1,787             |
| Carver            | 855             | Norman          | 750               |
| Cass              | 787             | Olmsted         | 799               |
| Chippewa          | 1,180           | Otter Tail      | 875               |
| Chisago           | 940             | Pennington      | 1,036             |
| Clay              | 1,147           | Pine            | 1,007             |
| Clearwater        | 831             | Pipestone       | 1,134             |
| Cook              | 254             | Polk            | 1,107             |
| Cottonwood        | 1,261           | Pope            | 820               |
| Crow Wing         | 849             | Ramsey          | 825               |
| Dakota            | 921             | Red Lake        | 926               |
| Dodge             | 773             | Redwood         | 997               |
| Douglas           | 1,101           | Renville        | 1,080             |
| Faribault         | 973             | Rice            | 1,069             |
| Fillmore          | 698             | Rock            | 1,261             |
| Freeborn          | 993             | Roseau          | 1,198             |
| Goodhue           | 888             | Scott           | 999               |
| Grant             | 859             | Sherburne       | 1,000             |
| Hennepin          | 858             | Sibley          | 834               |
| Houston           | 856             | St. Louis       | 775               |
| Hubbard           | 779             | Stearns         | 1,245             |
| Isanti            | 833             | Steele          | 893               |
| Itasca            | 739             | Stevens         | 788               |
| Jackson           | 979             | Swift           | 977               |
| Kanabec           | 731             | Todd            | 1,052             |
| Kandiyohi         | 1,404           | Traverse        | 1,022             |
| Kittson           | 973             | Wabasha         | 899               |
| Koochiching       | 519             | Wadena          | 995               |
| Lac qui Parle     | 1,048           | Waseca          | 1,156             |
| Lake              | 719             | Washington      | 908               |
| Lake of the Woods | 643             | Watonwan        | 1,101             |
| Le Sueur          | 891             | Wilkin          | 1,132             |
| Lincoln           | 920             | Winona          | 841               |
| Lyon              | 1,259           | Wright          | 996               |
| Mahnomen          | 826             | Yellow Medicine | 1,033             |
| Marshall          | 871             |                 |                   |
| <u> </u>          | 1.              |                 | D 1/              |

## Weekly Case Rate by County of Residence

Number of cases by county of residence in Minnesota per 10,000 people by week of specimen collection. Numbers include confirmed and probable cases.



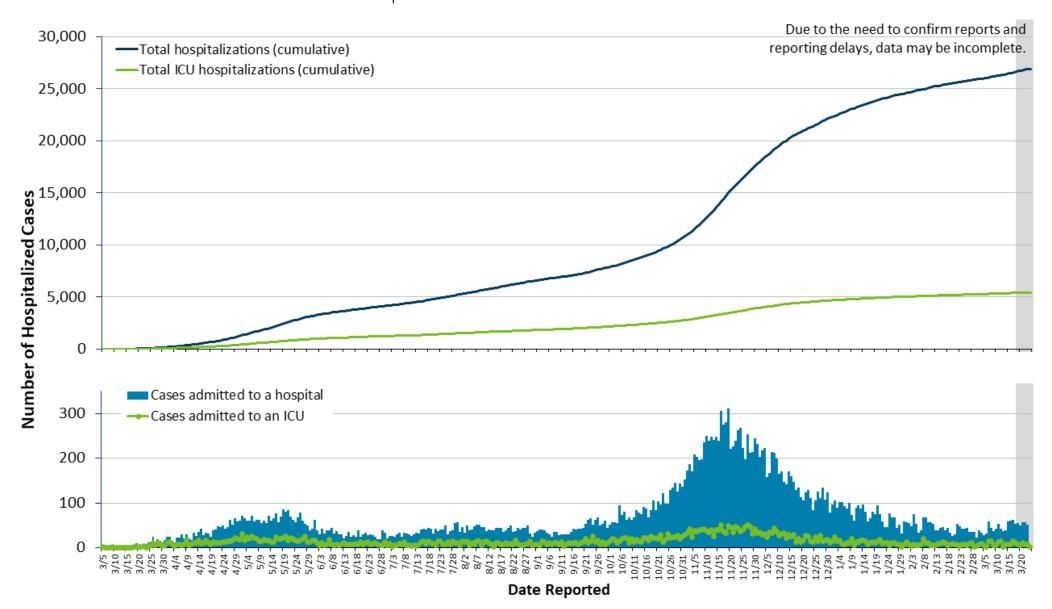
Downloadable CSV file of current data for these maps is provided at: Minnesota COVID-19 Weekly Report (https://www.health.state.mn.us/diseases/coronavirus/stats/index.html)

## Hospitalizations, ICU Hospitalizations

26,936
Total Hospitalizations
(cumulative)

5,536
Total ICU Hospitalizations
(cumulative)

Hospitalization data show how many people required admission to a hospital and ICU. Admissions include all Minnesota cases regardless of location of hospitalization. Cases in residents of other states hospitalized in Minnesota are not included. Numbers include confirmed and probable cases.

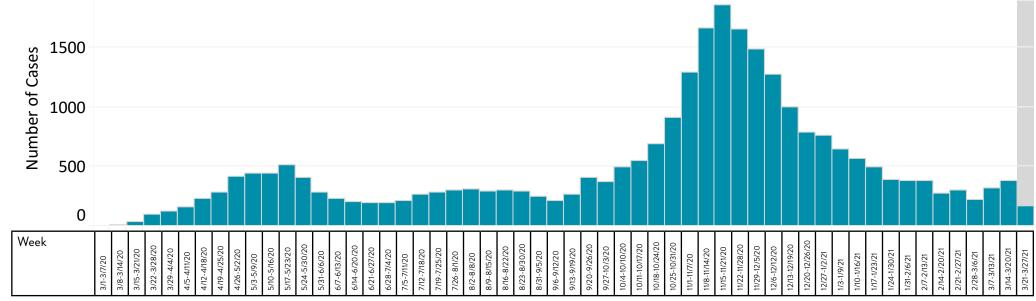


<sup>■</sup> Tables of current data: Minnesota Situation Update for Coronavirus Disease 2019 (COVID-19) (https://www.health.state.mn.us/diseases/coronavirus/situation.html)

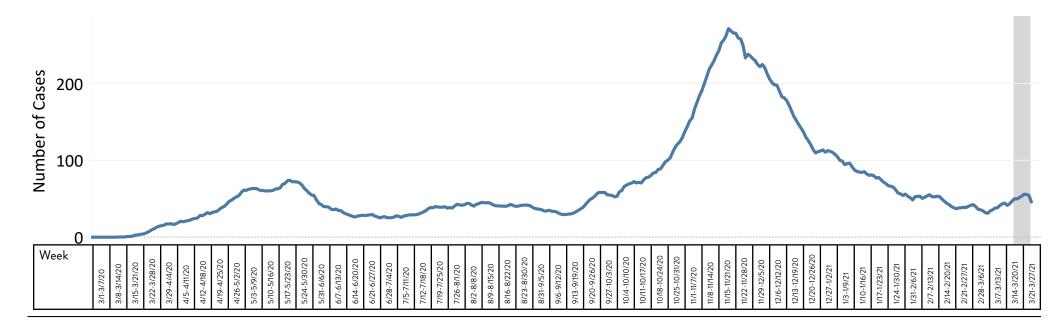
## Hospitalizations by Week, 7-Day Average

Cases by week of initial hospitalization, and 7-day moving average of new hospitalizations. Numbers include confirmed and probable cases.





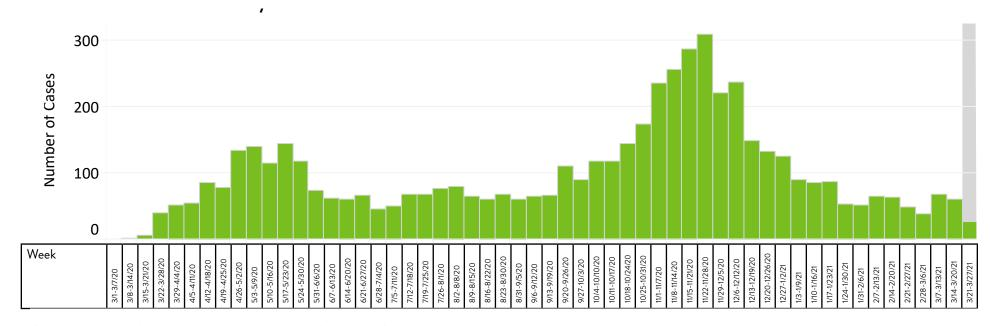
#### Seven Day Moving Average of New Hospitalizations



## ICU Hospitalizations by Week, 7-Day Average

Cases by week of ICU hospital admission, and 7-day moving average of new ICU hospitalizations. Numbers include confirmed and probable cases.

#### New ICU Hospitalizations by Week of First ICU Hospital Admission



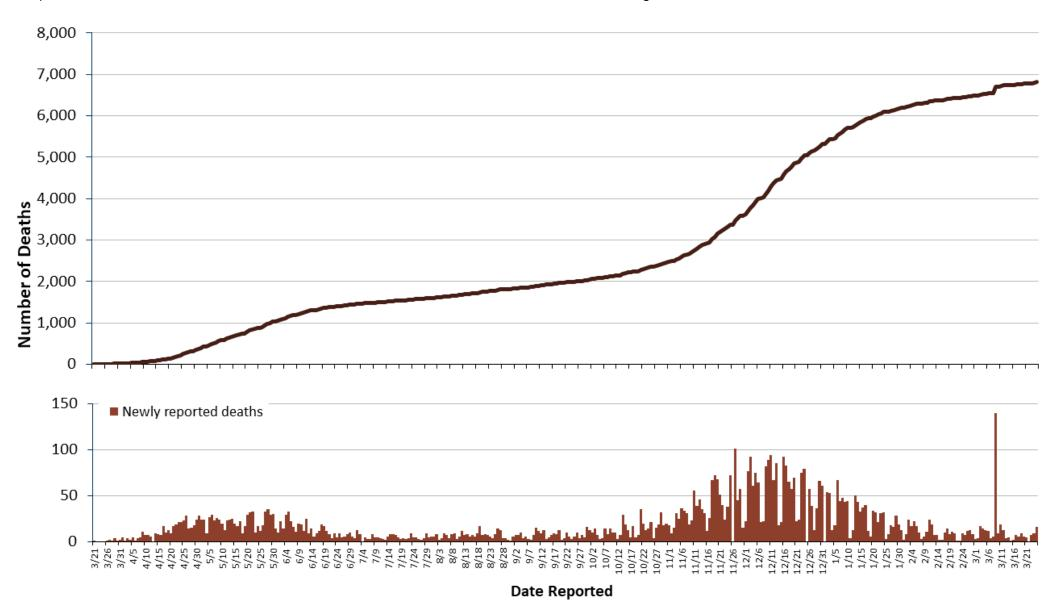
#### Seven Day, Moving Average of New ICU Hospitalizations



#### **COVID-19 Deaths**



Total deaths (also known as total deaths with laboratory testing) are deaths due to COVID-19 with a positive PCR test (confirmed case) or antigen test (probable case) for SARS-CoV-2, and either COVID-19 is listed on the death certificate or clinical history/autopsy findings that provide evidence that the death is related to COVID-19 without an alternative cause (i.e. drowning, homicide, trauma, etc.).

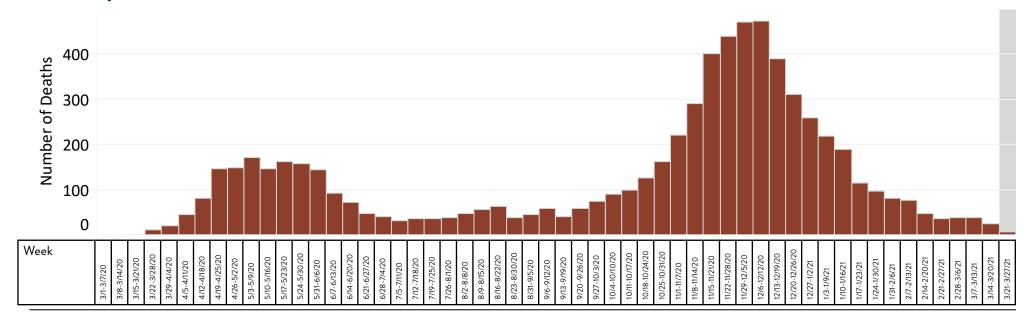


■ Tables of current data and more information about total deaths (also known as total deaths with laboratory testing) and non-laboratory-confirmed deaths: Minnesota Situation Update for Coronavirus Disease 2019 (COVID-19) (https://www.health.state.mn.us/diseases/coronavirus/situation.html)

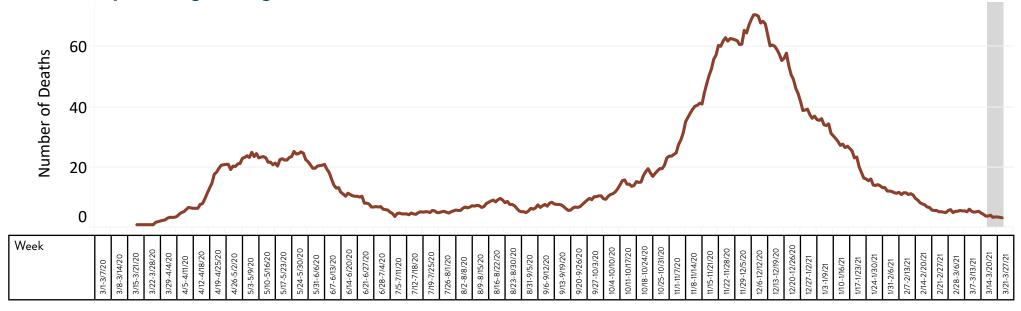
## Deaths by Week, 7-Day Average

Cases by week of death, and 7-day moving average of deaths. Numbers include confirmed and probable cases.

#### Deaths by Week of Death

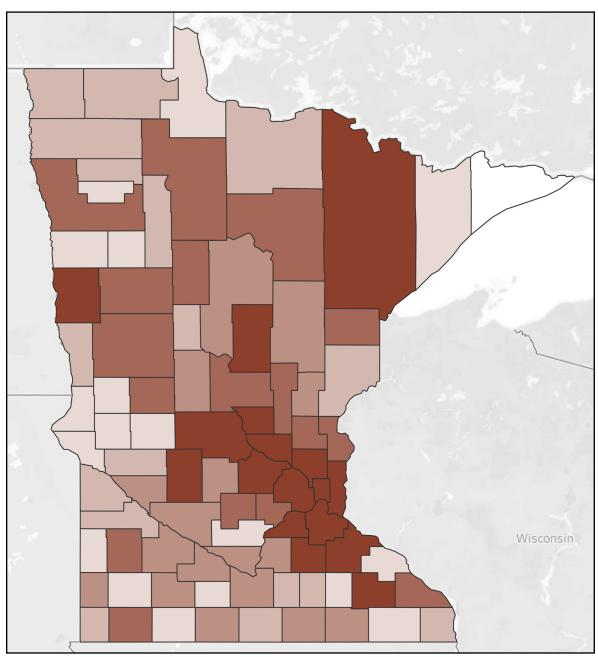






## Deaths by County of Residence

Cumulative number of deaths by county of residence. Numbers include confirmed and probable cases.



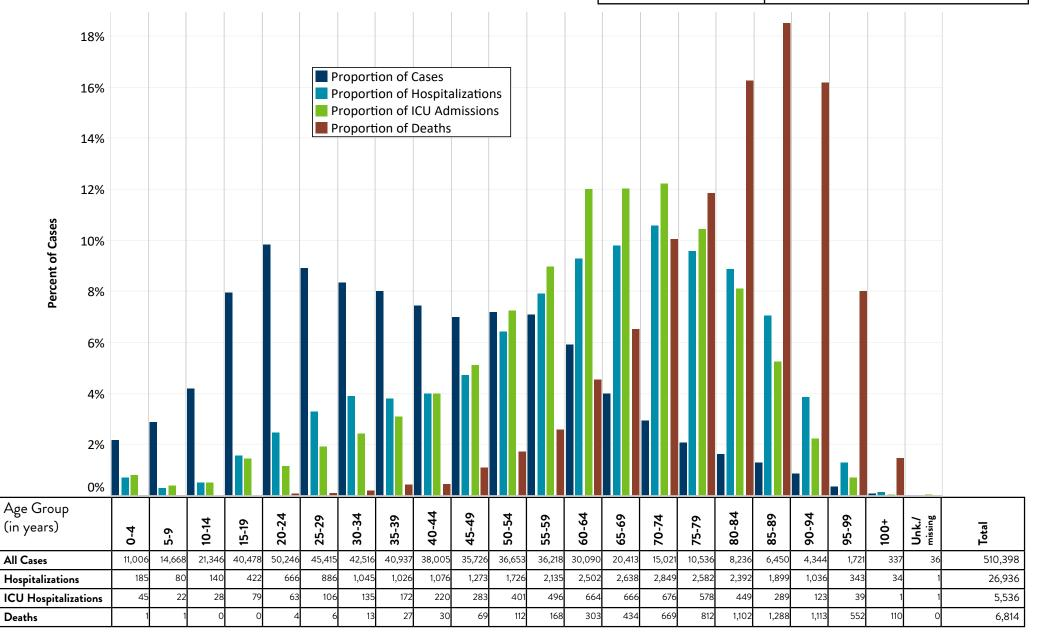
■ Up to date data for this chart is provided in the Minnesota Situation Update for Coronavirus Disease 2019 (COVID-19) (https://www.health.state.mn.us/diseases/coronavirus/situation.html)

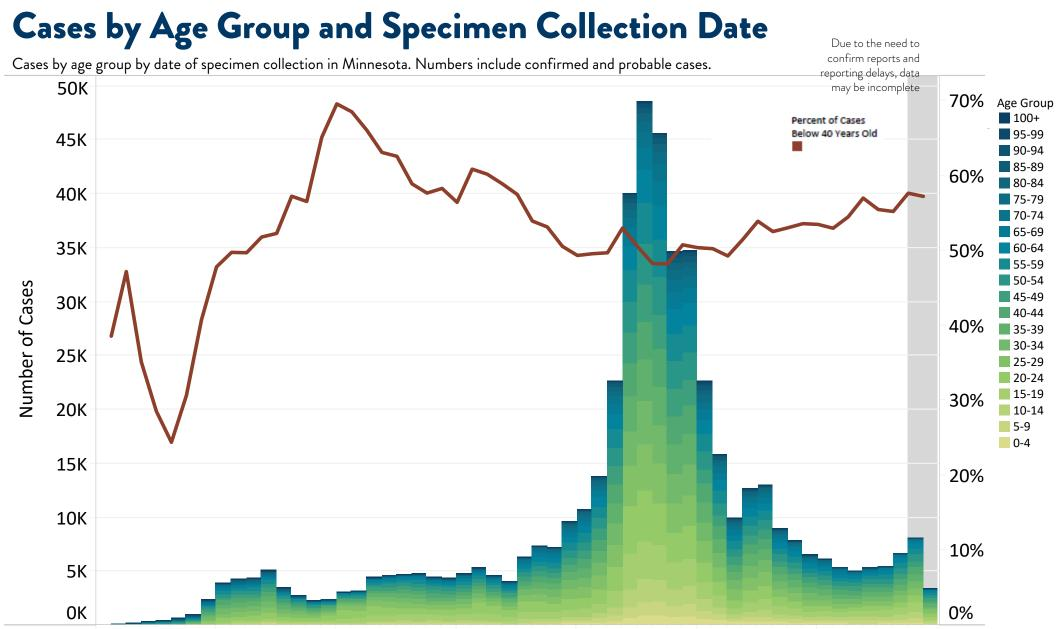
| County         Deaths         County         Deaths           Aitkin         36         Martin         29           Anoka         405         McLeed         54           Becker         47         Meecker         36           Betrami         54         Mille Lacs         47           Benton         95         Morrison         54           Binon         40         Mover         31           Binon         38         Murray         8           Brown         39         Nicollet         42           Carlton         51         Nobles         47           Carrer         41         Norman         9           Carrer         41         Norman         93           Chispewa         35         Otter fail         71           Chisgo         48         Penne         20           Clay         89         Pine         20           Clay         89         Pine         20           Clay         89         Pine         20           Clay         88         Pine         20           Clawater         14         Pipestone         24  |                                       |        | Total D         | Deaths (cumulative) |
|---|---------------------------------------|--------|-----------------|---------------------|
| Anoka         405         McLeod         54           Becker         47         Meeker         36           Beltrami         54         Mille Lacs         47           Benton         95         Morrison         54           Big Stone         4         Mover         31           Blue Earth         38         Murray         8           Brown         39         Nicollet         42           Carlon         51         Nobles         47           Carlon         40         Norman         93           Carver         41         Norman         93           Chispewa         35         Citer Tail         71           Chisago         48         Pennington         18           Clay         89         Pine         20           Coth         9         Pine         6           Cotwal         9         Pine         6   | County                                | Deaths | County          | Deaths              |
| Beker         47         Meeker         36           Betrami         54         Mille Lacs         47           Benton         95         Morrison         54           Beg Stone         4         Mower         31           Blue Earth         38         Murray         8           Brown         39         Nicollet         42           Carton         51         Nobles         47           Carver         41         Noman         93           Carver         41         Noman         93           Chippewa         35         Otter Tail         71           Chisago         48         Pennington         18           Clay         89         Pine         20           Cok         0         Polk         65           Cottonwood         20         Pope         6           Crow Wing         88         Ransey         83   | Aitkin                                | 36     | Martin          | 29                  |
| Bettrami         S4         Mille Lacs         47           Benton         95         Morrison         54           Big Stone         4         Mower         31           Blue Earth         38         Murray         8           Brown         39         Nicollet         42           Carton         51         Nobles         47           Carror         41         Norman         9           Cass         26         Olmsted         93           Chippewa         35         Otter Tail         71           Chisago         48         Pennington         18           Clay         89         Pine         20           Clay         89         Pine         20           Clay         89         Pine         24           Cook         0         Polk         65           Cotok         0         Polk         65           Cottonwood         20         Pope         6           Crow Wing         85         Ransey         83           Dakota         408         Red Lake         5           Dodge         4         Redwood         34      <  | Anoka                                 | 405    | McLeod          | 54                  |
| Benton         95         Morrison         54           Big Stone         4         Mower         31           Blue Earth         38         Murray         8           Brown         39         Nicollet         42           Carlton         51         Nobles         47           Carrer         41         Norman         9           Cass         26         Olmsted         93           Chippewa         35         Otter Tail         71           Chisago         48         Pennington         18           Clay         89         Pine         20           Clarwater         14         Pipestone         20           Clearwater         14         Pipestone         24           Cook         0         Polk         65           Cotok         0         Pole         6           Crow Wing         85         Ransey         835           Dakota         408         Red Lake         5           Dodge         4         Redwood         34           Babata         70         Renville         43           Faribault         18         Rice         19 <td>Becker</td> <td>47</td> <td>Meeker</td> <td>36</td>           | Becker                                | 47     | Meeker          | 36                  |
| Big Stone         4         Mower         31           Blue Earth         38         Murray         8           Brown         39         Nicollet         42           Cariton         51         Nobles         47           Carver         41         Norman         9           Cass         26         Olmsted         93           Chippewa         35         Otter Tail         71           Chiago         48         Penington         18           Clay         89         Pine         20           Clearwater         14         Pipestone         24           Cook         0         Polk         65           Cottonwood         20         Pope         6           Cottonwood         20         Pope         6           Crow Wing         85         Ransey         835           Dodge         4         Redwood         34           Dodge         4         Redwood         34           Faribault         18         Rice         9           Frillnore         9         Rock         17           Freeborn         26         Roseau         18  | Beltrami                              | 54     | Mille Lacs      | 47                  |
| Blue Earth         38         Murray         8           Brown         39         Nicollet         42           Carlton         51         Nobles         47           Carver         41         Norman         9           Cass         26         Olmsted         93           Chippewa         35         Otter Tail         71           Chisago         48         Pennington         18           Clay         89         Pine         20           Clearwater         14         Pipestone         24           Cook         0         Polk         65           Cottonwood         20         Pope         6           Cottonwood         20         Pope         6           Crow Wing         85         Ramsey         835           Dakota         408         Red Lake         5           Douglas         70         Rewille         43           Faribault         18         Rice         98           Fillmore         9         Rock         17           Freeborn         26         Roseau         18           Goodhue         69         Scott         110 </td <td>Benton</td> <td>95</td> <td>Morrison</td> <td>54</td>   | Benton                                | 95     | Morrison        | 54                  |
| Blue Earth         38         Murray         8           Brown         39         Nicollet         42           Carlton         51         Nobles         47           Carver         41         Norman         9           Cass         26         Olmsted         93           Chippewa         35         Otter Tail         71           Chisago         48         Pennington         18           Clay         89         Pine         20           Clearwater         14         Pipestone         24           Cook         0         Polk         65           Cottonwood         20         Pope         6           Cottonwood         20         Pope         6           Crow Wing         85         Ramsey         835           Dakota         408         Red Lake         5           Douglas         70         Rewille         43           Faribault         18         Rice         98           Fillmore         9         Rock         17           Freeborn         26         Roseau         18           Goodhue         69         Scott         110 </td <td>Big Stone</td> <td>4</td> <td>Mower</td> <td>31</td>    | Big Stone                             | 4      | Mower           | 31                  |
| Brown         39         Nicollet         42           Carlton         51         Nobles         47           Carver         41         Norman         9           Cass         26         Olmsted         93           Chippewa         35         Otter Tail         71           Chisago         48         Pennington         18           Clay         89         Pine         20           Clearwater         14         Pipestone         24           Cook         0         Polk         65           Cotk         0         Polk         65           Cotwowood         20         Pope         6           Crow Wing         85         Ransey         835           Dakta         408         Red Lake         5           Dodge         4         Redwood         34           Bodge         4         Redwood         34           Faribault         18         Rice         98           Fillmore         9         Rock         17           Freeborn         26         Roseau         18           Goodhue         69         Sott         110  | Blue Earth                            | 38     | Murray          | 8                   |
| Carver         41         Norman         9           Cass         26         Olmsted         93           Chippewa         35         Otter Tail         71           Chisago         48         Pennington         18           Clay         89         Pine         20           Clearwater         14         Pipestone         24           Cook         0         Polk         65           Cottonwood         20         Pope         6           Crow Wing         85         Ramsey         835           Dakota         408         Red Lake         5           Dodge         4         Redwood         34           Douglas         70         Renville         43           Faribault         18         Rice         98           Fillmore         9         Rock         17           Freeborn         26         Roseau         18           Goodhue         69         Scott         110           Grant         8         Sherburne         77           Hennepin         1,640         Sibley         10           Hubbard         41         Stearns         20  | Brown                                 | 39     |                 | 42                  |
| Cass         26         Olmsted         93           Chippewa         35         Otter Tail         71           Chisago         48         Pennington         18           Clay         89         Pine         20           Clearwater         14         Pipestone         24           Cook         0         Polk         65           Cottonwood         20         Pope         6           Crow Wing         85         Ramsey         835           Dakota         408         Red Lake         5           Dodge         4         Redwood         34           Douglas         70         Renville         43           Faribault         18         Rice         98           Fillmore         9         Rock         17           Freeborn         26         Roseau         18           Goodhue         69         Scott         110           Grant         8         Sherburne         77           Hennepin         1,640         Sibley         10           Hubbard         4         St. Louis         289           Hubbard         4         Steele <td< td=""><td>Carlton</td><td>51</td><td>Nobles</td><td>47</td></td<> | Carlton                               | 51     | Nobles          | 47                  |
| Chippewa         35         Otter Tail         71           Chisago         48         Pennigton         18           Clay         89         Pine         20           Clearwater         14         Pipestone         24           Cook         0         Polk         65           Cottonwood         20         Pope         6           Crow Wing         85         Ramsey         835           Dakota         408         Red Lake         5           Dodge         4         Redwood         34           Douglas         70         Renville         43           Faribault         18         Rice         98           Fillmore         9         Rock         17           Freeborn         26         Roseau         18           Goodhue         69         Scott         110           Grant         8         Sherburne         77           Hennepin         1,640         Sibley         10           Houston         14         St. Louis         289           Hubbard         41         Stearns         20           Isanti         58         Steele   | Carver                                | 41     | Norman          | 9                   |
| Chisago         48         Pennington         18           Clay         89         Pine         20           Clearwater         14         Pipestone         24           Cook         0         Polk         65           Cottonwood         20         Pope         6           Crow Wing         85         Ramsey         835           Dakota         408         Red Lake         5           Dodge         4         Redwood         34           Douglas         70         Renville         43           Faribault         18         Rice         98           Fillmore         9         Rock         17           Freeborn         26         Roseau         18           Goodhue         69         Scott         110           Grant         8         Sherburne         77           Hennepin         1,640         Sibley         10           Houston         14         St. Louis         289           Hubbard         41         Stearns         209           Isanti         58         Steele         11           Itasca         51         Stevens <td< td=""><td>Cass</td><td>26</td><td>Olmsted</td><td>93</td></td<>   | Cass                                  | 26     | Olmsted         | 93                  |
| Chisago         48         Pennington         18           Clay         89         Pine         20           Clearwater         14         Pipestone         24           Cook         0         Polk         65           Cottonwood         20         Pope         6           Crow Wing         85         Ramsey         835           Dakota         408         Red Lake         5           Dodge         4         Redwood         34           Douglas         70         Renville         43           Faribault         18         Rice         98           Fillmore         9         Rock         17           Freeborn         26         Roseau         18           Goodhue         69         Scott         110           Grant         8         Sherburne         77           Hennepin         1,640         Sibley         10           Houston         14         St. Louis         289           Hubbard         41         Stearns         209           Isanti         58         Steele         11           Itasca         51         Stevens <td< td=""><td></td><td></td><td></td><td></td></td<>                  |                                       |        |                 |                     |
| Olay         89         Pine         20           Clearwater         14         Pipestone         24           Cook         0         Polk         65           Cottonwood         20         Pope         6           Crow Wing         85         Ramsey         835           Dakota         408         Red Lake         5           Dodge         4         Redwood         34           Douglas         70         Renville         43           Faribault         18         Rice         98           Fillmore         9         Rock         17           Freeborn         26         Roseau         18           Goodhue         69         Scott         110           Grant         8         Sherburne         77           Hennepin         1,640         Sibley         10           Houston         14         St. Louis         289           Hubbard         41         Stearns         209           Isanti         58         Steele         11           Itasca         51         Stevens         9           Jackson         10         Swift         18 <td></td> <td></td> <td></td> <td></td>                           |                                       |        |                 |                     |
| Clearwater         14         Pipestone         24           Cook         0         Polk         65           Cottonwood         20         Pope         6           Crow Wing         85         Ramsey         835           Dakota         408         Red Lake         5           Dodge         4         Redwood         34           Douglas         70         Renville         43           Faribault         18         Rice         98           Fillmore         9         Rock         17           Freeborn         26         Roseau         18           Goodhue         69         Scott         110           Grant         8         Sherburne         77           Hennepin         1,640         Sibley         10           Houston         14         St. Louis         289           Hubbard         41         Stearns         209           Isanti         58         Steele         11           Itasca         55         Stevens         9           Jackson         10         Swift         18           Kanabee         21         Todd         30  |                                       |        |                 |                     |
| Cook         0         Polk         65           Cottonwood         20         Pope         6           Crow Wing         85         Ramsey         835           Dakota         408         Red Lake         5           Dodge         4         Redwood         34           Douglas         70         Renville         43           Faribault         18         Rice         98           Fillmore         9         Rock         17           Freeborn         26         Roseau         18           Goodhue         69         Scott         110           Grant         8         Sherburne         77           Hennepin         1,640         Sibley         10           Houston         14         St. Louis         289           Hubbard         41         Stearns         209           Isanti         58         Steele         11           Itasca         51         Stevens         9           Jackson         10         Swift         18           Kanabec         21         Todd         30           Kandiyohi         79         Traverse         5 <td>•</td> <td></td> <td></td> <td></td>                          | •                                     |        |                 |                     |
| Cottonwood         20         Pope         6           Crow Wing         85         Ramsey         835           Dakota         408         Red Lake         5           Dodge         4         Redwood         34           Douglas         70         Renville         43           Faribault         18         Rice         98           Fillmore         9         Rock         17           Freeborn         26         Roseau         18           Goodhue         69         Scott         110           Grant         8         Sherburne         77           Hennepin         1,640         Sibley         10           Houston         14         St. Louis         289           Hubbard         41         Stearns         209           Isanti         58         Steele         11           Itasca         51         Stevens         9           Jackson         10         Swift         18           Kanabec         21         Todd         30           Kandiyohi         79         Traverse         5           Kittson         22         Wabasha <t< td=""><td></td><td></td><td>-</td><td></td></t<>                  |                                       |        | -               |                     |
| Crow Wing         85         Ramsey         835           Dakota         408         Red Lake         5           Dodge         4         Redwood         34           Douglas         70         Renville         43           Faribault         18         Rice         98           Fillmore         9         Rock         17           Freeborn         26         Roseau         18           Goodhue         69         Scott         110           Grant         8         Sherburne         77           Hennepin         1,640         Sibley         10           Houston         14         St. Louis         289           Hubbard         41         Stearns         209           Isanti         58         Steele         11           Itasca         51         Stevens         9           Jackson         10         Swift         18           Kanabec         21         Todd         30           Kandiyohi         79         Traverse         5           Kittson         22         Wabasha         3           Kochiching         11         Wadena   |                                       |        |                 |                     |
| Dakota         408         Red Lake         5           Dodge         4         Redwood         34           Douglas         70         Renville         43           Faribault         18         Rice         98           Fillmore         9         Rock         17           Freeborn         26         Roseau         18           Goodhue         69         Scott         110           Grant         8         Sherburne         77           Hennepin         1,640         Sibley         10           Houston         14         St. Louis         289           Hubbard         41         Stearns         209           Isanti         58         Steele         11           Itasca         51         Stevens         9           Jackson         10         Swift         18           Kanabec         21         Todd         30           Kandiyohi         79         Traverse         5           Kittson         22         Wabasha         3           Koochiching         11         Wadena         20           Lac qui Parle         21         Waseca   |                                       |        |                 |                     |
| Dodge         4         Redwood         34           Douglas         70         Renville         43           Faribault         18         Rice         98           Fillmore         9         Rock         17           Freeborn         26         Roseau         18           Goodhue         69         Scott         110           Grant         8         Sherburne         77           Hennepin         1,640         Sibley         10           Houston         14         St. Louis         289           Hubbard         41         Stearns         209           Isanti         58         Steele         11           Itasca         51         Stevens         9           Jackson         10         Swift         18           Kanabec         21         Todd         30           Kandiyohi         79         Traverse         5           Kittson         22         Wabasha         3           Koochiching         11         Wadena         20           Lac qui Parle         21         Waseca         20           Lake         19         Washington   |                                       | -      |                 |                     |
| Douglas         70         Renville         43           Faribault         18         Rice         98           Fillmore         9         Rock         17           Freeborn         26         Roseau         18           Goodhue         69         Scott         110           Grant         8         Sherburne         77           Hennepin         1,640         Sibley         10           Houston         14         St. Louis         289           Hubbard         41         Stearns         209           Isanti         58         Steele         11           Itasca         51         Stevens         9           Jackson         10         Swift         18           Kanabec         21         Todd         30           Kandiyohi         79         Traverse         5           Kittson         22         Wabasha         3           Koochiching         11         Wadena         20           Lac qui Parle         21         Waseca         20           Lake         19         Washington         272           Lake of the Woods         2         Wato   |                                       |        |                 |                     |
| Faribault         18         Rice         98           Fillmore         9         Rock         17           Freeborn         26         Roseau         18           Goodhue         69         Scott         110           Grant         8         Sherburne         77           Hennepin         1,640         Sibley         10           Houston         14         St. Louis         289           Hubbard         41         Stearns         209           Isanti         58         Steele         11           Itasca         51         Stevens         9           Jackson         10         Swift         18           Kanabec         21         Todd         30           Kandiyohi         79         Traverse         5           Kittson         22         Wabasha         3           Koochiching         11         Wadena         20           Lac qui Parle         21         Waseca         20           Lake         19         Washington         272           Lake of the Woods         2         Watonwan         9           Le Sueur         22         Wilk   |                                       |        |                 |                     |
| Fillmore         9         Rock         17           Freeborn         26         Roseau         18           Goodhue         69         Scott         110           Grant         8         Sherburne         77           Hennepin         1,640         Sibley         10           Houston         14         St. Louis         289           Hubbard         41         Stearns         209           Isanti         58         Steele         11           Itasca         51         Stevens         9           Jackson         10         Swift         18           Kanabec         21         Todd         30           Kandiyohi         79         Traverse         5           Kittson         22         Wabaha         3           Koochiching         11         Wadena         20           Lac qui Parle         21         Waseca         20           Lake         19         Washington         272           Lake of the Woods         2         Watonwan         9           Le Sueur         22         Wilkin         11           Lincoln         2         Wilkin   |                                       |        |                 |                     |
| Freeborn         26         Roseau         18           Goodhue         69         Scott         110           Grant         8         Sherburne         77           Hennepin         1,640         Sibley         10           Houston         14         St. Louis         289           Hubbard         41         Stearns         209           Isanti         58         Steele         11           Itasca         51         Stevens         9           Jackson         10         Swift         18           Kanabec         21         Todd         30           Kandiyohi         79         Traverse         5           Kittson         22         Wabasha         3           Koochiching         11         Wadena         20           Lac qui Parle         21         Waseca         20           Lake         19         Washington         272           Lake of the Woods         2         Watonwan         9           Le Sueur         22         Wilkin         11           Lincoln         2         Winona         49           Lyon         46         Wright   |                                       |        |                 |                     |
| Goodhue         69         Scott         110           Grant         8         Sherburne         77           Hennepin         1,640         Sibley         10           Houston         14         St. Louis         289           Hubbard         41         Stearns         209           Isanti         58         Steele         11           Itasca         51         Stevens         9           Jackson         10         Swift         18           Kanabec         21         Todd         30           Kandiyohi         79         Traverse         5           Kittson         22         Wabasha         3           Koochiching         11         Wadena         20           Lac qui Parle         21         Waseca         20           Lake         19         Washington         272           Lake of the Woods         2         Watonwan         9           Le Sueur         22         Wilkin         11           Lincoln         2         Winona         49           Lyon         46         Wright         120           Mahnomen         7         Yellow   |                                       |        |                 |                     |
| Grant         8         Sherburne         77           Hennepin         1,640         Sibley         10           Houston         14         St. Louis         289           Hubbard         41         Stearns         209           Isanti         58         Steele         11           Itasca         51         Stevens         9           Jackson         10         Swift         18           Kanabec         21         Todd         30           Kandiyohi         79         Traverse         5           Kittson         22         Wabasha         3           Koochiching         11         Wadena         20           Lac qui Parle         21         Waseca         20           Lake         19         Washington         272           Lake of the Woods         2         Watonwan         9           Le Sueur         22         Wilkin         11           Lincoln         2         Winona         49           Lyon         46         Wright         120           Mahnomen         7         Yellow Medicine         17           Mannom/missing         0   |                                       |        |                 |                     |
| Hennepin         1,640         Sibley         10           Houston         14         St. Louis         289           Hubbard         41         Stearns         209           Isanti         58         Steele         11           Itasca         51         Stevens         9           Jackson         10         Swift         18           Kanabec         21         Todd         30           Kandiyohi         79         Traverse         5           Kittson         22         Wabasha         3           Koochiching         11         Wadena         20           Lac qui Parle         21         Waseca         20           Lake         19         Washington         272           Lake of the Woods         2         Watonwan         9           Le Sueur         22         Wilkin         11           Lincoln         2         Winona         49           Lyon         46         Wright         120           Mahnomen         7         Yellow Medicine         17           Marshall         16         Unknown/missing         0   |                                       |        |                 |                     |
| Houston         14         St. Louis         289           Hubbard         41         Stearns         209           Isanti         58         Steele         11           Itasca         51         Stevens         9           Jackson         10         Swift         18           Kanabec         21         Todd         30           Kandiyohi         79         Traverse         5           Kittson         22         Wabasha         3           Koochiching         11         Wadena         20           Lac qui Parle         21         Waseca         20           Lake         19         Washington         272           Lake of the Woods         2         Watonwan         9           Le Sueur         22         Wilkin         11           Lincoln         2         Winona         49           Lyon         46         Wright         120           Mahnomen         7         Yellow Medicine         17           Marshall         16         Unknown/missing         0  |                                       |        |                 |                     |
| Hubbard         41         Stearns         209           Isanti         58         Steele         11           Itasca         51         Stevens         9           Jackson         10         Swift         18           Kanabec         21         Todd         30           Kandiyohi         79         Traverse         5           Kittson         22         Wabasha         3           Koochiching         11         Wadena         20           Lac qui Parle         21         Waseca         20           Lake         19         Washington         272           Lake of the Woods         2         Watonwan         9           Le Sueur         22         Wilkin         11           Lincoln         2         Winona         49           Lyon         46         Wright         120           Mahnomen         7         Yellow Medicine         17           Marshall         16         Unknown/missing         0   |                                       |        |                 |                     |
| Isanti         58         Steele         11           Itasca         51         Stevens         9           Jackson         10         Swift         18           Kanabec         21         Todd         30           Kandiyohi         79         Traverse         5           Kittson         22         Wabasha         3           Koochiching         11         Wadena         20           Lac qui Parle         21         Waseca         20           Lake         19         Washington         272           Lake of the Woods         2         Watonwan         9           Le Sueur         22         Wilkin         11           Lincoln         2         Winona         49           Lyon         46         Wright         120           Mahnomen         7         Yellow Medicine         17           Marshall         16         Unknown/missing         0  |                                       |        |                 |                     |
| Itasca         51         Stevens         9           Jackson         10         Swift         18           Kanabec         21         Todd         30           Kandiyohi         79         Traverse         5           Kittson         22         Wabasha         3           Koochiching         11         Wadena         20           Lac qui Parle         21         Waseca         20           Lake         19         Washington         272           Lake of the Woods         2         Watonwan         9           Le Sueur         22         Wilkin         11           Lincoln         2         Winona         49           Lyon         46         Wright         120           Mahnomen         7         Yellow Medicine         17           Marshall         16         Unknown/missing         0  |                                       |        |                 |                     |
| Jackson         10         Swift         18           Kanabec         21         Todd         30           Kandiyohi         79         Traverse         5           Kittson         22         Wabasha         3           Koochiching         11         Wadena         20           Lac qui Parle         21         Waseca         20           Lake         19         Washington         272           Lake of the Woods         2         Watonwan         9           Le Sueur         22         Wilkin         11           Lincoln         2         Winona         49           Lyon         46         Wright         120           Mahnomen         7         Yellow Medicine         17           Marshall         16         Unknown/missing         0  |                                       |        |                 |                     |
| Kanabec         21         Todd         30           Kandiyohi         79         Traverse         5           Kittson         22         Wabasha         3           Koochiching         11         Wadena         20           Lac qui Parle         21         Waseca         20           Lake         19         Washington         272           Lake of the Woods         2         Watonwan         9           Le Sueur         22         Wilkin         11           Lincoln         2         Winona         49           Lyon         46         Wright         120           Mahnomen         7         Yellow Medicine         17           Marshall         16         Unknown/missing         0  |                                       |        |                 |                     |
| Kandiyohi         79         Traverse         5           Kittson         22         Wabasha         3           Koochiching         11         Wadena         20           Lac qui Parle         21         Waseca         20           Lake         19         Washington         272           Lake of the Woods         2         Watonwan         9           Le Sueur         22         Wilkin         11           Lincoln         2         Winona         49           Lyon         46         Wright         120           Mahnomen         7         Yellow Medicine         17           Marshall         16         Unknown/missing         0   |                                       |        |                 |                     |
| Kittson         22         Wabasha         3           Koochiching         11         Wadena         20           Lac qui Parle         21         Waseca         20           Lake         19         Washington         272           Lake of the Woods         2         Watonwan         9           Le Sueur         22         Wilkin         11           Lincoln         2         Winona         49           Lyon         46         Wright         120           Mahnomen         7         Yellow Medicine         17           Marshall         16         Unknown/missing         0   |                                       |        |                 |                     |
| Koochiching         11         Wadena         20           Lac qui Parle         21         Waseca         20           Lake         19         Washington         272           Lake of the Woods         2         Watonwan         9           Le Sueur         22         Wilkin         11           Lincoln         2         Winona         49           Lyon         46         Wright         120           Mahnomen         7         Yellow Medicine         17           Marshall         16         Unknown/missing         0  | -                                     |        |                 |                     |
| Lac qui Parle         21         Waseca         20           Lake         19         Washington         272           Lake of the Woods         2         Watonwan         9           Le Sueur         22         Wilkin         11           Lincoln         2         Winona         49           Lyon         46         Wright         120           Mahnomen         7         Yellow Medicine         17           Marshall         16         Unknown/missing         0   |                                       |        |                 |                     |
| Lake         19         Washington         272           Lake of the Woods         2         Watonwan         9           Le Sueur         22         Wilkin         11           Lincoln         2         Winona         49           Lyon         46         Wright         120           Mahnomen         7         Yellow Medicine         17           Marshall         16         Unknown/missing         0  |                                       | -      |                 |                     |
| Lake of the Woods         2         Watonwan         9           Le Sueur         22         Wilkin         11           Lincoln         2         Winona         49           Lyon         46         Wright         120           Mahnomen         7         Yellow Medicine         17           Marshall         16         Unknown/missing         0   | · · · · · · · · · · · · · · · · · · · |        |                 |                     |
| Le Sueur         22         Wilkin         11           Lincoln         2         Winona         49           Lyon         46         Wright         120           Mahnomen         7         Yellow Medicine         17           Marshall         16         Unknown/missing         0  |                                       |        |                 |                     |
| Lincoln         2         Winona         49           Lyon         46         Wright         120           Mahnomen         7         Yellow Medicine         17           Marshall         16         Unknown/missing         0  |                                       |        |                 | 9                   |
| Lyon         46         Wright         120           Mahnomen         7         Yellow Medicine         17           Marshall         16         Unknown/missing         0  | Le Sueur                              | 22     |                 |                     |
| Mahnomen         7         Yellow Medicine         17           Marshall         16         Unknown/missing         0   | Lincoln                               | 2      | Winona          | 49                  |
| Marshall 16 Unknown/missing 0   | Lyon                                  | 46     | Wright          | 120                 |
|   | Mahnomen                              | 7      | Yellow Medicine | 17                  |
|   | Marshall                              | 16     | Unknown/missing |                     |

## Demographics: Age

Age groups, median age, and range for confirmed and probable cases.

|                        | Median Age (Range) in Years |
|------------------------|-----------------------------|
| All Cases              | 38 (<1 month - 110)         |
| Non-Hospitalized Cases | 37 (<1 month - 110)         |
| Hospitalizations       | 65 (<1 month - 105)         |
| ICU Hospitalizations   | 65 (<1 month - 105)         |
| Deaths                 | 83 (<1 - 109)               |





Phase 3+

6/10-present

Week

MN Phases of Reopening

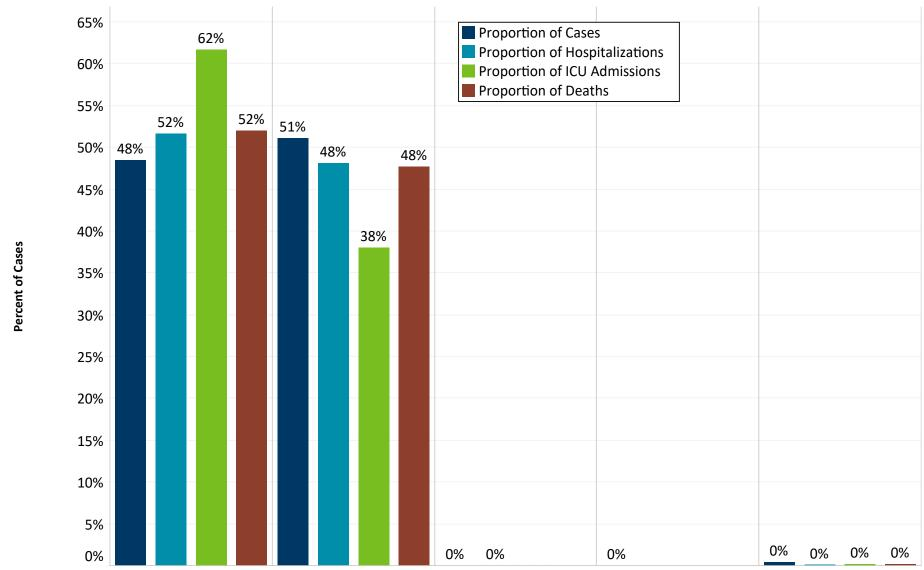
Stay Home MN

3/26-5/17

Downloadable CSV file of current data for this graph is provided at: Minnesota COVID-19 Weekly Report (https://www.health.state.mn.us/diseases/coronavirus/stats/index.html)

## Demographics: Gender

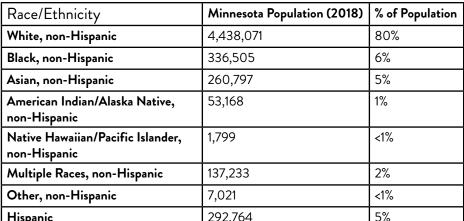
Gender for confirmed and probable cases. Gender is collected during case interview and is self-reported.

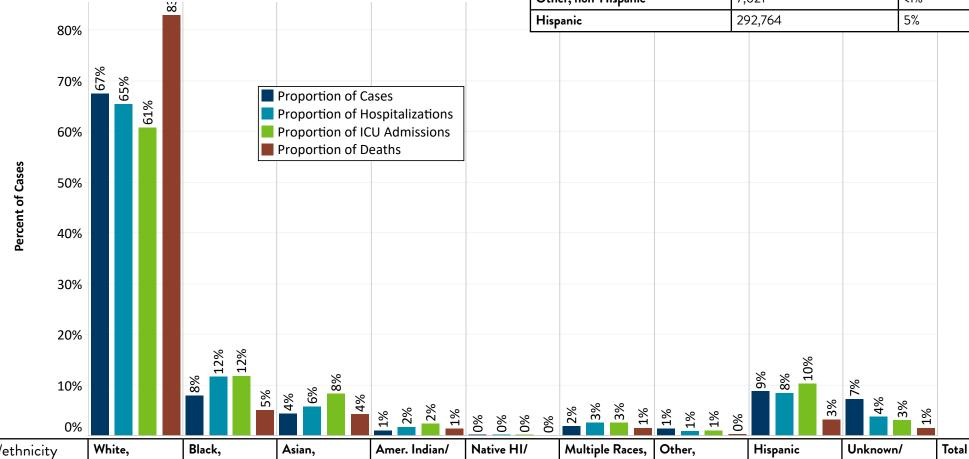


| Gender               | Male    | Female  | Other | Unk./missing | Total   |  |
|----------------------|---------|---------|-------|--------------|---------|--|
| All Cases            | 247,310 | 260,707 | 39    | 2,342        | 510,398 |  |
| Hospitalizations     | 13,907  | 12,984  | 1     | 44           | 26,936  |  |
| ICU Hospitalizations | 3,416   | 2,105   | 0     | 15           | 5,536   |  |
| Deaths               | 3,545   | 3,252   | 0     | 17           | 6,814   |  |

## Demographics: Race & Ethnicity

Race and ethnicity for confirmed and probable cases. Race and ethnicity is reported during case interview. Individuals who report more than one race are categorized into the multiple race category.

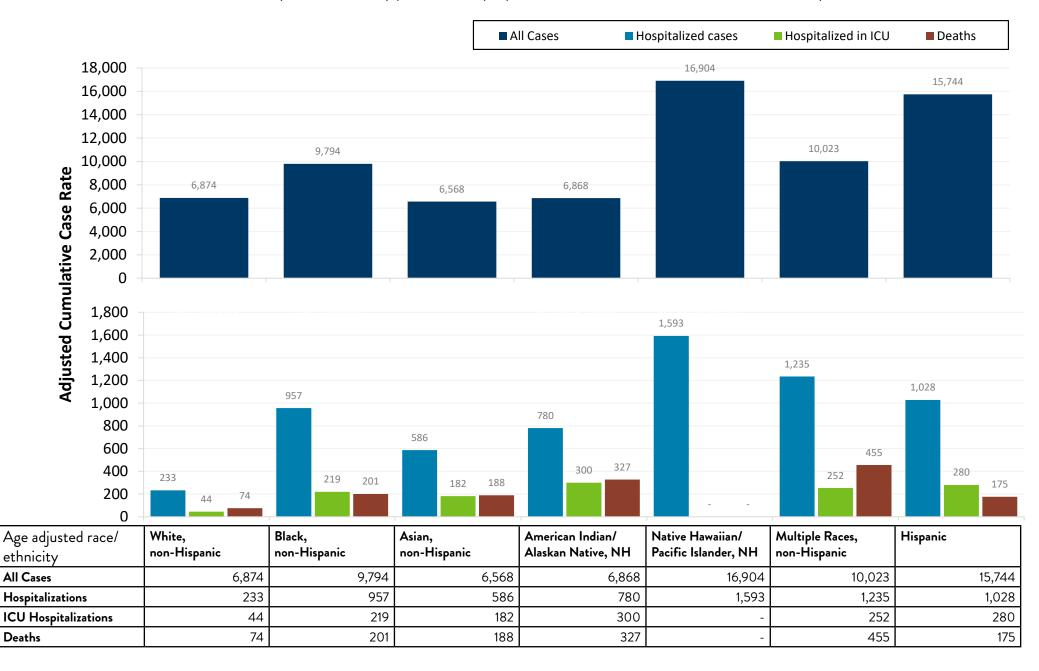




| Race/ethnicity       | White,       | Black,       | Asian,       | Amer. Indian/ | Native HI/       | Multiple Races, | Other,       | Hispanic | Unknown/ | Total   |
|----------------------|--------------|--------------|--------------|---------------|------------------|-----------------|--------------|----------|----------|---------|
| ,                    | non-Hispanic | non-Hispanic | non-Hispanic | AK Native, NH | Pacific Isl., NH | non-Hispanic    | non-Hispanic | -        | missing  |         |
| All Cases            | 344,222      | 40,405       | 22,065       | 4,847         | 569              | 9,214           | 6,872        | 45,064   | 37,140   | 510,398 |
| Hospitalizations     | 17,609       | 3,105        | 1,526        | 471           | 33               | 699             | 232          | 2,264    | 997      | 26,936  |
| ICU Hospitalizations | 3,359        | 650          | 453          | 130           | 6                | 143             | 53           | 570      | 172      | 5,536   |
| Deaths               | 5,661        | 326          | 270          | 90            | 6                | 101             | 23           | 208      | 129      | 6,814   |

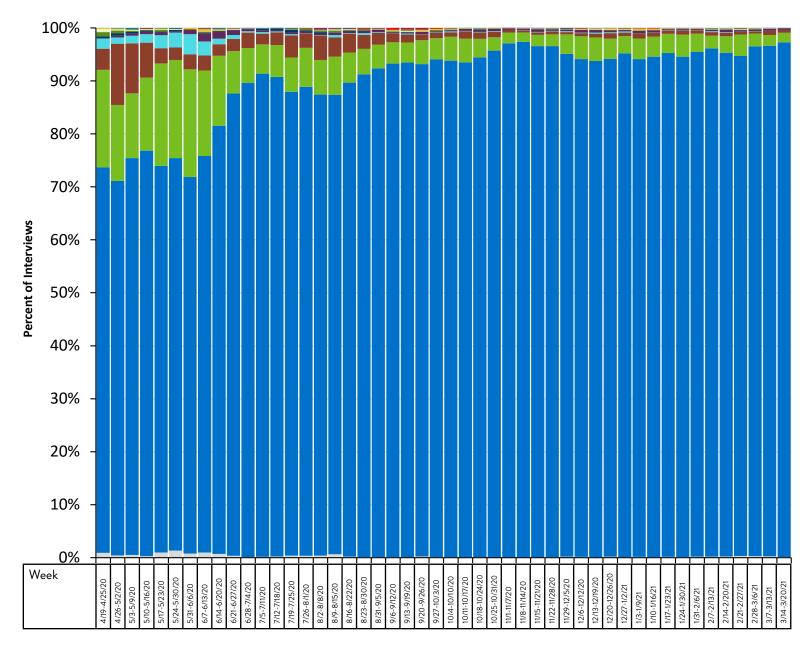
## Age-Adjusted Race & Ethnicity Rates

Age-adjusted rates allow us to compare rates for racial and ethnic groups that have very different age distributions in Minnesota; they essentially allow us to look at what the rates would be if the underlying population age distribution was the same for all races. Rates have been suppressed when total cases are less than 25. Cumulative case rate is the number of cases by race or ethnicity per 100,000 people in Minnesota. Numbers include confirmed and probable cases.



## Demographics: Interview Language

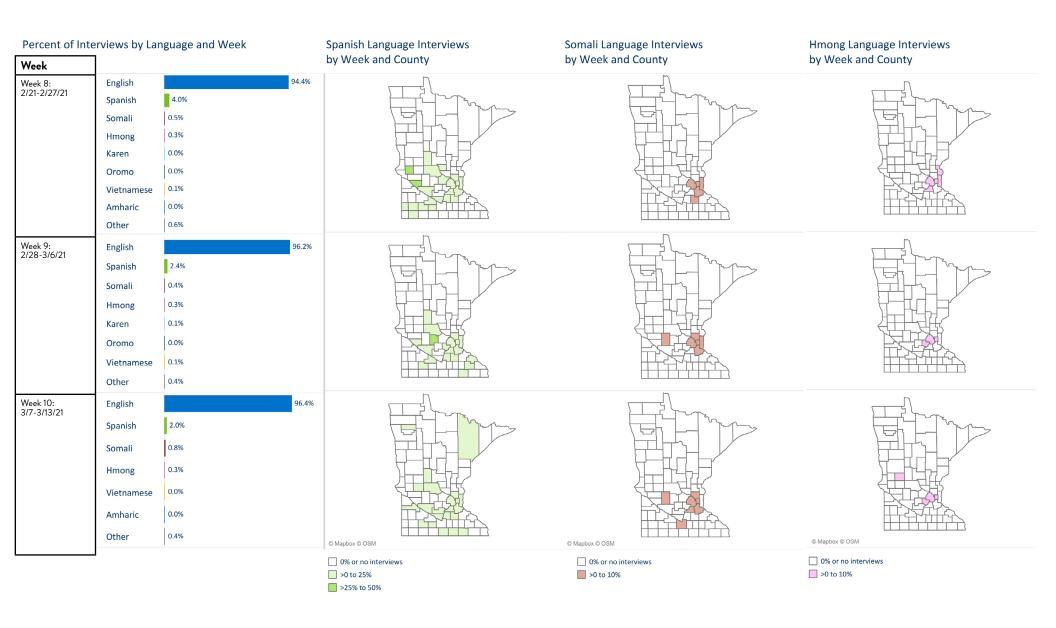
Language needs for cases interviewed by specimen collection date week. It is assumed that any interview recorded as not needing an interpreter was conducted in English.



| Language                     | Total % of |
|------------------------------|------------|
|                              | Interviews |
| <ul><li>Mandarin</li></ul>   | <1%        |
| Cantonese                    | <1%        |
| <ul><li>Russian</li></ul>    | <1%        |
| <ul><li>Arabic</li></ul>     | <1%        |
| <ul><li>Vietnamese</li></ul> | <1%        |
| <ul><li>Laotian</li></ul>    | <1%        |
| <ul><li>Amharic</li></ul>    | <1%        |
| ■ Oromo                      | <1%        |
| <ul><li>Hmong</li></ul>      | <1%        |
| Karen                        | <1%        |
| Somali                       | 1%         |
| Spanish                      | 5%         |
| <ul><li>English</li></ul>    | 93%        |
| Other                        | <1%        |

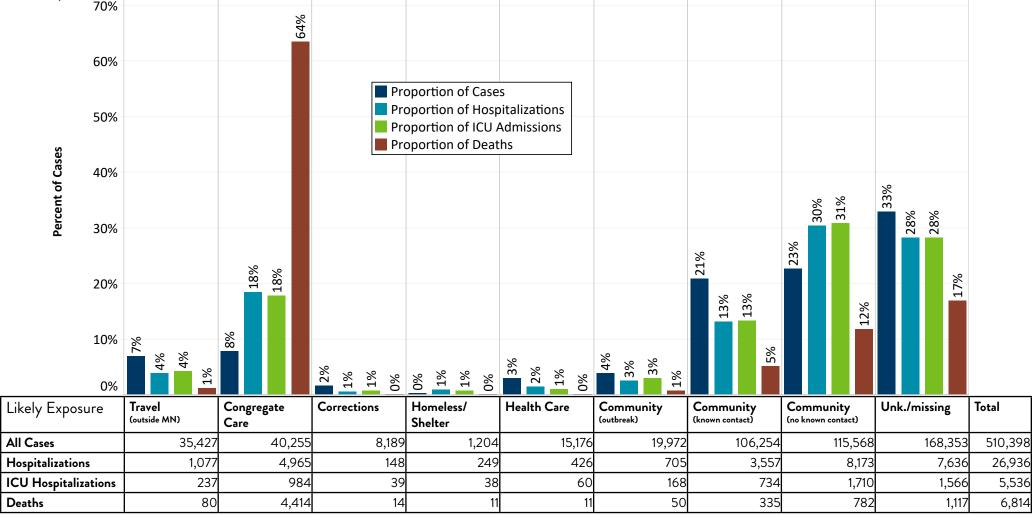
## Interview Language by County of Residence

Percent of interviews by language and week of specimen collection by county of residence.



## Likely Exposure

Likely exposure for confirmed and probable cases. Exposure data is collected at case interview. Cases are categorized according to a hierarchy following the order of exposure type: outbreak, travel, LTC staff and residents, corrections, homeless shelter, acute health care, community-exposure with known contact, community-no known exposure.



- Community (outbreak): Case was exposed to a known outbreak setting in Minnesota that is not also a congregate living setting (e.g., long-term care, corrections, shelter) or health care setting. This includes restaurant/bars, sports, worksites that are not living settings, etc.
- Travel: Case traveled outside of Minnesota in the 2 weeks before illness.
- Congregate Care Setting: Residents, and staff who are not part of a non-congregate care setting outbreak and did not have an exposure to a positive household member. Congregate care settings include long-term care facilities (LTCF), assisted living facilities, group homes, or residential behavioral health (RBH) facilities.
- Corrections: Inmates who were exposed while incarcerated, and staff of a jail/prison setting who are not part of a non-corrections outbreak and did not have an exposure to a positive household member.
- Homeless/Shelter: Residents/guests, and staff who are not part of a non-shelter outbreak and did not have an exposure to a positive household member.
- Health Care: Patients who were part of nosocomial outbreaks, and staff who are not part of a non-acute health care setting outbreak and did not have an exposure to a positive household member.
- Community (known contact with confirmed case): Case has a known exposure to a positive case and does not fit into any of the previous categories.
- Community (unknown contact with confirmed case): Case has no known exposure to a positive case and does not fit into any of the previous categories.

## Cases by Likely Exposure and Specimen Collection Date

Cases by likely exposure by specimen collection date. This chart shows how exposure to COVID-19 has changed over time during the pandemic in Minnesota. Numbers include confirmed and probable cases. Due to the need to confirm reports and Community (no known contact) reporting delays, data may be incomplete 50K Community (known contact) Community (outbreak) 45K Healthcare Homeless/Shelter Corrections 40K ■ Congregate Care ■ Travel outside of Minnesota Unknown/Missing 35K **Number of Cases** 30K 25K 20K 15K 10K 5K 0K Week

6/10-present

5/18-6/1 6/1-9

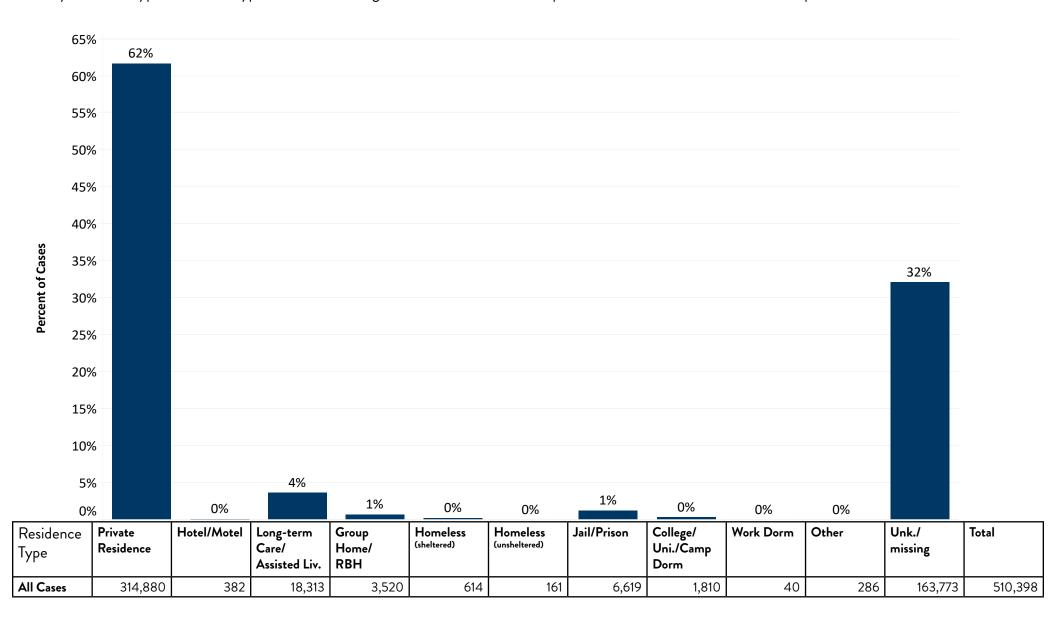
Stay Home MN

3/26-5/17

MN Phases of Reopening

## Residence Type

Cases by residence type. Residence type is collected during case interview and is self-reported. Numbers include confirmed and probable cases.



## Cases among Health Care Workers

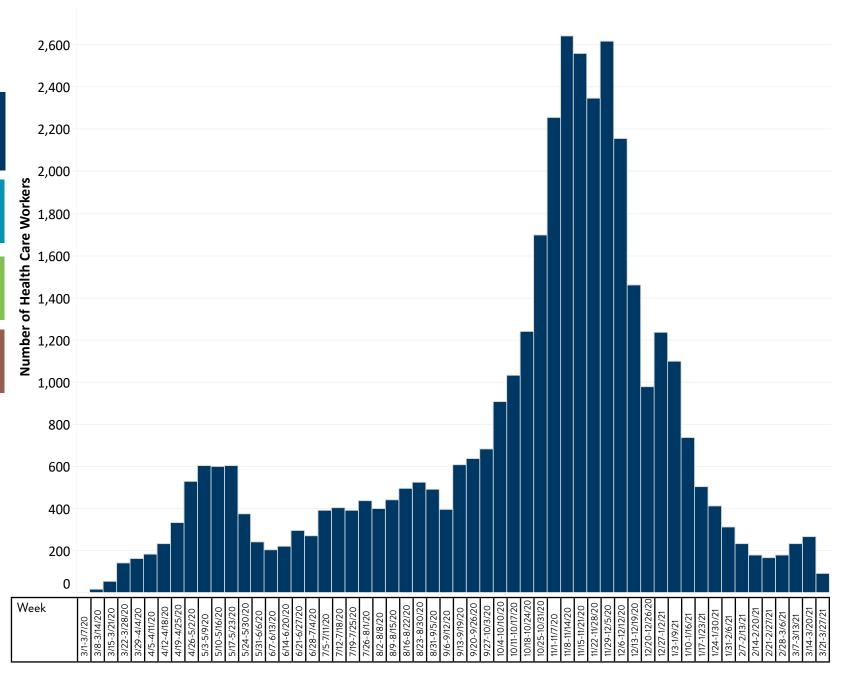
This data is for all cases who reported their occupation as health care staff in acute care or congregate care facilities. Not all cases who are health care workers were exposed at work. Numbers include confirmed and probable cases.

38,898
Total Health Care Workers
(cumulative)

924
Total Health Care Staff Hospitalized
(cumulative)

161
Total Health Care Staff Hospitalized in ICU (cumulative)

Total Health Care Staff Deaths (cumulative)



## High Risk Exposures in Health Care Workers

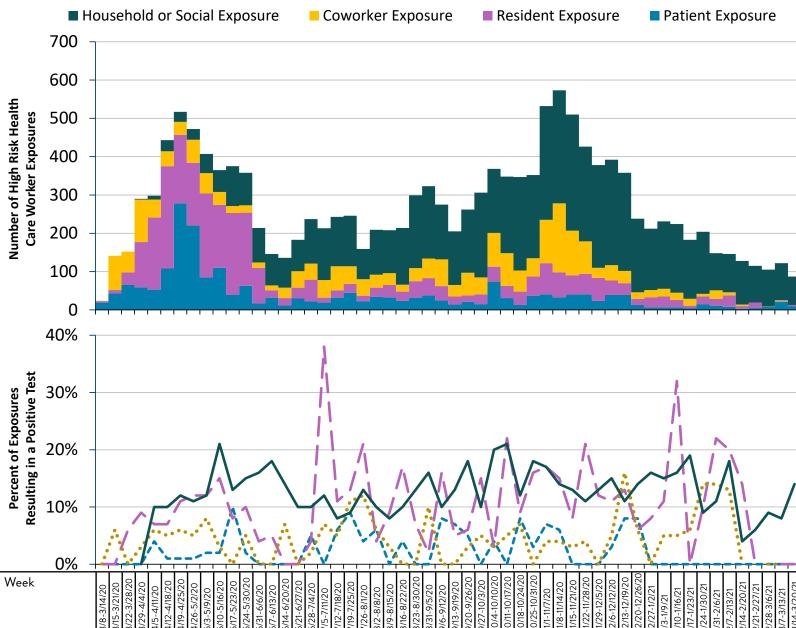
MDH works with health care facilities to monitor health care workers who have had high-risk exposures with known positive patients/residents, co-workers, or social contacts. This data shows high-risk exposures experienced by health care workers in Minnesota who have been in contact with individuals with confirmed COVID-19 and the percent of exposures that lead to a positive test within 14 days of high-risk exposure (coworker, household/social, patient or resident). This data does not capture the exposures of all health care workers who become COVID-19 cases.

14,647

Total High Risk Health Care Worker Exposures (cumulative)

Total High Risk Health Care Worker Exposures

Reulting in a Positive Test (cumulative)

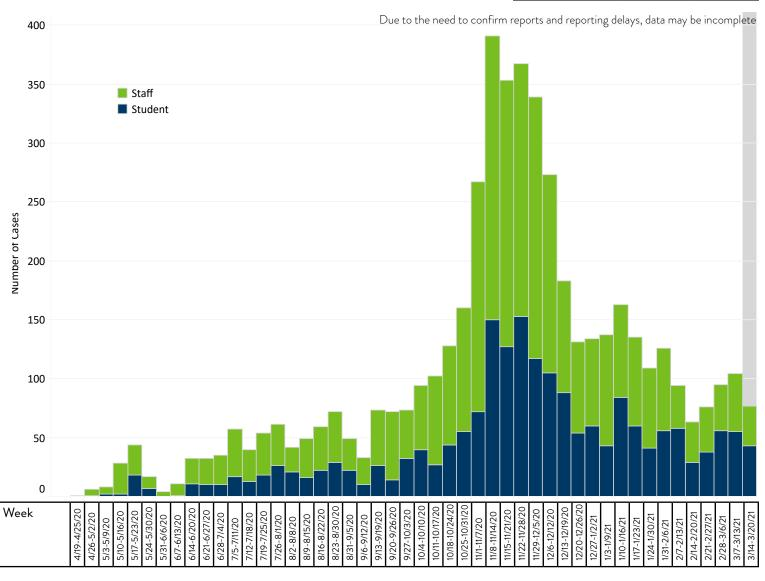


## Potential Exposure in Child Care Settings

Cases of COVID-19 with potential exposure in child care settings by specimen collection date. Cases include children and staff that attended a child care program while infectious, or who test positive and attended a child care program that reported a confirmed case in the past 28 days. Child care programs included: licensed child care centers, certified centers, summer day camps, and school-age care during peacetime emergency. Does not include in-home child cares. Cases by week are by specimen collection date. Numbers include confirmed and probable cases.



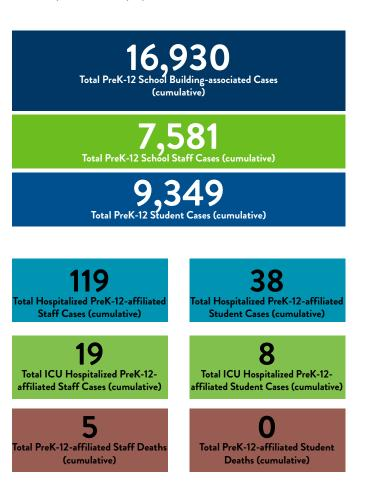


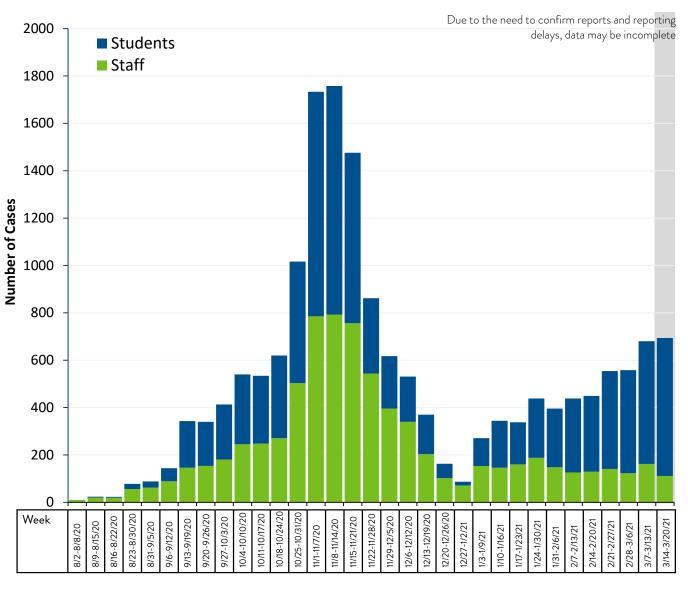


# Cases Associated with Pre-K through Grade 12 School Buildings

Cases of COVID-19 associated with school staff and students working or attending school at a prekindergarten through grade 12 building while they were able to spread COVID-19. These numbers include cases exposed in a school setting, cases exposed in other settings, and cases where the exposure setting was not confirmed. All Minnesota schools are represented including public, nonpublic, and tribal schools. Numbers include confirmed and probable cases.

Cases by week are by specimen collection date. Numbers listed as cumulative total are cumulative since Aug. 1, 2020.

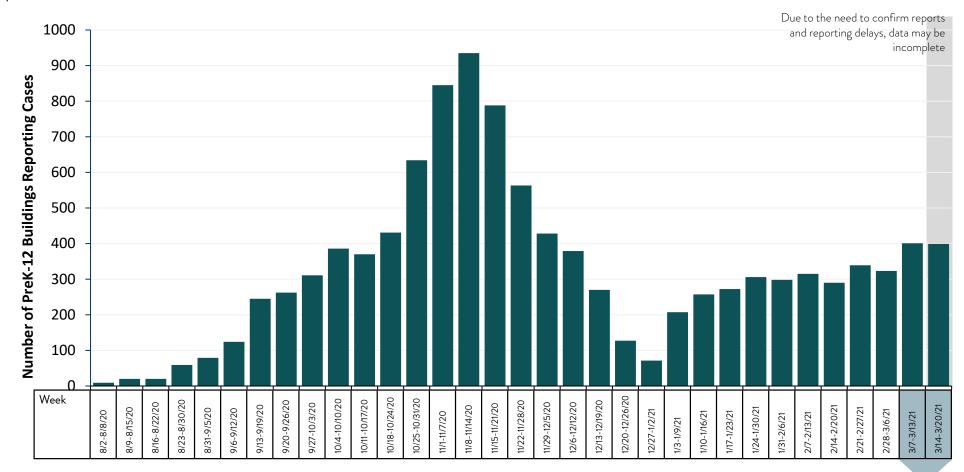




## PreK-12 School Buildings Reporting Cases

2,270
Total PreK-12 School Buildings Reporting Cases (cumulative)

Schools included are public, non-public, and tribal schools. Number of school buildings reporting cases by week are by specimen collection date. Numbers listed as cumulative total are cumulative since Aug. 1, 2020. Numbers include confirmed and probable cases.



| Cases per building | Number of buildings reporting cases<br>3/7-3/20/21 |
|--------------------|--|
| 1 case             | 366  |
| 2-4 cases          | 219  |
| ≥5 cases           | 72   |
| Total              | 657  |

A list of School buildings listed below reported 5 or more cases of COVID-19 in students or staff who were in the building while infectious during a two-week reporting period by county is available in the Minnesota Situation Update for Coronavirus Disease 2019 (https://www.health.state.mn.us/diseases/coronavirus/situation.html)

# Cases that have an Affiliation with Institutes of Higher Education (IHE)


Cases of COVID-19 affiliated with faculty, staff, and students working or enrolled at a Minnesota Institute of Higher Education (IHE) while they were potentially exposed to or able to spread COVID-19. IHE include colleges, universities, and private career schools. Numbers include confirmed and probable cases.

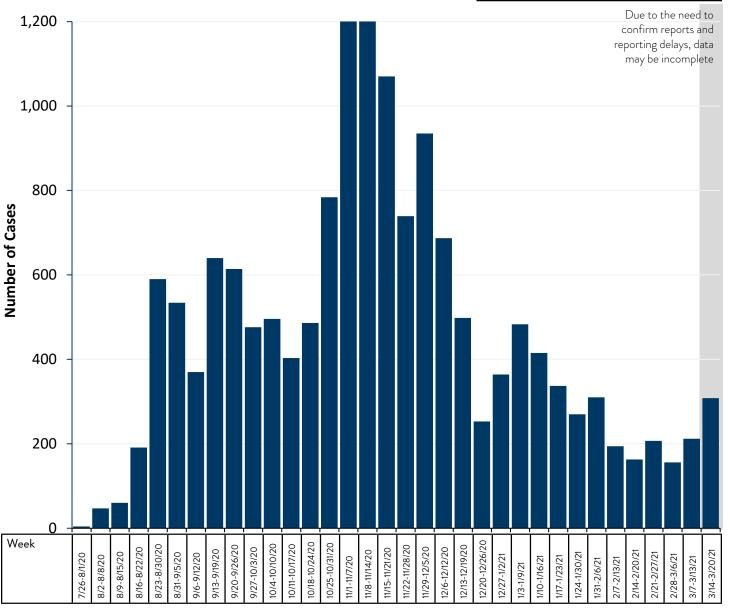
Cases by week are by specimen collection date. Numbers listed as cumulative total are cumulative since Aug. 1, 2020.

106
Total Hospitalized IHE-affiliated Cases
(cumulative)

12
Total ICU Hospitalized IHE-affiliated Case (cumulative)

Total IHE-affiliated Deaths
(cumulative)



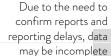


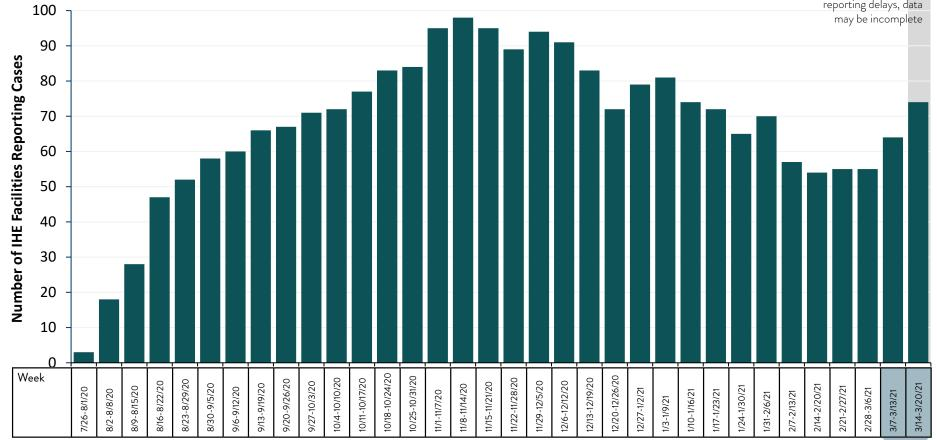
## Minnesota IHE Facilities Reporting Cases

Number of facilities that have had cases of COVID-19 in faculty, staff, and students working or enrolled at a Minnesota IHE while they were potentially exposed to or able to spread COVID-19. IHE include colleges, universities, and private career schools. Number of IHE Facilities reporting cases by week are by specimen collection date. Numbers listed as cumulative total are cumulative since Aug. 1, 2020. Numbers include confirmed and probable cases.

150

Total IHE Facilities that have Reported at Least One Case (cumulative)





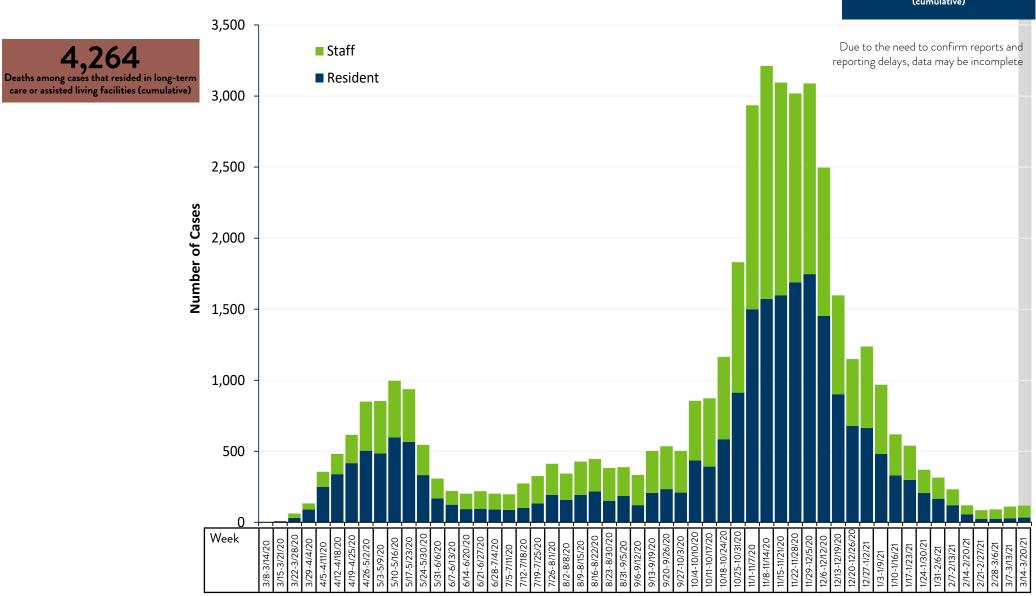
| Cases per IHE facility | Number of IHEs reporting cases 3/7-3/20/21 |
|------------------------|--|
| 1-10 cases             | 77   |
| 11-30 cases            | 8  |
| 31-99 cases            | 2  |
| ≥100 cases             | 0  |
| Total                  | 87   |

## Cases Associated with Congregate Care Settings

Cases of COVID-19 associated with staff and residents living in congregate settings by specimen collection date. Congregate care settings include nursing homes, assisted living-type facilities, group homes, and other communal-living settings with a healthcare component. Numbers include confirmed and probable cases.

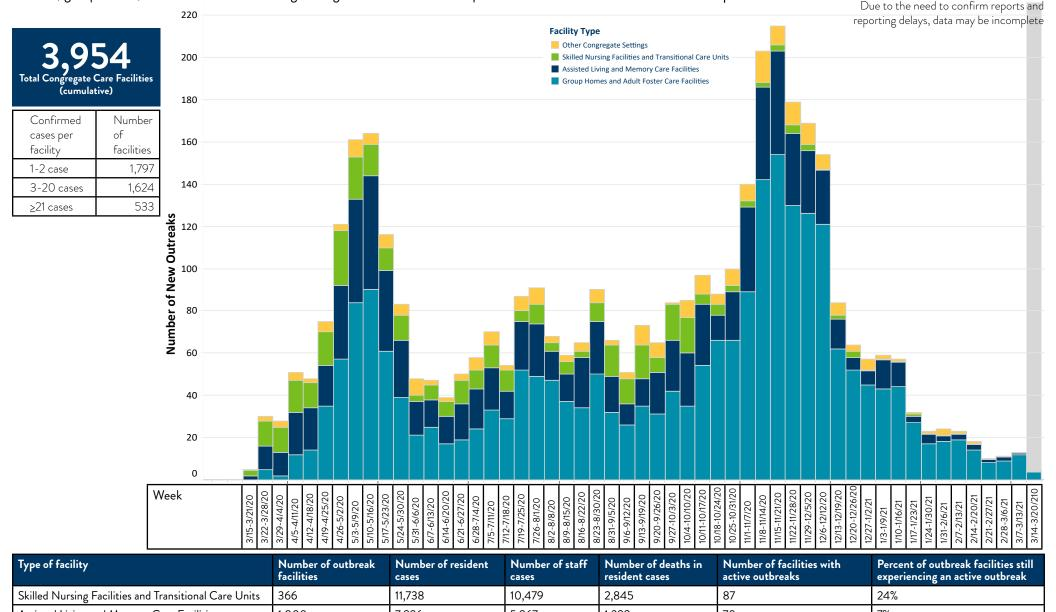
19,893
Total Congregate Care Staff (cumulative)

22,306
Total Congregate Care Residents
(cumulative)



## Congregate Care Facility Outbreaks

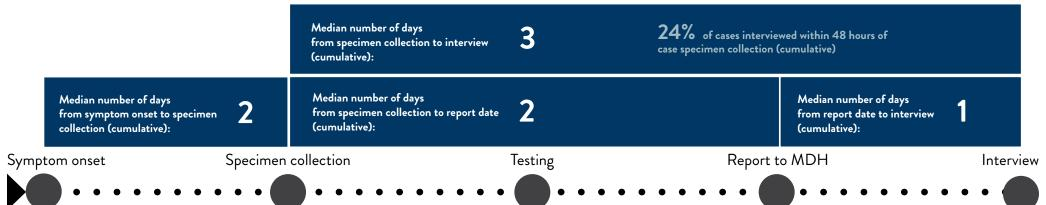
Congregate care facilities with confirmed cases in residents, staff, and visiting providers by specimen date. Congregate care settings include nursing homes, assisted living-type facilities, group homes, and other communal-living settings with a healthcare component. Numbers include confirmed and probable cases.



<sup>7,926</sup> 5,967 1,399 70 7% Assisted Living and Memory Care Facilities 1,000 76 Group Homes and Adult Foster Care Facilities 2,437 2,565 3,953 98 3% 20 8% 240 1.164 1.175 Other Congregate Care Settings

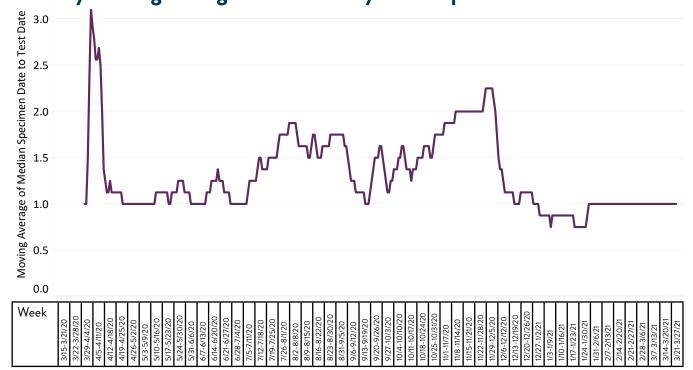
A list of congregate care facilities reporting an exposure in the last 28 days from a case in a resident, staff person, or visiting provider and a cumulative list of long-term care facilities reporting a case in a resident, staff person, or visiting service provider are available on: <a href="Minnesota Situation Update for Coronavirus Disease 2019">Minnesota Situation Update for Coronavirus Disease 2019</a> (<a href="https://www.health.state.mn.us/diseases/coronavirus/situation.html">Minnesota Situation Update for Coronavirus Disease 2019</a> (<a href="https://www.health.state.mn.us/diseases/coronavirus/situation.html">https://www.health.state.mn.us/diseases/coronavirus/situation.html</a>)

## Response Metrics: Testing and Interview Timing



Median number of days from specimen collection to testing (cumulative):

#### Seven day moving average of median days from specimen collection to testing



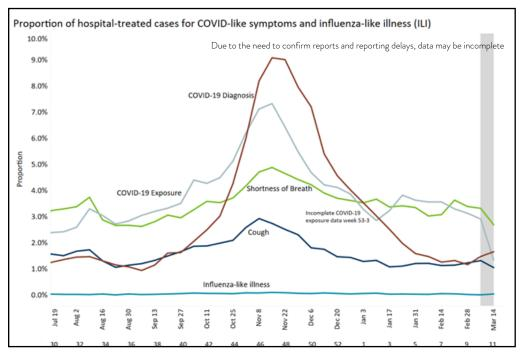
## Syndromic Surveillance

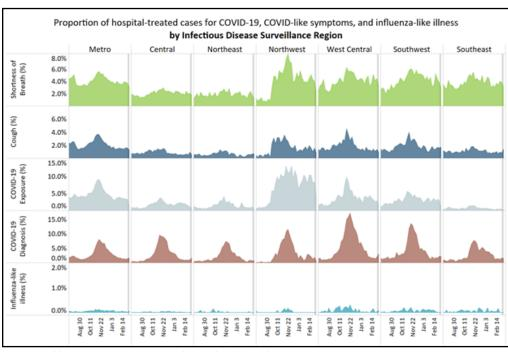
These syndromic surveillance data come from the Encounter Alert Service (EAS), which is utilizing an existing service to support and leverage the development of this activity. These data provide situational awareness to help inform public health decision making, resource allocation, and other actions.

Syndromic surveillance is a type of public health surveillance that uses near real-time data to help identify unusual activity that might need further investigation. These data help public health officials detect, monitor, and respond quickly to local public health threats and events of public health importance. The Minnesota Department of Health is currently using data on COVID-19-related symptoms and chief complaints reported during emergency department and inpatient hospital visits to identify trends. This data can provide an early signal that something is happening in a community with the outbreak even if case counts are not increasing at that time.

Data include emergency-department and inpatient hospital visits for COVID-like illness through March 20, 2021. Categories are based upon discharge diagnosis codes. Beginning with the November 27, 2020 Weekly COVID-19 report, conditions are reported from week 30 (July 20, 2020) forward due to a transition in data sources. The gray bar indicates a one week lag period in the data.

Through March 20, 2021, these data represent all patients from about 124 hospitals in Minnesota, covering approximately 88% of the hospital beds statewide. Efforts are underway to expand hospitals to more fully represent the state.





Map of Counties and Infectious Disease Surveillance Regions can be found on: Field Services Epidemiologists (https://www.health.state.mn.us/about/org/idepc/epis.html)

Minnesota Department of Health Weekly COVID-19 Report: Updated 3/25/2021 with data current as of 4 p.m. the previous day.