

This MDH Weekly COVID-19 Report presents data in an easy to interpret way and enhances the information provided in the daily Situation Update for COVID-19 web page with trends and situational insights as well as trends over time.

- <u>Minnesota Situation Update for Coronavirus Disease 2019 (COVID-19) (https://www.health.state.mn.us/diseases/coronavirus/situation.html)</u> updated daily at 11 a.m.
- Coronavirus Disease 2019 (COVID-19) (https://www.cdc.gov/coronavirus/2019-nCoV/)
- Neighboring states' COVID-19 information:
  - Wisconsin: COVID-19 (Coronavirus Disease) (https://www.dhs.wisconsin.gov/covid-19/)
  - <u>Iowa: Novel Coronavirus (COVID-19) (https://idph.iowa.gov/Emerging-Health-Issues/Novel-Coronavirus)</u>
  - North Dakota: Coronavirus (https://www.health.nd.gov/diseases-conditions/coronavirus/)
  - South Dakota: Novel Coronavirus Updates and Information (https://doh.sd.gov/news/Coronavirus.aspx)

#### **Contents**

About Minnesota COVID-19 Data2					
COVID-19 Overview Summary					
Laboratory Tests for COVID-19					
Positive COVID-19 Cases					
Cases by County of Residence					
Hospitalizations, ICU Hospitalizations					
COVID-19 Deaths					
Demographics: Age					
Demographics: Gender24					
Demographics: Race & Ethnicity					
Demographics: Interview Language					
Likely Exposure					
Residence Type31					

Cases among Health Care Workers High Risk Exposures in Health Care Workers	
Potential Exposure in Child Care Settings	34
Cases Associated with PK - Grade 12 School Buildings PreK-12 School Buildings Reporting Cases	
Cases that have an Affiliation with Institutes of Higher Education (IHE)	
Cases Associated with Congregate Care Settings	
Response Metrics: Testing and Interview Timing	4′
Syndromic Surveillance	42

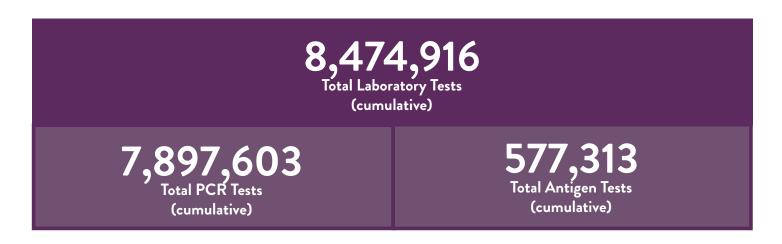


health.mn.gov/coronavirus

# About Minnesota COVID-19 Data

- Data is for cases that were tested and returned positive. Many people with COVID-19 are not tested, so the cases in this report represent only a fraction of the total number of people in Minnesota who have had COVID-19.
  - The COVID-19 case definition now includes both polymerase chain reaction (PCR) testing and antigen testing. Positive PCR test results are considered confirmed cases. Positive antigen test results are considered probable cases.
- All data is preliminary and may change as cases are investigated.
  - Many data points are collected during case interviews. Data presented below is for all cases, regardless of interview status. Data for cases pending interview may be listed as "unknown/missing".
- Weekly data is reported by MMWR week, which is the week of the year assigned by the National Notifiable Diseases Surveillance System for the purposes of disease reporting and publishing.
- Numbers listed as cumulative total are cumulative since Jan. 20, 2020 for confirmed (PCR) tests and cases, and since Sept. 1, 2020 for probable (antigen) tests and cases.
- More information on the MN Phases of Reopening can be found in the Minnesota's Stay Safe Plan (https://mn.gov/covid19/stay-safe/stay-safe-plan/index.jsp) Phase 3+ includes: Phase 3 with mask mandate (starting 7/25), Phase 3 with mask mandate and changes in social gathering limits (starting 11/13), "Dial back to save lives" (starting 11/20), "Safely reopening pools..." (starting 1/4), and "Protecting recent progress and cautiously resuming certain activities" (starting 1/10).

## **COVID-19 Overview Summary**





27,986
Total Hospitalizations
(cumulative)

5,732
Total ICU Hospitalizations (cumulative)

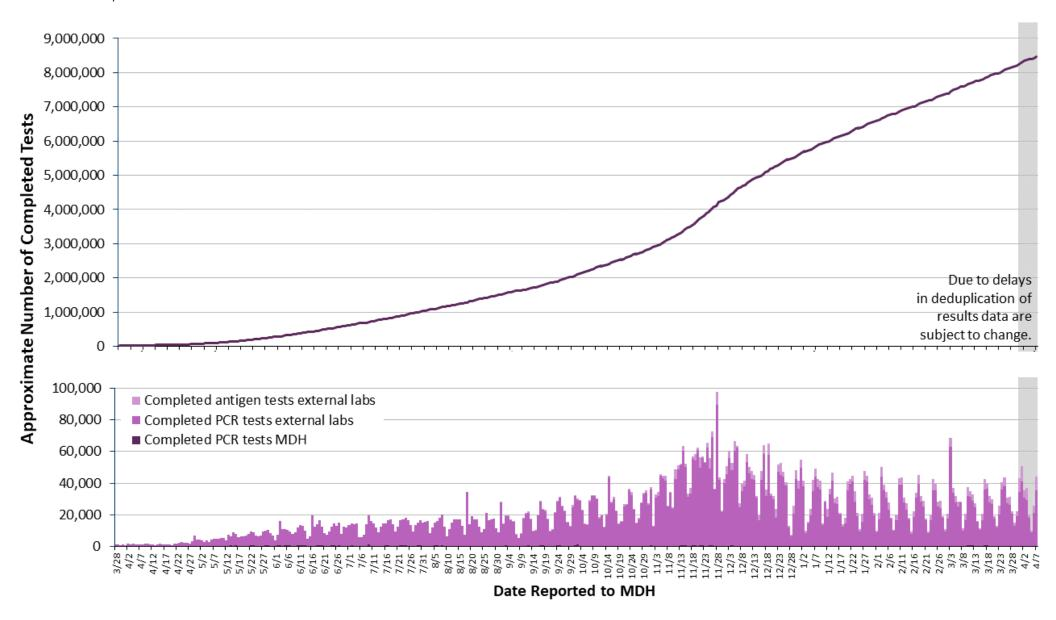
6,922
Total Deaths
(cumulative)

510,959
Total No Longer Needing Isolation (cumulative)

## **Laboratory Tests for COVID-19**

8,474,916
Total Laboratory Tests
(cumulative)

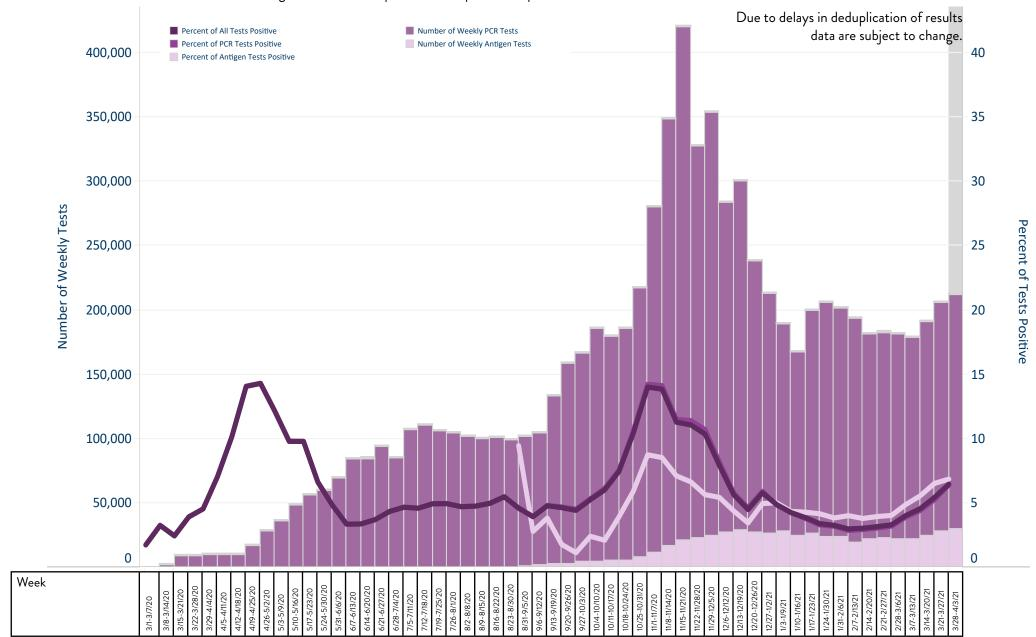
Testing numbers show how many total tests have been done for people who live in Minnesota. Some people get tested more than once. Tests are reported per test to account for changes in testing capacity and for individuals who are tested more than once over the course of the pandemic. Total laboratory tests includes both PCR and antigen tests. Tests are reported by the date the test was run in the laboratory.



■ Current data: Minnesota Situation Update for Coronavirus Disease 2019 (COVID-19) (https://www.health.state.mn.us/diseases/coronavirus/situation.html)

#### Number of Tests and Percent Positive by Week

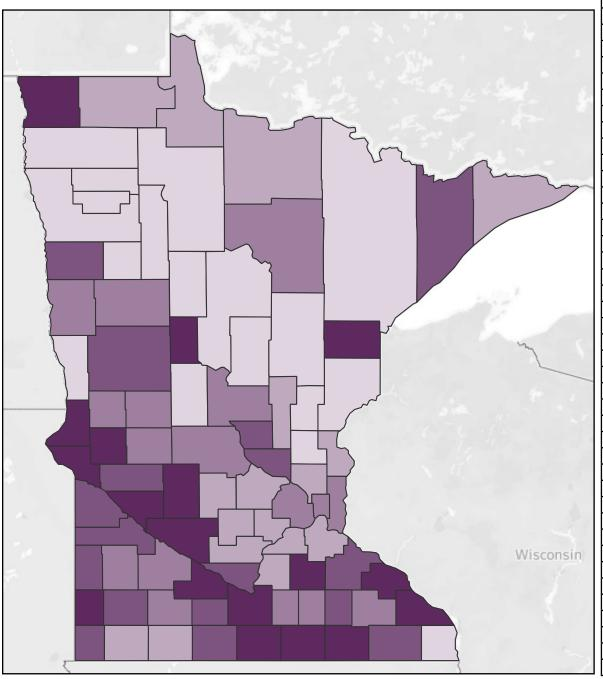
Number of tests and percentage positive by date of laboratory testing. Only tests reported by laboratories reporting both positive and negative results are included in positivity calculations. Numbers include both PCR and antigen tests. Percent positive is the percent of positive tests from the total number of tests.



#### Laboratory Test Rates by County of Residence

15,037 tests per 10,000 people statewide

Cumulative rate of tests by county of residence per 10,000 people. Only tests reported by laboratories reporting both positive and negative results are included. Numbers include both PCR and antigen tests.

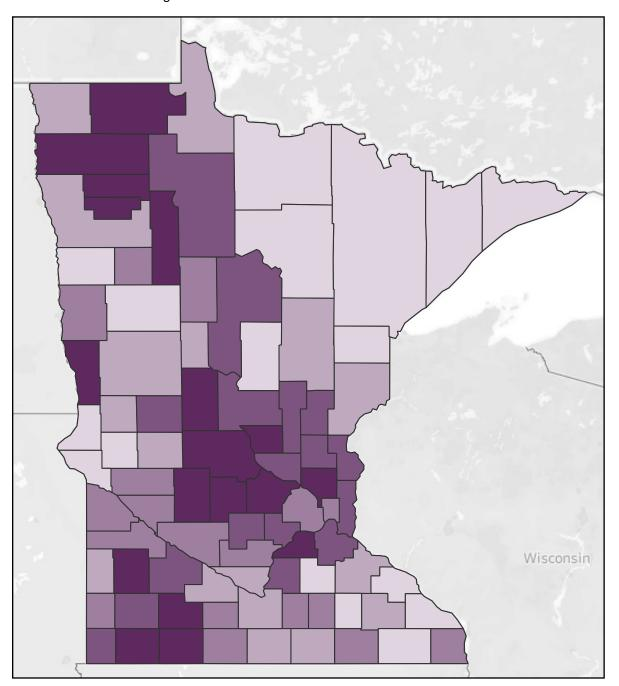


County         Number of Tests         Countlative Rate         County         Number of Tests         Countlative Rate           Atkin         14,922         9,424         Martin         3,2933         10,436           Becker         49,247         14,582         Meeker         28,338         12,279           Beltrami         48,976         10,620         Mille Lacs         33,913         13,181           Benton         60,424         15,590         Morrison         48,789         14,807           Big Stone         11,981         16,734         Murray         19,245         15,857           Brown         46,717         18,530         Nicellet         53,306         15,779           Curlon         62,355         17,545         Nobles         26,317         12,050           Carver         120,790         12,029         Norman         10,453         15,310           Chisage         7,044         12,980         Norman         10,453         15,310           Chiy         94,340         12,980         Penemigton         13,743         9,689           Clay         7,804         3,856         Pgebrone         16,347         12,777           Cook         <	acrice			tests per 10,000 people statewide		
Anoka         428,397         12,330         McLeod         48,027         13,406           Becker         49,247         14,582         Meeker         28,338         12,279           Beltrami         48,976         10,620         Mille Lucs         33,913         13,181           Berton         60,424         15,190         Morrison         48,789         14,807           Bigs Sone         11,198         22,325         Mower         69,331         17,565           Blown         46,717         18,530         Nicollet         53,306         15,779           Carlton         62,355         17,545         Nobles         26,317         12,050           Carlton         62,355         17,545         Nobles         26,317         12,050           Carver         120,790         12,029         Norman         10,453         15,332           Chisage         71,034         12,980         Perman         10,453         15,322           Chisage         71,034         12,980         Permington         13,743         9,689           Clay         94,340         15,022         Pine         27,77         9,515           Clawater         7,804         8,856	County	Number of Tests	Cumulative Rate	County	Number of Tests	Cumulative Rate
Becker         49,247         14,582         Meeker         28,338         12,279           Beltzmi         48,96         10,620         Mille Lacs         33,913         13,181           Bentan         60,424         15,190         Morrison         48,789         14,807           Big Stone         11,198         22,325         Mower         69,331         17,507           Big Stone         11,0981         16,734         Muray         13,245         51,857           Brown         46,717         18,530         Nicolliet         53,306         15,779           Carten         10,981         16,745         Nobels         26,317         12,050           Carver         120,790         12,029         Norman         10,453         15,330           Chisago         71,034         12,980         Otter Tail         89,472         15,428           Chisago         71,034         12,980         Pennington         13,743         9,689           Clay         94,340         15,022         Pine         27,777         9,515           Clawater         7,804         8,855         Pepestone         16,347         17,797           Cosk         6,755         1	Aitkin	14,922	9,424	Martin	32,933	16,496
Beltrami         48,976         10,620         Mille Lacs         33,913         13,181           Benton         60,424         15,190         Moorrison         48,789         14,807           Big Stone         11,198         22,325         Mower         69,331         17,507           Bilve Earth         110,981         16,734         Murray         13,245         15,857           Brown         46,717         18,530         Nicollet         53,306         15,779           Carton         62,355         17,545         Nobles         26,317         12,050           Carver         120,790         12,029         Norman         10,453         15,937           Cass         24,845         8,561         Olmsted         231,584         15,30           Chippewa         22,051         18,361         Ortter Tail         89,472         15,428           Chisage         71,034         12,980         Pernington         13,743         9,689           Clay         94,340         15,022         Pine         27,77         9,515           Clay         94,340         15,022         Pine         27,77         9,515           Clay         97,024         18,36	Anoka	428,397	12,330	McLeod	48,027	13,406
Benton         60,424         15,190         Morrison         48,789         14,807           Big Stone         11,198         22,325         Mower         69,331         17,507           Blue Earth         110,981         16,734         Murray         13,245         15,857           Brown         46,717         18,530         Nicellet         53,306         15,779           Carror         120,790         12,029         Norman         10,453         15,937           Cass         24,845         8,561         Olmsted         231,584         15,130           Chisage         71,034         12,960         Pennington         13,743         9,689           Clay         94,340         15,022         Pine         27,777         9,515           Claewater         7,804         8,856         Pipestone         16,347         17,799           Cook         6,755         12,719         Polk         35,622         11,276           Cottonwood         17,047         14,990         Pope         16,386         14,923           Crow Wing         67,060         10,502         Ramsey         786,143         14,518           Dakota         55,388         13,84	Becker	49,247	14,582	Meeker	28,338	12,279
Big Stone         11,198         22,325         Mower         69,331         17,507           Blue Earth         110,981         16,734         Murroy         13,245         15,857           Brown         46,777         18,530         Nicollet         53,306         15,779           Carlton         62,355         17,545         Nobles         26,317         120,590           Carver         120,790         12,029         Norman         10,553         15,937           Cass         24,845         8,561         Olmsted         231,584         15,130           Chisag         71,034         12,980         Pennington         13,743         9,689           Clay         94,340         15,022         Pine         27,777         9,515           Clawater         7,804         8,856         Pipestone         16,347         17,797           Cook         6,755         12,719         Polk         35,622         11,276           Cottonwood         17,047         14,990         Pepe         16,386         14,923           Cow Wing         67,060         10,502         Ransey         786,143         14,518           Dauglas         55,138         18,421<	Beltrami	48,976	10,620	Mille Lacs	33,913	13,181
Blue Earth   110,981   16,734   Murray   13,245   15,857   Brown   46,717   18,530   Nicollet   53,306   15,779   Carlton   62,355   17,545   Nobles   26,317   12,050   Carver   120,790   12,029   Norman   10,453   15,937   Cass   24,845   8,561   Olmsted   231,584   15,130   Chippewa   22,051   13,361   Otter fail   89,472   15,428   Chisago   71,034   12,980   Pennington   13,743   9,689   Clay   94,340   15,022   Pine   27,777   9,515   Clearwater   7,804   8,856   Pipestone   16,347   17,797   Cock   6,755   12,779   Polik   35,622   11,276   Cottonwood   17,047   14,990   Pope   16,386   14,923   13,404   15,228   Ramsey   786,143   14,518   Dakota   562,328   13,446   Red Lake   3,471   8,660   Dodge   31,404   15,258   Redwood   21,313   13,902   Douglas   55,138   14,821   Remille   24,909   16,921   Faribault   25,263   18,80   Rice   147,265   22,393   Fillmore   34,167   16,357   Rock   13,603   12,743   Goodhue   72,727   15,736   Scott   183,404   12,792   Grant   8,362   14,022   Sherburne   148,346   15,912   Hensein   18,953   10,155   Stele   33,355   14,588   Stele   33,355   14,589   Stele   13,339   12,743   Stele   13,340   13,359   Stele   13,359   14,588   Stele   13,359	Benton	60,424	15,190	Morrison	48,789	14,807
Brown         46,717         18,530         Nicollet         53,306         15,779           Carlton         62,355         17,545         Nobles         26,317         12,050           Carver         120,790         12,029         Norman         10,453         15,937           Cass         24,845         8,561         Olter fall         89,472         15,428           Chippewa         22,051         18,361         Otter fall         89,472         15,428           Chippewa         71,034         12,980         Pennington         13,743         9,689           Clay         94,340         15,022         Pine         27,717         9,515           Clarwater         7,804         8,856         Pipestone         16,347         17,797           Cock         6,755         12,719         Polk         35,622         11,276           Cottonwood         17,047         14,990         Pope         16,386         14,923           CrowWing         67,060         10,502         Remsey         766,143         14,151           Dakota         55,328         13,404         Red Lake         3,471         8,660           Deuglas         31,404         15,2	Big Stone	11,198	22,325	Mower	69,331	17,507
Carlton         62,355         17,545         Nobles         26,317         12,050           Carver         120,790         12,029         Norman         10,453         15,937           Cass         24,845         8,561         Olmsted         231,884         15,130           Chippewa         22,051         18,361         Otter Tail         89,472         15,428           Chisago         71,034         12,980         Pennington         13,743         9,689           Cley         94,340         15,022         Pine         27,777         9,515           Clearwater         7,804         8,856         Pipestone         16,347         12,797           Cook         6,755         12,719         Polik         35,622         11,276           Cottonwood         17,047         14,990         Pope         16,386         14,923           Crow Wing         67,060         10,502         Ramsey         786,143         14,518           Dakota         562,328         13,446         Red Lake         3,471         8,660           Douglas         55,138         14,828         Renwille         24,909         16,921           Faribault         25,263 <td< td=""><td>Blue Earth</td><td>110,981</td><td>16,734</td><td>Murray</td><td>13,245</td><td>15,857</td></td<>	Blue Earth	110,981	16,734	Murray	13,245	15,857
Carver         120,790         12,029         Norman         10,453         15,937           Cass         24,845         8,561         Olmsted         231,584         15,130           Chisage         71,034         12,980         Pennington         13,743         9,689           Clay         94,340         15,022         Pine         27,717         9,515           Clay         7,804         8,856         Pipestone         16,347         17,797           Cook         6,755         12,719         Polk         35,622         11,276           Cottonwood         17,047         14,990         Pope         16,386         14,923           Crow Wing         67,060         10,502         Ramey         786,143         14,518           Dadge         31,404         15,288         Redwood         21,313         13,902           Douglas         55,138         14,821         Reviville         24,909         16,921           Friebour         34,167         16,337         Rock         15,603         16,576           Freeborn         55,867         18,301         Roseau         19,703         12,743           Goodhue         72,727         15,736	Brown	46,717	18,530	Nicollet	53,306	15,779
Cass         24,845         8,561         Olmsted         231,584         15,130           Chippewa         22,051         18,361         Otter Tail         89,472         15,428           Chisago         71,034         12,980         Pennington         13,743         9,689           Clay         94,340         15,022         Pine         27,717         9,515           Clearwater         7,804         8,856         Pipestone         16,347         17,797           Coek         6,755         12,719         Polk         35,622         11,276           Cottomwood         17,047         14,990         Pope         16,386         14,923           Crow Wing         67,060         10,502         Ransey         786,143         14,518           Dakota         562,328         13,446         Red Lake         3,471         8,660           Dedge         31,404         15,258         Redwood         21,313         13,902           Deuglas         55,138         14,821         Renville         24,909         16,921           Faribault         25,263         18,180         Rice         147,265         22,333           Fillmore         34,167         1	Carlton	62,355	17,545	Nobles	26,317	12,050
Chippewa         22,051         18,361         Otter Tail         89,472         15,428           Chisago         71,034         12,980         Pennington         13,743         9,689           Clay         94,340         15,022         Pine         27,717         9,515           Clearwater         7,804         8,856         Pipestone         16,347         17,797           Cook         6,755         12,719         Polk         35,622         11,276           Cottonwood         17,047         14,990         Pope         16,386         14,923           Grow Wing         67,060         10,502         Ramsey         786,143         14,518           Dakota         562,328         13,446         Red Lake         3,471         8,660           Dedge         31,404         15,258         Redwood         21,313         13,902           Faribault         25,263         18,180         Rice         147,265         22,393           Fillmore         34,167         16,337         Rock         15,603         16,576           Freeborn         55,867         18,301         Roseau         19,703         12,743           Goodhue         72,727         15	Carver	120,790	12,029	Norman	10,453	15,937
Chisago         71,034         12,980         Pennington         13,743         9,689           Clay         94,340         15,022         Pine         27,717         9,515           Clearwater         7,804         8,856         Pipestone         16,347         17,797           Cook         6,755         12,79         Polk         35,622         11,276           Cottonwood         17,047         14,990         Pope         16,386         14,923           Crow Wing         67,060         10,502         Ramsey         786,143         14,518           Dakota         562,328         13,446         Red Lake         3,471         8,660           Dodge         31,404         15,528         Redwood         21,313         13,902           Faribault         25,263         18,180         Rice         147,265         22,393           Fillmore         34,167         16,357         Rock         15,603         16,576           Freeborn         55,867         18,301         Roseau         19,703         12,743           Goodhue         72,727         15,736         Scott         183,404         12,792           Hensotn         1,843,392         14,92	Cass	24,845	8,561	Olmsted	231,584	15,130
Clay         94,340         15,022         Pine         27,717         9,515           Clearwater         7,804         8,856         Pipestone         16,347         17,797           Cook         6,755         12,719         Polk         35,622         11,276           Cottonwood         17,047         14,990         Pope         16,386         14,923           Crow Wing         67,060         10,502         Ramsey         786,143         14,518           Dakota         562,328         13,446         Red Lake         3,471         8,660           Dodge         31,404         15,258         Redwood         21,313         13,902           Douglas         55,138         14,821         Renville         24,909         16,921           Faribault         25,263         18,180         Rice         147,265         22,393           Fillmore         34,167         16,357         Rock         15,603         16,576           Fereborn         55,867         18,301         Roseau         19,703         12,743           Grant         8,362         14,082         Sherburne         148,346         15,912           Hennepin         1,843,392         14,	Chippewa	22,051	18,361	Otter Tail	89,472	15,428
Clearwater         7,804         8,856         Pipestone         16,347         17,797           Cook         6,755         12,719         Polk         35,622         11,276           Cottonwood         17,047         14,990         Pope         16,386         14,923           Crow Wing         67,060         10,502         Ramsey         786,143         14,518           Dakota         562,328         13,446         Red Lake         3,471         8,660           Dodge         31,404         15,258         Redwood         21,313         13,902           Douglas         55,138         14,821         Revville         24,909         16,921           Faribault         25,263         18,180         Rice         147,265         22,393           Fillmore         34,167         16,357         Rock         15,603         16,576           Freeborn         55,867         18,301         Roseau         19,703         12,743           Goodhue         72,727         15,736         Scott         183,404         15,912           Hennepin         1,843,392         14,920         Sibley         20,294         13,609           Houston         18,953 <t< td=""><td>Chisago</td><td>71,034</td><td>12,980</td><td>Pennington</td><td>13,743</td><td>9,689</td></t<>	Chisago	71,034	12,980	Pennington	13,743	9,689
Cook         6,755         12,719         Polk         35,622         11,276           Cottonwood         17,047         14,990         Pope         16,386         14,923           Crow Wing         67,060         10,502         Ramsey         786,143         14,518           Dakota         562,328         13,446         Red Lake         3,471         8,660           Dodge         31,404         15,258         Redwood         21,313         13,902           Douglas         55,138         14,821         Renville         24,909         16,921           Faribault         25,263         18,180         Rice         147,265         22,393           Fillmore         34,167         16,337         Rock         15,603         16,576           Freeborn         55,867         18,301         Roseau         19,703         12,743           Goodhue         72,727         15,736         Scott         183,404         12,792           Grant         8,362         14,082         Sherburne         148,346         15,912           Hennepin         1,843,392         14,920         Sibley         20,294         13,609           Houston         18,953         1	Clay	94,340	15,022	Pine	27,717	9,515
Cottonwood         17,047         14,990         Pope         16,386         14,923           Crow Wing         67,060         10,502         Ramsey         786,143         14,518           Dakota         562,328         13,446         Red Lake         3,471         8,660           Dodge         31,404         15,258         Redwood         21,313         13,902           Douglas         55,138         14,821         Renville         24,909         16,921           Faribault         25,263         18,180         Rice         147,265         22,393           Fillmore         34,167         16,357         Rock         15,603         16,576           Freeborn         55,867         18,301         Roseau         19,703         12,743           Goodhue         72,727         15,736         Scott         183,404         12,792           Grant         8,362         14,082         Sherburne         148,346         15,912           Hennepin         1,843,332         14,920         Sibley         20,294         13,609           Houston         18,953         10,155         St. Louis         312,368         15,612           Hubbard         17,369	Clearwater	7,804	8,856	Pipestone	16,347	17,797
Crow Wing         67,060         10,502         Ramsey         786,143         14,518           Dakota         562,328         13,446         Red Lake         3,471         8,660           Dodge         31,404         15,258         Redwood         21,313         13,902           Douglas         55,138         14,821         Renville         24,909         16,921           Faribault         25,263         18,180         Rice         147,265         22,393           Fillmore         34,167         16,357         Rock         15,603         16,576           Freeborn         55,867         18,301         Roseau         19,703         12,743           Goodhue         72,727         15,736         Scott         183,404         12,792           Grant         8,362         14,082         Sherburne         148,346         15,912           Hennepin         1,843,392         14,920         Sibley         20,294         13,609           Houston         18,953         10,155         St. Louis         312,368         15,612           Hubbard         17,369         8,326         Stearns         228,763         14,588           Isanti         42,389	Cook	6,755	12,719	Polk	35,622	11,276
Dakota         562,328         13,446         Red Lake         3,471         8,660           Dodge         31,404         15,258         Redwood         21,313         13,902           Douglas         55,138         14,821         Renville         24,909         16,921           Faribault         25,263         18,180         Rice         147,265         22,393           Fillmore         34,167         16,357         Rock         15,603         16,576           Freeborn         55,867         18,301         Roseau         19,703         12,743           Goodhue         72,727         15,736         Scott         183,404         12,792           Grant         8,362         14,082         Sherburne         148,346         15,912           Hennepin         1,843,392         14,920         Sibley         20,294         13,609           Houston         18,953         10,155         St. Louis         312,368         15,612           Hubbard         17,369         8,326         Stearns         228,763         14,588           Isanti         42,389         10,876         Steele         53,952         14,710           Itasca         62,746	Cottonwood	17,047	14,990	Pope	16,386	14,923
Dodge         31,404         15,258         Redwood         21,313         13,902           Douglas         55,138         14,821         Renville         24,909         16,921           Faribault         25,263         18,180         Rice         147,265         22,393           Fillmore         34,167         16,357         Rock         15,603         16,576           Freeborn         55,867         18,301         Roseau         19,703         12,743           Goodhue         72,727         15,736         Scott         183,404         12,792           Grant         8,362         14,082         Sherburne         148,346         15,912           Hennepin         1,843,392         14,920         Sibley         20,294         13,609           Houston         18,953         10,155         St. Louis         312,368         15,612           Hubbard         17,369         8,326         Stearns         228,763         14,588           Isanti         42,389         10,876         Steele         53,952         14,710           Itasca         62,746         13,881         Stevens         17,337         17,720           Jackson         11,625	Crow Wing	67,060	10,502	Ramsey	786,143	14,518
Douglas         55,138         14,821         Renville         24,909         16,921           Faribault         25,263         18,180         Rice         147,265         22,393           Fillmore         34,167         16,357         Rock         15,603         16,576           Freeborn         55,867         18,301         Roseau         19,703         12,743           Goodhue         72,727         15,736         Scott         183,404         12,792           Grant         8,362         14,082         Sherburne         148,346         15,912           Hennepin         1,843,392         14,920         Sibley         20,294         13,609           Houston         18,953         10,155         St. Louis         312,368         15,612           Hubbard         17,369         8,326         Stearns         228,763         14,588           Isanti         42,389         10,876         Steele         53,952         14,710           Itasca         62,746         13,881         Stevens         17,337         17,720           Jackson         11,625         11,571         Swift         15,522         16,493           Kanabec         12,218	Dakota	562,328	13,446	Red Lake	3,471	8,660
Faribault         25,263         18,180         Rice         147,265         22,393           Fillmore         34,167         16,357         Rock         15,603         16,576           Freeborn         55,867         18,301         Roseau         19,703         12,743           Goodhue         72,727         15,736         Scott         183,404         12,792           Grant         8,362         14,082         Sherburne         148,346         15,912           Hennepin         1,843,392         14,920         Sibley         20,294         13,609           Houston         18,953         10,155         St. Louis         312,368         15,612           Hubbard         17,369         8,326         Stearns         228,763         14,588           Isanti         42,389         10,876         Steele         53,952         14,710           Itasca         62,746         13,881         Stevens         17,337         17,720           Jackson         11,625         11,571         Swift         15,522         16,493           Kanabec         12,218         7,634         Todd         27,437         11,226           Kandiyohi         71,075 <t< td=""><td>Dodge</td><td>31,404</td><td>15,258</td><td>Redwood</td><td>21,313</td><td>13,902</td></t<>	Dodge	31,404	15,258	Redwood	21,313	13,902
Fillmore         34,167         16,357         Rock         15,603         16,576           Freeborn         55,867         18,301         Roseau         19,703         12,743           Goodhue         72,727         15,736         Scott         183,404         12,792           Grant         8,362         14,082         Sherburne         148,346         15,912           Hennepin         1,843,392         14,920         Sibley         20,294         13,609           Houston         18,953         10,155         St. Louis         312,368         15,612           Hubbard         17,369         8,326         Stearns         228,763         14,588           Isanti         42,389         10,876         Steele         53,952         14,710           Itasca         62,746         13,881         Stevens         17,337         17,720           Jackson         11,625         11,571         Swift         15,522         16,493           Kanabec         12,218         7,634         Todd         27,437         11,226           Kandiyohi         71,075         16,662         Traverse         6,405         19,194           Kittson         7,586 <td< td=""><td>Douglas</td><td>55,138</td><td>14,821</td><td>Renville</td><td>24,909</td><td>16,921</td></td<>	Douglas	55,138	14,821	Renville	24,909	16,921
Freeborn         55,867         18,301         Roseau         19,703         12,743           Goodhue         72,727         15,736         Scott         183,404         12,792           Grant         8,362         14,082         Sherburne         148,346         15,912           Hennepin         1,843,392         14,920         Sibley         20,294         13,609           Houston         18,953         10,155         St. Louis         312,368         15,612           Hubbard         17,369         8,326         Stearns         228,763         14,588           Isanti         42,389         10,876         Steele         53,952         14,710           Itasca         62,746         13,881         Stevens         17,337         17,720           Jackson         11,625         11,571         Swift         15,522         16,493           Kanabec         12,218         7,634         Todd         27,437         11,226           Kandiyohi         71,075         16,662         Traverse         6,405         19,194           Kittson         7,586         17,491         Wabasha         40,216         18,705           Koochiching         16,426	Faribault	25,263	18,180	Rice	147,265	22,393
Goodhue         72,727         15,736         Scott         183,404         12,792           Grant         8,362         14,082         Sherburne         148,346         15,912           Hennepin         1,843,392         14,920         Sibley         20,294         13,609           Houston         18,953         10,155         St. Louis         312,368         15,612           Hubbard         17,369         8,326         Stearns         228,763         14,588           Isanti         42,389         10,876         Steele         53,952         14,710           Itasca         62,746         13,881         Stevens         17,337         17,720           Jackson         11,625         11,571         Swift         15,522         16,493           Kandiyohi         71,075         16,662         Traverse         6,405         19,194           Kittson         7,586         17,491         Wabasha         40,216         18,705           Kochiching         16,426         12,991         Wadena         26,749         19,602           Lac qui Parle         11,037         16,296         Waseca         28,427         15,114           Lake         16,555	Fillmore	34,167	16,357	Rock	15,603	16,576
Grant         8,362         14,082         Sherburne         148,346         15,912           Hennepin         1,843,392         14,920         Sibley         20,294         13,609           Houston         18,953         10,155         St. Louis         312,368         15,612           Hubbard         17,369         8,326         Stearns         228,763         14,588           Isanti         42,389         10,876         Steele         53,952         14,710           Itasca         62,746         13,881         Stevens         17,337         17,720           Jackson         11,625         11,571         Swift         15,522         16,493           Kanabec         12,218         7,634         Todd         27,437         11,226           Kandiyohi         71,075         16,662         Traverse         6,405         19,194           Kittson         7,586         17,491         Wabasha         40,216         18,705           Kochiching         16,426         12,991         Wadena         26,749         19,602           Lac qui Parle         11,037         16,296         Waseca         28,427         15,114           Lake         16,555	Freeborn	55,867	18,301	Roseau	19,703	12,743
Hennepin         1,843,392         14,920         Sibley         20,294         13,609           Houston         18,953         10,155         St. Louis         312,368         15,612           Hubbard         17,369         8,326         Stearns         228,763         14,588           Isanti         42,389         10,876         Steele         53,952         14,710           Itasca         62,746         13,881         Stevens         17,337         17,720           Jackson         11,625         11,571         Swift         15,522         16,493           Kanabec         12,218         7,634         Todd         27,437         11,226           Kandiyohi         71,075         16,662         Traverse         6,405         19,194           Kittson         7,586         17,491         Wabasha         40,216         18,705           Koochiching         16,426         12,991         Wadena         26,749         19,602           Lac qui Parle         11,037         16,296         Waseca         28,427         15,114           Lake         16,555         15,664         Washington         370,818         14,638           Lake of the Woods         4	Goodhue	72,727	15,736	Scott	183,404	12,792
Houston         18,953         10,155         St. Louis         312,368         15,612           Hubbard         17,369         8,326         Stearns         228,763         14,588           Isanti         42,389         10,876         Steele         53,952         14,710           Itasca         62,746         13,881         Stevens         17,337         17,720           Jackson         11,625         11,571         Swift         15,522         16,493           Kanabec         12,218         7,634         Todd         27,437         11,226           Kandiyohi         71,075         16,662         Traverse         6,405         19,194           Kittson         7,586         17,491         Wabasha         40,216         18,705           Koochiching         16,426         12,991         Wadena         26,749         19,602           Lac qui Parle         11,037         16,296         Waseca         28,427         15,114           Lake         16,555         15,664         Washington         370,818         14,638           Lake of the Woods         4,681         12,289         Watonwan         16,866         15,370           Le Sueur         36,	Grant	8,362	14,082	Sherburne	148,346	15,912
Hubbard         17,369         8,326         Stearns         228,763         14,588           Isanti         42,389         10,876         Steele         53,952         14,710           Itasca         62,746         13,881         Stevens         17,337         17,720           Jackson         11,625         11,571         Swift         15,522         16,493           Kanabec         12,218         7,634         Todd         27,437         11,226           Kandiyohi         71,075         16,662         Traverse         6,405         19,194           Kittson         7,586         17,491         Wabasha         40,216         18,705           Koochiching         16,426         12,991         Wadena         26,749         19,602           Lac qui Parle         11,037         16,296         Waseca         28,427         15,114           Lake         16,555         15,664         Washington         370,818         14,638           Lake of the Woods         4,681         12,289         Watonwan         16,866         15,370           Le Sueur         36,037         12,878         Wilkin         6,481         10,218           Lincoln         9,031 <td>Hennepin</td> <td>1,843,392</td> <td>14,920</td> <td>Sibley</td> <td>20,294</td> <td>13,609</td>	Hennepin	1,843,392	14,920	Sibley	20,294	13,609
Isanti         42,389         10,876         Steele         53,952         14,710           Itasca         62,746         13,881         Stevens         17,337         17,720           Jackson         11,625         11,571         Swift         15,522         16,493           Kanabec         12,218         7,634         Todd         27,437         11,226           Kandiyohi         71,075         16,662         Traverse         6,405         19,194           Kittson         7,586         17,491         Wabasha         40,216         18,705           Koochiching         16,426         12,991         Wadena         26,749         19,602           Lac qui Parle         11,037         16,296         Waseca         28,427         15,114           Lake         16,555         15,664         Washington         370,818         14,638           Lake of the Woods         4,681         12,289         Watonwan         16,866         15,370           Le Sueur         36,037         12,878         Wilkin         6,481         10,218           Lincoln         9,031         15,824         Winona         93,999         18,487           Lyon         38,078	Houston	18,953	10,155	St. Louis	312,368	15,612
Itasca         62,746         13,881         Stevens         17,337         17,720           Jackson         11,625         11,571         Swift         15,522         16,493           Kanabec         12,218         7,634         Todd         27,437         11,226           Kandiyohi         71,075         16,662         Traverse         6,405         19,194           Kittson         7,586         17,491         Wabasha         40,216         18,705           Koochiching         16,426         12,991         Wadena         26,749         19,602           Lac qui Parle         11,037         16,296         Waseca         28,427         15,114           Lake         16,555         15,664         Washington         370,818         14,638           Lake of the Woods         4,681         12,289         Watonwan         16,866         15,370           Le Sueur         36,037         12,878         Wilkin         6,481         10,218           Lincoln         9,031         15,824         Winona         93,999         18,487           Lyon         38,078         14,737         Wright         153,023         11,528           Mahnomen         5,416	Hubbard	17,369	8,326	Stearns	228,763	14,588
Jackson         11,625         11,571         Swift         15,522         16,493           Kanabec         12,218         7,634         Todd         27,437         11,226           Kandiyohi         71,075         16,662         Traverse         6,405         19,194           Kittson         7,586         17,491         Wabasha         40,216         18,705           Koochiching         16,426         12,991         Wadena         26,749         19,602           Lac qui Parle         11,037         16,296         Waseca         28,427         15,114           Lake         16,555         15,664         Washington         370,818         14,638           Lake of the Woods         4,681         12,289         Watonwan         16,866         15,370           Le Sueur         36,037         12,878         Wilkin         6,481         10,218           Lincoln         9,031         15,824         Winona         93,999         18,487           Lyon         38,078         14,737         Wright         153,023         11,528           Mahnomen         5,416         9,837         Yellow Medicine         16,106         16,321           Marshall         8,	Isanti	42,389	10,876	Steele	53,952	14,710
Kanabec         12,218         7,634         Todd         27,437         11,226           Kandiyohi         71,075         16,662         Traverse         6,405         19,194           Kittson         7,586         17,491         Wabasha         40,216         18,705           Koochiching         16,426         12,991         Wadena         26,749         19,602           Lac qui Parle         11,037         16,296         Waseca         28,427         15,114           Lake         16,555         15,664         Washington         370,818         14,638           Lake of the Woods         4,681         12,289         Watonwan         16,866         15,370           Le Sueur         36,037         12,878         Wilkin         6,481         10,218           Lincoln         9,031         15,824         Winona         93,999         18,487           Lyon         38,078         14,737         Yellow Medicine         16,106         16,321           Marshall         8,883         9,458         Unknown/missing         387,199	Itasca	62,746	13,881	Stevens	17,337	17,720
Kandiyohi         71,075         16,662         Traverse         6,405         19,194           Kittson         7,586         17,491         Wabasha         40,216         18,705           Koochiching         16,426         12,991         Wadena         26,749         19,602           Lac qui Parle         11,037         16,296         Waseca         28,427         15,114           Lake         16,555         15,664         Washington         370,818         14,638           Lake of the Woods         4,681         12,289         Watonwan         16,866         15,370           Le Sueur         36,037         12,878         Wilkin         6,481         10,218           Lincoln         9,031         15,824         Winona         93,999         18,487           Lyon         38,078         14,737         Yellow Medicine         16,106         16,321           Marshall         8,883         9,458         Unknown/missing         387,199	Jackson	11,625	11,571	Swift	15,522	16,493
Kittson         7,586         17,491         Wabasha         40,216         18,705           Koochiching         16,426         12,991         Wadena         26,749         19,602           Lac qui Parle         11,037         16,296         Waseca         28,427         15,114           Lake         16,555         15,664         Washington         370,818         14,638           Lake of the Woods         4,681         12,289         Watonwan         16,866         15,370           Le Sueur         36,037         12,878         Wilkin         6,481         10,218           Lincoln         9,031         15,824         Winona         93,999         18,487           Lyon         38,078         14,737         Wright         153,023         11,528           Mahnomen         5,416         9,837         Yellow Medicine         16,106         16,321           Marshall         8,883         9,458         Unknown/missing         387,199	Kanabec	12,218	7,634	Todd	27,437	11,226
Koochiching         16,426         12,991         Wadena         26,749         19,602           Lac qui Parle         11,037         16,296         Waseca         28,427         15,114           Lake         16,555         15,664         Washington         370,818         14,638           Lake of the Woods         4,681         12,289         Watonwan         16,866         15,370           Le Sueur         36,037         12,878         Wilkin         6,481         10,218           Lincoln         9,031         15,824         Winona         93,999         18,487           Lyon         38,078         14,737         Wright         153,023         11,528           Mahnomen         5,416         9,837         Yellow Medicine         16,106         16,321           Marshall         8,883         9,458         Unknown/missing         387,199	Kandiyohi	71,075	16,662	Traverse	6,405	19,194
Lac qui Parle         11,037         16,296         Waseca         28,427         15,114           Lake         16,555         15,664         Washington         370,818         14,638           Lake of the Woods         4,681         12,289         Watonwan         16,866         15,370           Le Sueur         36,037         12,878         Wilkin         6,481         10,218           Lincoln         9,031         15,824         Winona         93,999         18,487           Lyon         38,078         14,737         Wright         153,023         11,528           Mahnomen         5,416         9,837         Yellow Medicine         16,106         16,321           Marshall         8,883         9,458         Unknown/missing         387,199	Kittson	7,586	17,491	Wabasha	40,216	18,705
Lake         16,555         15,664         Washington         370,818         14,638           Lake of the Woods         4,681         12,289         Watonwan         16,866         15,370           Le Sueur         36,037         12,878         Wilkin         6,481         10,218           Lincoln         9,031         15,824         Winona         93,999         18,487           Lyon         38,078         14,737         Wright         153,023         11,528           Mahnomen         5,416         9,837         Yellow Medicine         16,106         16,321           Marshall         8,883         9,458         Unknown/missing         387,199	Koochiching	16,426	12,991	Wadena	26,749	19,602
Lake of the Woods         4,681         12,289         Watonwan         16,866         15,370           Le Sueur         36,037         12,878         Wilkin         6,481         10,218           Lincoln         9,031         15,824         Winona         93,999         18,487           Lyon         38,078         14,737         Wright         153,023         11,528           Mahnomen         5,416         9,837         Yellow Medicine         16,106         16,321           Marshall         8,883         9,458         Unknown/missing         387,199	Lac qui Parle	11,037	16,296	Waseca	28,427	15,114
Le Sueur         36,037         12,878         Wilkin         6,481         10,218           Lincoln         9,031         15,824         Winona         93,999         18,487           Lyon         38,078         14,737         Wright         153,023         11,528           Mahnomen         5,416         9,837         Yellow Medicine         16,106         16,321           Marshall         8,883         9,458         Unknown/missing         387,199	Lake	16,555	15,664	Washington	370,818	14,638
Lincoln         9,031         15,824         Winona         93,999         18,487           Lyon         38,078         14,737         Wright         153,023         11,528           Mahnomen         5,416         9,837         Yellow Medicine         16,106         16,321           Marshall         8,883         9,458         Unknown/missing         387,199	Lake of the Woods	4,681	12,289	Watonwan	16,866	15,370
Lyon         38,078         14,737         Wright         153,023         11,528           Mahnomen         5,416         9,837         Yellow Medicine         16,106         16,321           Marshall         8,883         9,458         Unknown/missing         387,199	Le Sueur	36,037	12,878	Wilkin	6,481	10,218
Mahnomen         5,416         9,837         Yellow Medicine         16,106         16,321           Marshall         8,883         9,458         Unknown/missing         387,199	Lincoln	9,031	15,824	Winona	93,999	18,487
Marshall 8,883 9,458 Unknown/missing 387,199	Lyon	38,078	14,737	Wright	153,023	11,528
	Mahnomen	5,416	9,837	Yellow Medicine	16,106	16,321
. (4 .1 : 1		8,883	9,458	Unknown/missing	387,199	

#### Percent of Tests Positive by County of Residence

6.5%
% positive statewide (cumulative)

Positive number of tests and positivity calculations include only tests reported by labs that report both positive and negative results. Percent positive is the percent of positive tests from the total number of tests by county of residence. Numbers include both PCR and antigen tests.



		% positive statewide (cumulative)		
County	% Positive	County	% Positive	
Aitkin	5.2%	Martin	6.4%	
Anoka	8.5%	McLeod	6.9%	
Becker	5.0%	Meeker	7.8%	
Beltrami	6.9%	Mille Lacs	7.8%	
Benton	8.0%	Morrison	7.4%	
Big Stone	4.4%	Mower	6.4%	
Blue Earth	6.0%	Murray	7.6%	
Brown	6.0%	Nicollet	5.7%	
Carlton	4.5%	Nobles	14.8%	
Carver	7.5%	Norman	3.7%	
Cass	7.0%	Olmsted	5.3%	
Chippewa	6.5%	Otter Tail	5.5%	
Chisago	7.1%	Pennington	8.1%	
Clay	6.7%	Pine	5.6%	
Clearwater	8.6%	Pipestone	6.4%	
Cook	2.4%	Polk	5.6%	
Cottonwood	8.7%	Pope	5.6%	
Crow Wing	4.9%	Ramsey	6.3%	
Dakota	7.5%	Red Lake	8.4%	
Dodge	5.1%	Redwood	6.9%	
Douglas	7.7%	Renville	6.4%	
Faribault	5.7%	Rice	4.9%	
Fillmore	4.4%	Rock	6.8%	
Freeborn	5.7%	Roseau	10.0%	
Goodhue	5.8%	Scott	8.0%	
Grant	5.9%	Sherburne	7.4%	
Hennepin	6.4%	Sibley	6.4%	
Houston	6.5%	St. Louis	4.7%	
Hubbard	6.0%	Stearns	8.6%	
Isanti	7.6%	Steele	6.3%	
Itasca	5.2%	Stevens	4.5%	
Jackson	9.3%	Swift	6.6%	
Kanabec	7.3%	Todd	8.8%	
Kandiyohi	8.7%	Traverse	4.9%	
Kittson	5.7%	Wabasha	5.0%	
Koochiching	4.0%	Wadena	5.7%	
Lac qui Parle	6.2%	Waseca	6.5%	
Lake	4.7%	Washington	6.9%	
Lake of the Woods	5.9%	Watonwan	6.8%	
Le Sueur	6.9%	Wilkin	8.7%	
Lincoln	5.7%	Winona	4.5%	
Lyon	9.0%	Wright	8.5%	
Mahnomen	6.4%	Yellow Medicine	6.4%	
Marshall	8.9%	Unknown/missing	2.9%	

#### Weekly Percent of Tests Positive by County of Residence

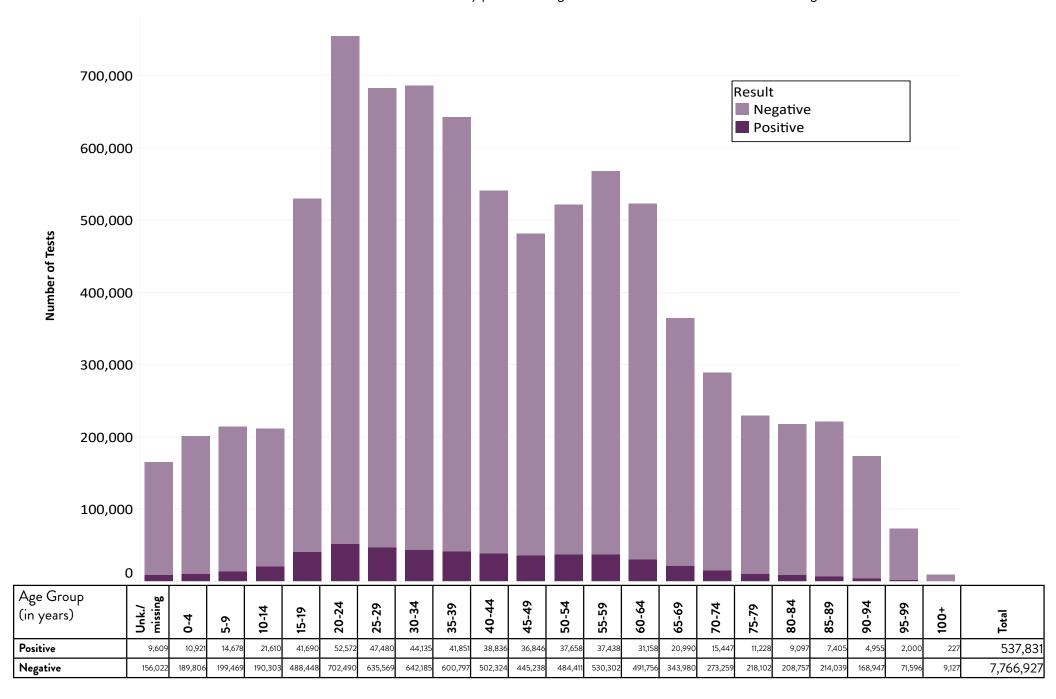
Percent of positive tests by county of residence in Minnesota by week of specimen collection. Only tests reported by laboratories reporting both positive and negative results are included in positivity calculations. Percent positive is the percent of positive tests from the total number of tests by county of residence. Numbers include both PCR and antigen tests.



Downloadable CSV file of current data for these maps is provided at: Minnesota COVID-19 Weekly Report (https://www.health.state.mn.us/diseases/coronavirus/stats/index.html)

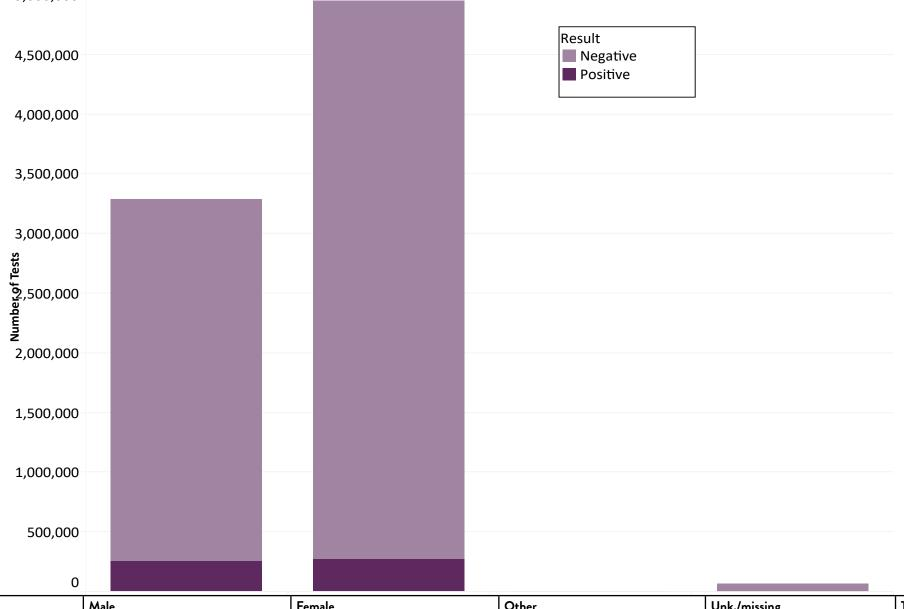
#### Testing Demographics: Age

Number of positive and negative tests by age group. Only tests reported by laboratories reporting both positive and negative results are included in positivity calculations, inconclusive test results are not included (inconclusive test results are those that are not clearly positive or negative). Numbers include both PCR and antigen tests.



#### Testing Demographics: Gender

Number of positive and negative tests by gender. Only tests reported by laboratories reporting both positive and negative results are included in positivity calculations, inconclusive test results are not included (inconclusive test results are those that are not clearly positive or negative). Numbers include both PCR and antigen tests.

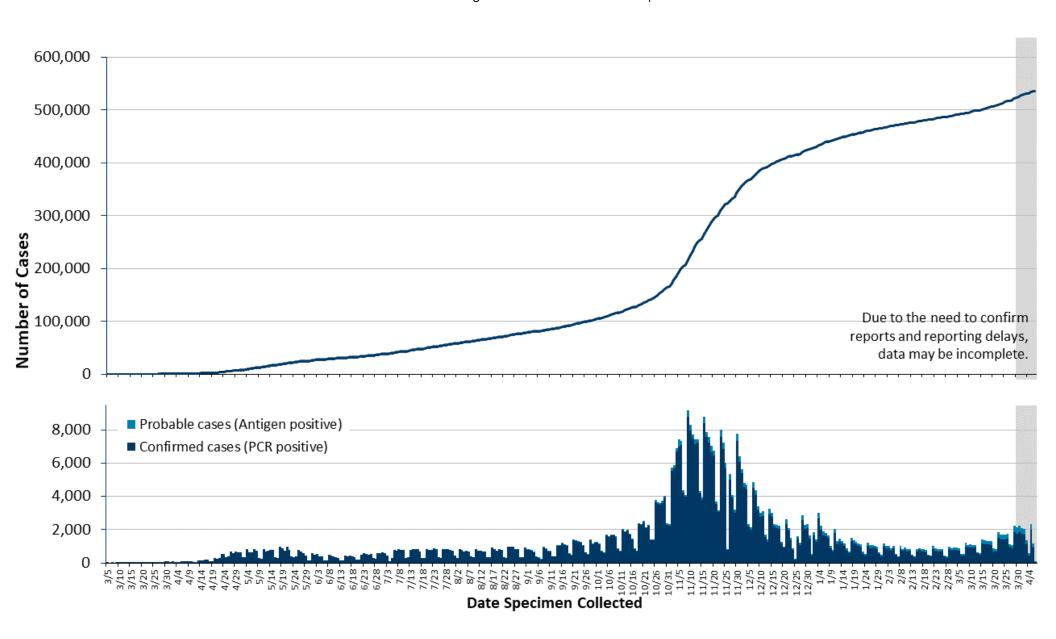


Gender	Male	Female	Other	Unk./missing	Total
Positive	261,690	274,043	12	2,086	537,831
Negative	3,024,739	4,677,762	28	64,398	7,766,927

#### Positive COVID-19 Cases



Cases are individual people who live in Minnesota that tested positive for COVID-19. Cases are represented by the initial date of positive specimen collection. Positive PCR test results are considered confirmed cases. Positive antigen test results are considered probable cases.



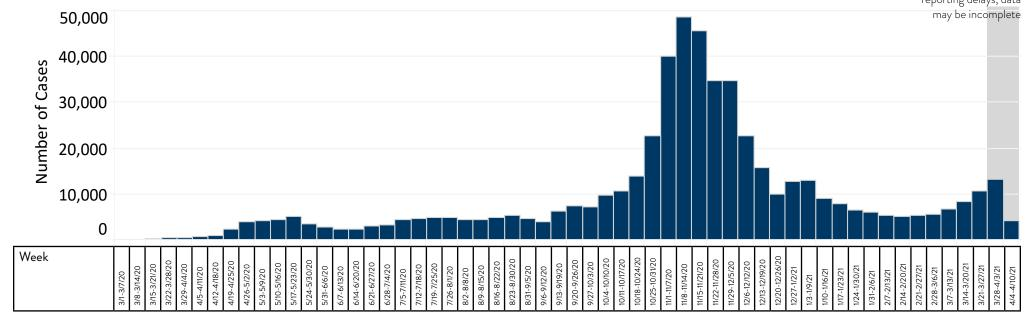
■ Tables of current data: Minnesota Situation Update for Coronavirus Disease 2019 (COVID-19) (https://www.health.state.mn.us/diseases/coronavirus/situation.html)

#### New Cases by Week, 7-Day Average

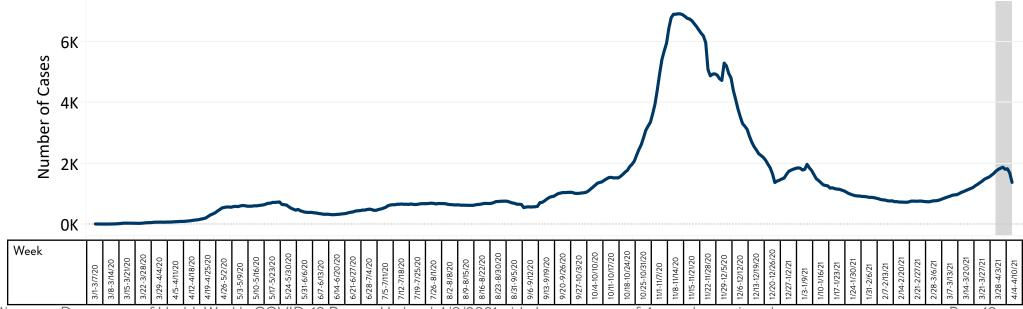
Cases by week of specimen collection date, and 7-day moving average of new cases. Numbers include confirmed and probable cases.



Due to the need to confirm reports and reporting delays, data

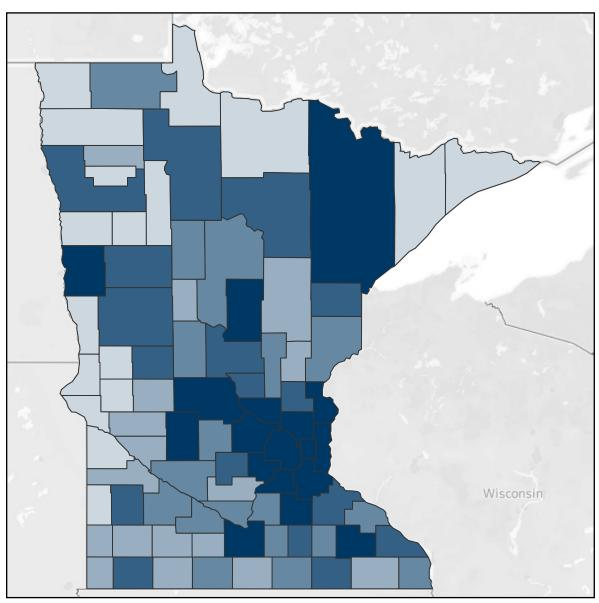


#### Seven Day Moving Average of New Cases



# Cases by County of Residence Cumulative number of positive cases by county of residence, patients no longer needing isolation.

Cumulative number of positive cases by county of residence, patients no longer needing isolation. Patients no longer needing isolation represents individuals with COVID-19 who no longer need to self-isolate. MDH does not track cases over time to determine whether they have fully recovered. Numbers include confirmed and probable cases.



- Up to date data for this chart is provided in the Minnesota Situation Update for Coronavirus Disease 2019 (COVID-19) (https://www.health.state.mn.us/diseases/coronavirus/situation.html)
- Confirmed cases by USPS zip code of residence is available as a downloadable CSV file at: Minnesota COVID-19
  Weekly Report (https://www.health.state.mn.us/diseases/coronavirus/stats/index.html)

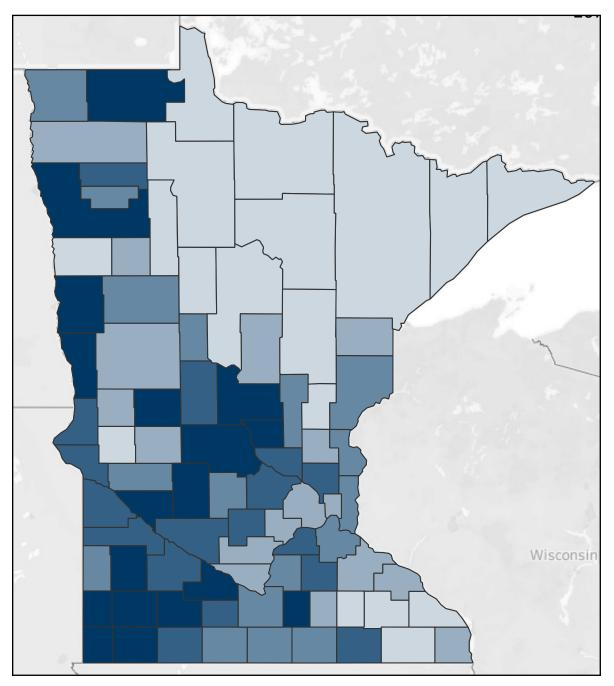
#### 535,182 Total Positive Cases (cumulative)

510,959
No Longer Needing Isolation (cumulative)

County	Cases	Cases no longer needing isolation	County	Cases	Cases no longer needing isolation
Aitkin	1,251	1,179	Martin	2,078	1,993
Anoka	36,822	35,010	McLeod	3,755	3,580
Becker	3,387	3,226	Meeker	2,245	2,148
Beltrami	3,636	3,484	Mille Lacs	2,660	2,475
Benton	5,133	4,818	Morrison	3,782	3,575
Big Stone	554	539	Mower	4,442	4,322
Blue Earth	6,726	6,464	Murray	1,005	969
Brown	2,866	2,705	Nicollet	2,949	2,779
Carlton	3,196	3,077	Nobles	3,951	3,866
Carver	9,296	8,775	Norman	508	485
Cass	2,382	2,281	Olmsted	12,512	12,219
Chippewa	1,434	1,383	Otter Tail	5,272	5,053
Chisago	5,324	5,159	Pennington	1,484	1,456
Clay	7,598	7,217	Pine	3,030	2,944
Clearwater	750	724	Pipestone	1,065	1,024
Cook	142	138	Polk	3,571	3,455
Cottonwood	1,508	1,426	Pope	977	928
Crow Wing	5,823	5,431	Ramsey	46,218	44,226
Dakota	40,740	38,779	Red Lake	376	367
Dodge	1,671	1,607	Redwood	1,617	1,514
Douglas	4,286	4,065	Renville	1,651	1,570
Faribault	1,410	1,354	Rice	7,329	7,016
Fillmore	1,499	1,468	Rock	1,204	1,173
Freeborn	3,160	3,033	Roseau	1,916	1,862
Goodhue	4,261	4,080	Scott	15,294	14,573
Grant	532	507	Sherburne	10,029	9,410
Hennepin	111,536	106,021	Sibley	1,316	1,253
Houston	1,617	1,598	St. Louis	16,190	15,473
Hubbard	1,664	1,595	Stearns	20,346	19,602
Isanti	3,535	3,278	Steele	3,434	3,310
Itasca	3,529	3,362	Stevens	785	765
Jackson	1,116	1,011	Swift	963	921
Kanabec	1,229	1,168	Todd	2,634	2,564
Kandiyohi	6,151	5,955	Traverse	358	339
Kittson	432	403	Wabasha	1,974	1,942
Koochiching	730	669	Wadena	1,390	1,347
Lac qui Parle	728	695	Waseca	2,248	2,179
Lake	774	744	Washington	24,005	23,020
Lake of the Woods	286	251	Watonwan	1,238	1,209
Le Sueur	2,625	2,505	Wilkin	751	717
Lincoln	550	533	Winona	4,337	4,249
Lyon	3,386	3,240	Wright	14,144	13,381
Mahnomen	487	460	Yellow Medicine	1,075	1,017
Marshall	834	804	Unknown/missing	478	468

#### Cumulative Case Rate by County of Residence

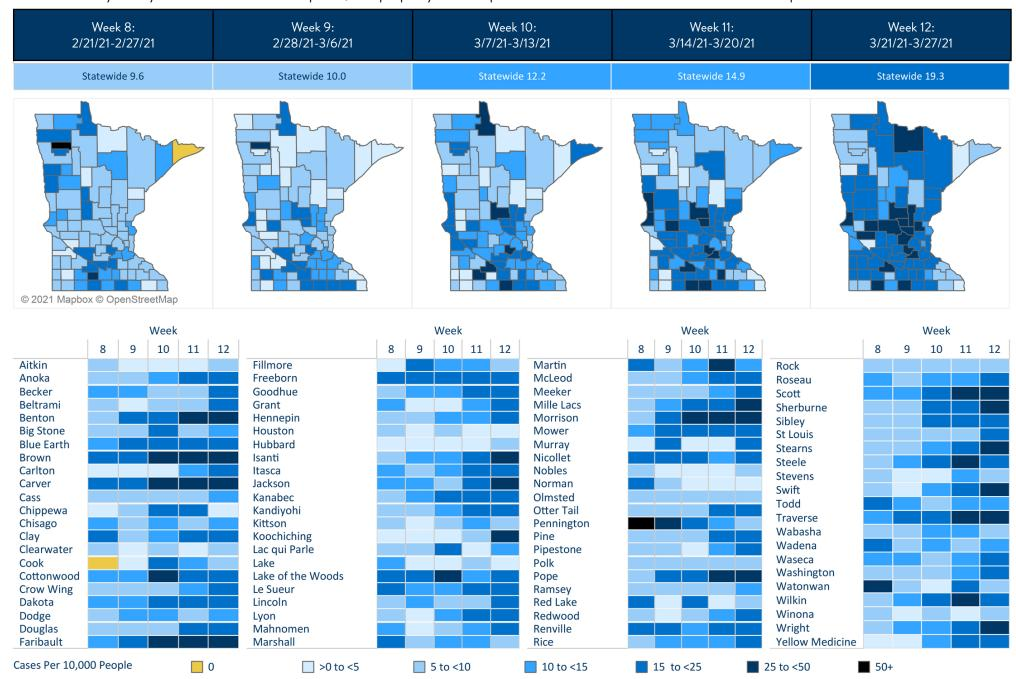
Cumulative number of cases by county of residence per 10,000 people. Numbers include confirmed and probable cases.



cases			per 10,000 people
County	Cumulative Rate	County	Cumulative Rate
Aitkin	790	Martin	1,041
Anoka	1,060	McLeod	1,048
Becker	1,003	Meeker	973
Beltrami	788	Mille Lacs	1,034
Benton	1,290	Morrison	1,148
Big Stone	1,104	Mower	1,122
Blue Earth	1,014	Murray	1,203
Brown	1,137	Nicollet	873
Carlton	899	Nobles	1,809
Carver	926	Norman	775
Cass	821	Olmsted	817
Chippewa	1,194	Otter Tail	909
Chisago	973	Pennington	1,046
Clay	1,210	Pine	1,040
Clearwater	851	Pipestone	1,159
Cook	267	Polk	1,130
Cottonwood	1,326	Pope	890
Crow Wing	912	Ramsey	854
Dakota	974	Red Lake	938
Dodge	812	Redwood	1,055
Douglas	1,152	Renville	1,122
Faribault	1,015	Rice	1,114
Fillmore	718	Rock	1,279
Freeborn	1,035	Roseau	1,239
Goodhue	922	Scott	1,067
Grant	896	Sherburne	1,076
Hennepin	903	Sibley	883
Houston	866	St. Louis	809
Hubbard	798	Stearns	1,297
Isanti	907	Steele	936
İtasca	781	Stevens	802
Jackson	1,111	Swift	1,023
Kanabec	768	Todd	1,078
Kandiyohi	1,442	Traverse	1,073
Kittson	996	Wabasha	918
Koochiching	577	Wadena	1,019
Lac qui Parle	1,075	Waseca	1,195
Lake	732	Washington	948
Lake of the Woods	751	Watonwan	1,128
Le Sueur	938	Wilkin	1,184
Lincoln	964	Winona	853
Lyon	1,310	Wright	1,066
Mahnomen	884	Yellow Medicine	1,089
Marshall	888		
e previous (	day		Page 14

#### Weekly Case Rate by County of Residence

Number of cases by county of residence in Minnesota per 10,000 people by week of specimen collection. Numbers include confirmed and probable cases.



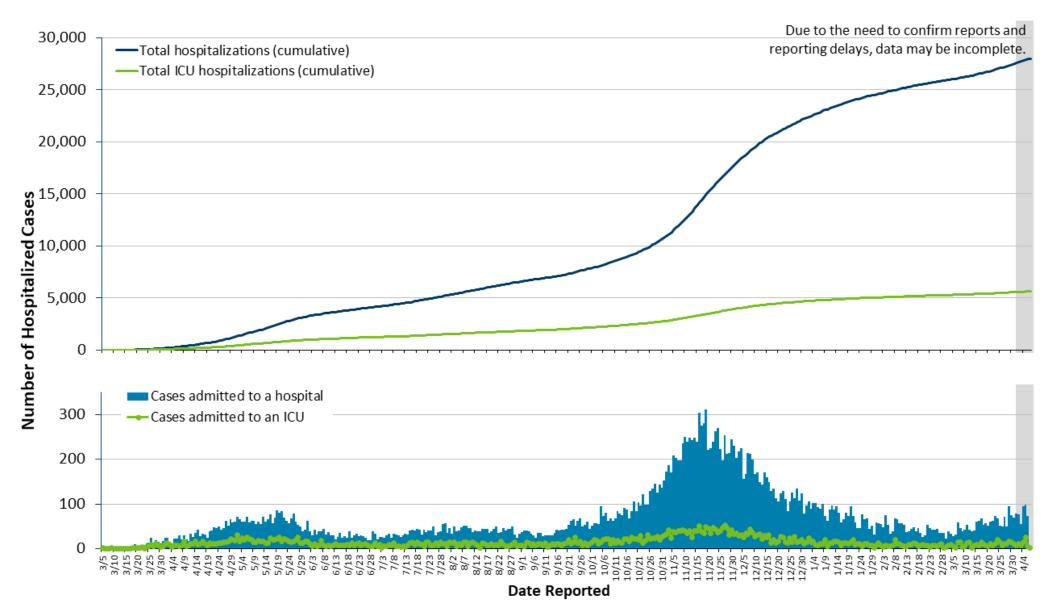
Downloadable CSV file of current data for these maps is provided at: Minnesota COVID-19 Weekly Report (https://www.health.state.mn.us/diseases/coronavirus/stats/index.html)

## Hospitalizations, ICU Hospitalizations

27,986
Total Hospitalizations
(cumulative)

5,732
Total ICU Hospitalizations
(cumulative)

Hospitalization data show how many people required admission to a hospital and ICU. Admissions include all Minnesota cases regardless of location of hospitalization. Cases in residents of other states hospitalized in Minnesota are not included. Numbers include confirmed and probable cases.

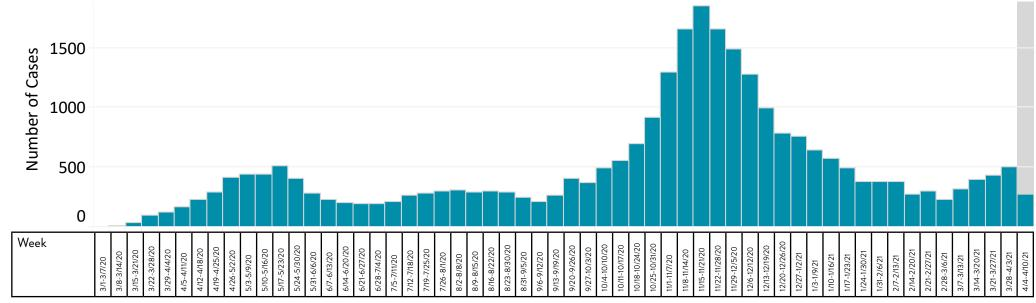


<sup>■</sup> Tables of current data: Minnesota Situation Update for Coronavirus Disease 2019 (COVID-19) (https://www.health.state.mn.us/diseases/coronavirus/situation.html)

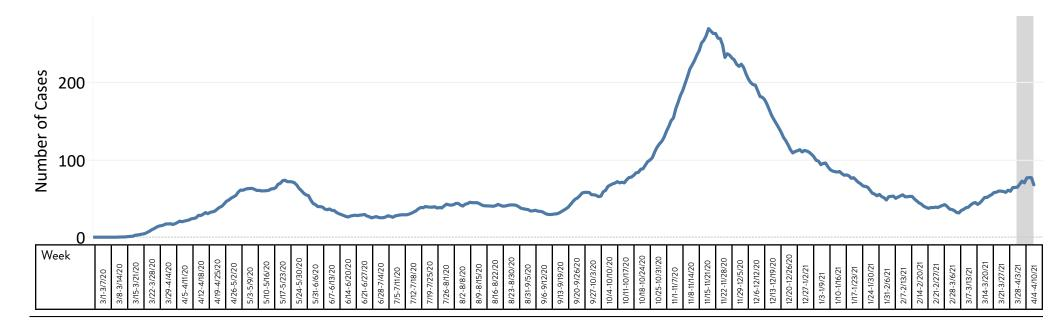
#### Hospitalizations by Week, 7-Day Average

Cases by week of initial hospitalization, and 7-day moving average of new hospitalizations. Numbers include confirmed and probable cases.





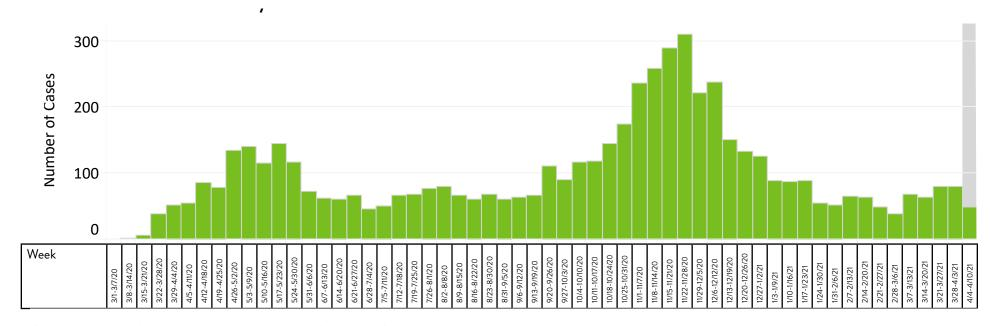
#### Seven Day Moving Average of New Hospitalizations



#### ICU Hospitalizations by Week, 7-Day Average

Cases by week of ICU hospital admission, and 7-day moving average of new ICU hospitalizations. Numbers include confirmed and probable cases.

#### New ICU Hospitalizations by Week of First ICU Hospital Admission



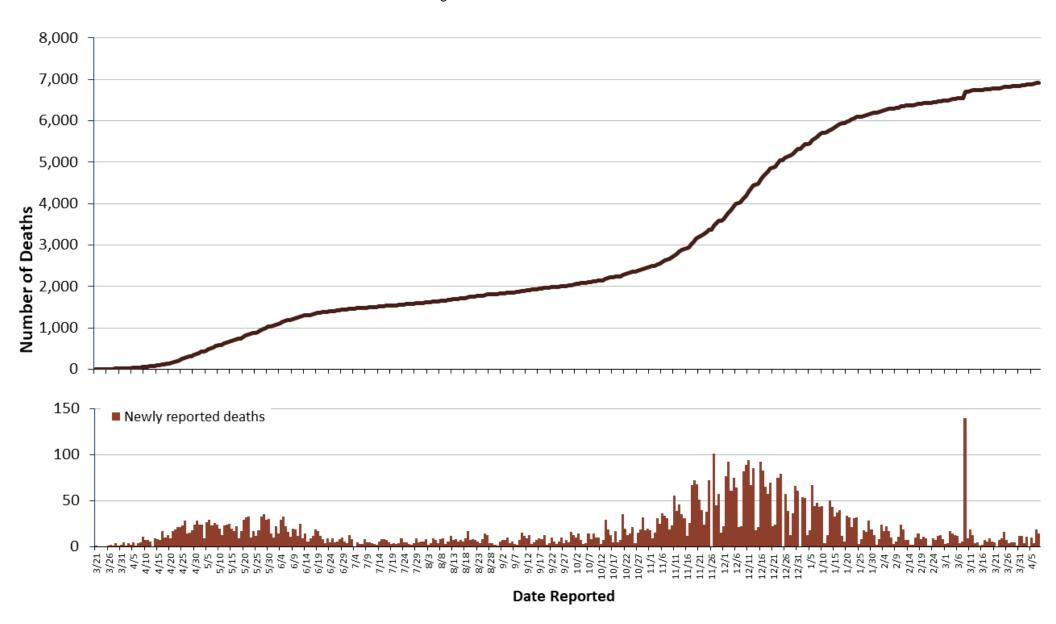
#### Seven Day, Moving Average of New ICU Hospitalizations



#### **COVID-19 Deaths**

6,922
Total Deaths
(cumulative)

Total deaths (also known as total deaths with laboratory testing) are deaths due to COVID-19 with a positive PCR test (confirmed case) or antigen test (probable case) for SARS-CoV-2, and either COVID-19 is listed on the death certificate or clinical history/autopsy findings that provide evidence that the death is related to COVID-19 without an alternative cause (i.e. drowning, homicide, trauma, etc.).

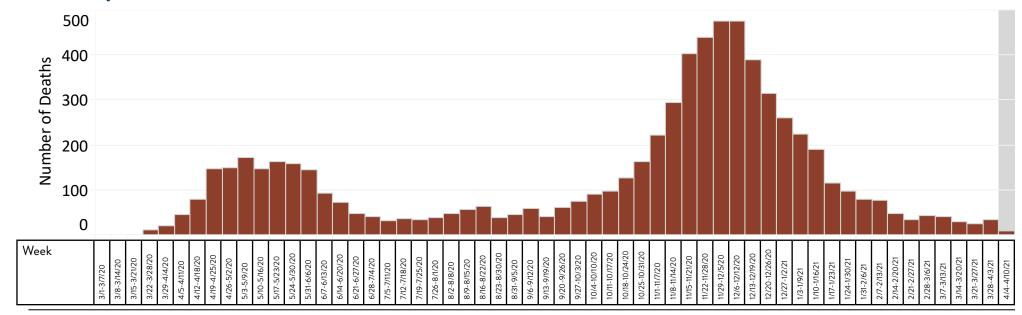


<sup>■</sup> Tables of current data and more information about total deaths (also known as total deaths with laboratory testing) and non-laboratory-confirmed deaths: Minnesota Situation Update for Coronavirus Disease 2019 (COVID-19) (https://www.health.state.mn.us/diseases/coronavirus/situation.html)

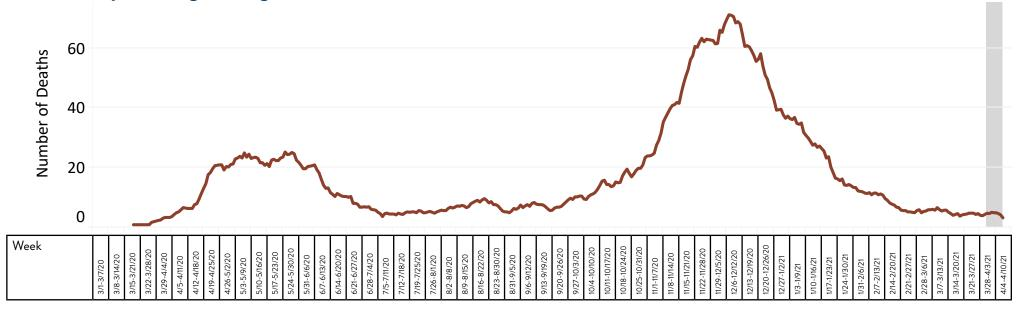
#### Deaths by Week, 7-Day Average

Cases by week of death, and 7-day moving average of deaths. Numbers include confirmed and probable cases.

#### Deaths by Week of Death

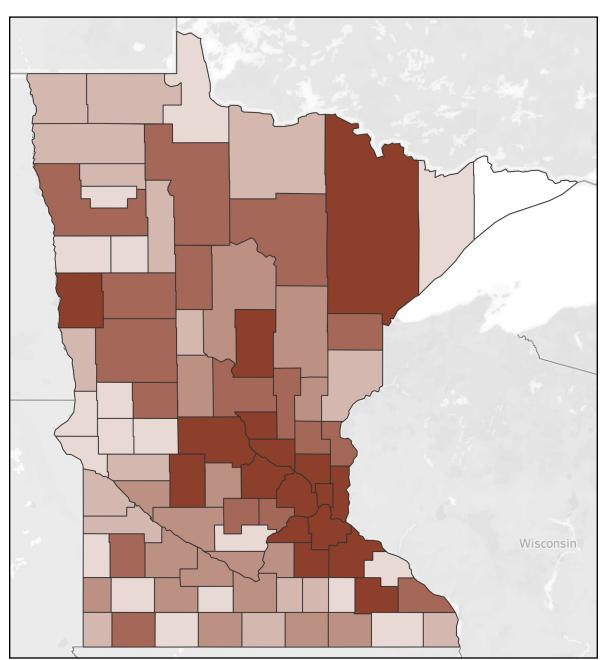






## Deaths by County of Residence

Cumulative number of deaths by county of residence. Numbers include confirmed and probable cases.



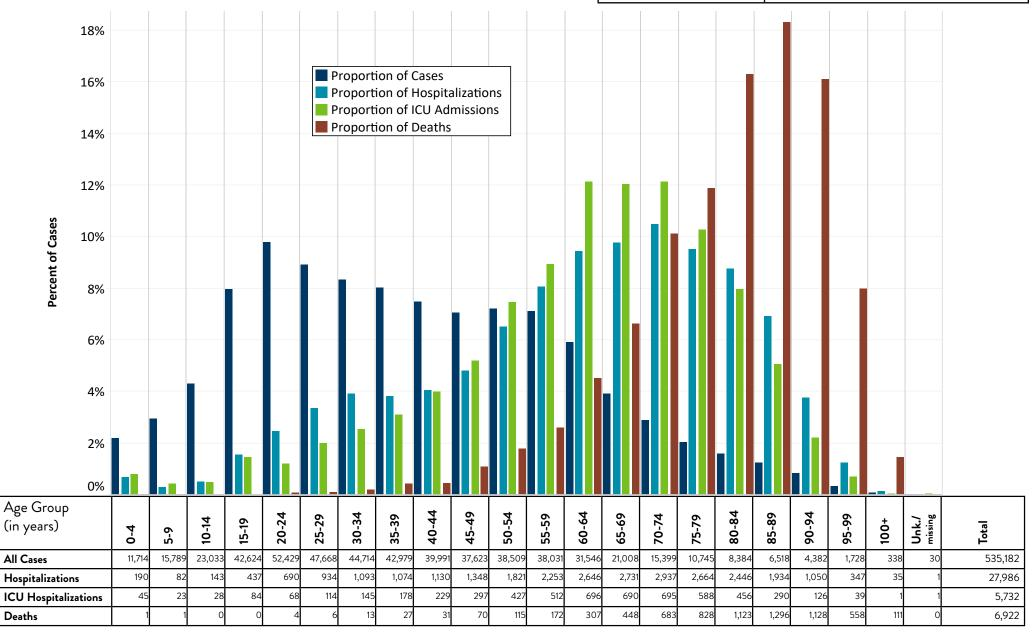
■ Up to date data for this chart is provided in the Minnesota Situation Update for Coronavirus Disease 2019 (COVID-19) (https://www.health.state.mn.us/diseases/coronavirus/situation.html)

		Total I	Deaths (cumulative)
County	Deaths	County	Deaths
Aitkin	36	Martin	29
Anoka	411	McLeod	54
Becker	48	Meeker	37
Beltrami	57	Mille Lacs	47
Benton	96	Morrison	57
Big Stone	4	Mower	32
Blue Earth	40	Murray	9
Brown	39	Nicollet	42
Carlton	52	Nobles	47
Carver	42	Norman	9
Cass	26	Olmsted	95
Chippewa	36	Otter Tail	73
Chisago	48	Pennington	18
Clay	89	Pine	21
Clearwater	14	Pipestone	25
Cook	0	Polk	66
Cottonwood	20	Pope	6
Crow Wing	86	Ramsey	845
Dakota	413	Red Lake	6
Dodge	4	Redwood	35
Douglas	70	Renville	43
Faribault	19	Rice	100
Fillmore	9	Rock	18
Freeborn	28	Roseau	18
Goodhue	70	Scott	115
Grant	8	Sherburne	78
Hennepin	1,664	Sibley	10
Houston	14	St. Louis	293
Hubbard	41	Stearns	213
Isanti	59	Steele	14
Itasca	51	Stevens	10
Jackson	10	Swift	18
Kanabec	21	Todd	30
Kandiyohi	79	Traverse	5
Kittson	22	Wabasha	3
Koochiching	11	Wadena	20
Lac qui Parle	22	Waseca	20
Lake	19	Washington	273
Lake of the Woods	2	Watonwan	9
Le Sueur	22	Wilkin	12
Lincoln	2	Winona	49
Lyon	48	Wright	124
Mahnomen	7	Yellow Medicine	18
Marshall	17	Unknown/missing	0
			Da = 21

## Demographics: Age

Age groups, median age, and range for confirmed and probable cases.

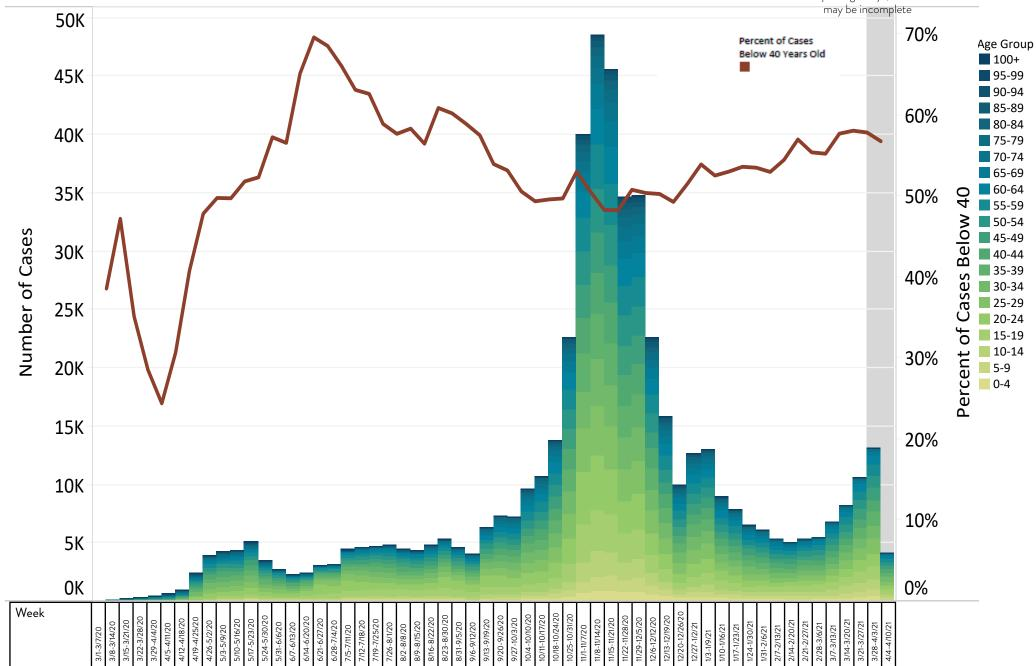
	Median Age (Range) in Years
All Cases	38 (<1 month - 110)
Non-Hospitalized Cases	37 (<1 month - 110)
Hospitalizations	65 (<1 month - 105)
ICU Hospitalizations	65 (<1 month - 105)
Deaths	83 (<1 - 109)



#### Cases by Age Group and Specimen Collection Date

Cases by age group by date of specimen collection in Minnesota. Numbers include confirmed and probable cases.

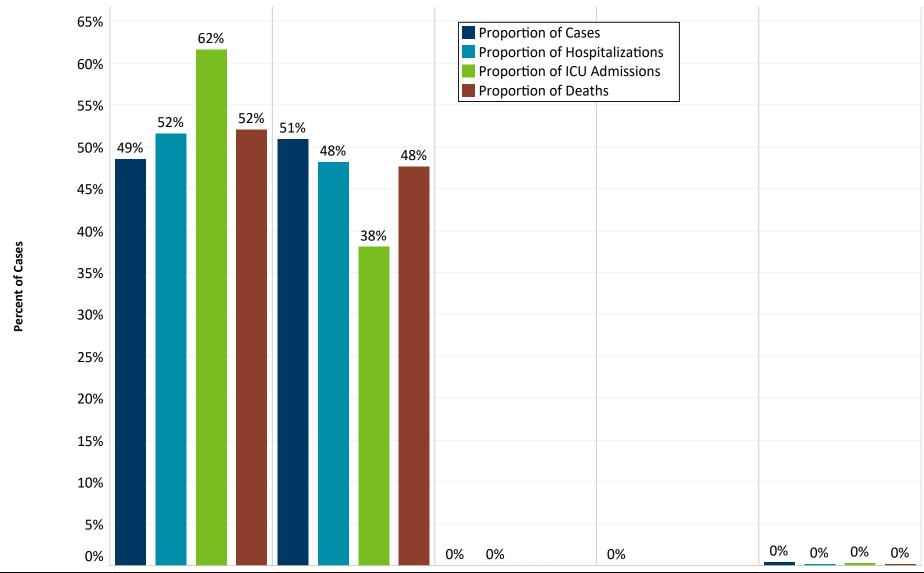
Due to the need to confirm reports and reporting delays, data



Downloadable CSV file of current data for this graph is provided at: Minnesota COVID-19 Weekly Report (https://www.health.state.mn.us/diseases/coronavirus/stats/index.html)

# Demographics: Gender

Gender for confirmed and probable cases. Gender is collected during case interview and is self-reported.



Gender	Male	Female	Other	Unk./missing	Total
All Cases	260,061	272,591	50	2,480	535,182
Hospitalizations	14,452	13,481	1	52	27,986
ICU Hospitalizations	3,533	2,183	0	16	5,732
Deaths	3,608	3,297	0	17	6,922

# Demographics: Race & Ethnicity

Race and ethnicity for confirmed and probable cases. Race and ethnicity is reported during case interview. Individuals who report more than one race are categorized into the multiple race category.

non-Hispanic

363,783

18,426

3,501

5,765

All Cases

Deaths

Hospitalizations

**ICU** Hospitalizations

non-Hispanic

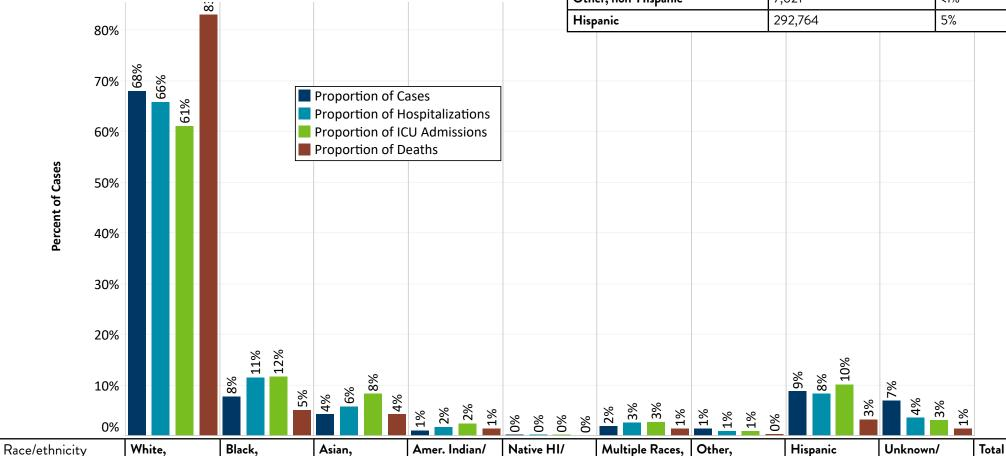
41,801

3,209

667

333

Race/Ethnicity	Minnesota Population (2018)	% of Population
White, non-Hispanic	4,438,071	80%
Black, non-Hispanic	336,505	6%
Asian, non-Hispanic	260,797	5%
American Indian/Alaska Native, non-Hispanic	53,168	1%
Native Hawaiian/Pacific Islander, non-Hispanic	1,799	<1%
Multiple Races, non-Hispanic	137,233	2%
Other, non-Hispanic	7,021	<1%
Hispanic	292,764	5%



Pacific Isl., NH

591

34

6

non-Hispanic

10,030

724

153

94

non-Hispanic

7,264

239

52

23

AK Native, NH

5,065

484

131

93

non-Hispanic

22,778

1,578

469

278

535,182

27,986

5,732

6,922

37,312

983

171

118

missing

46,558

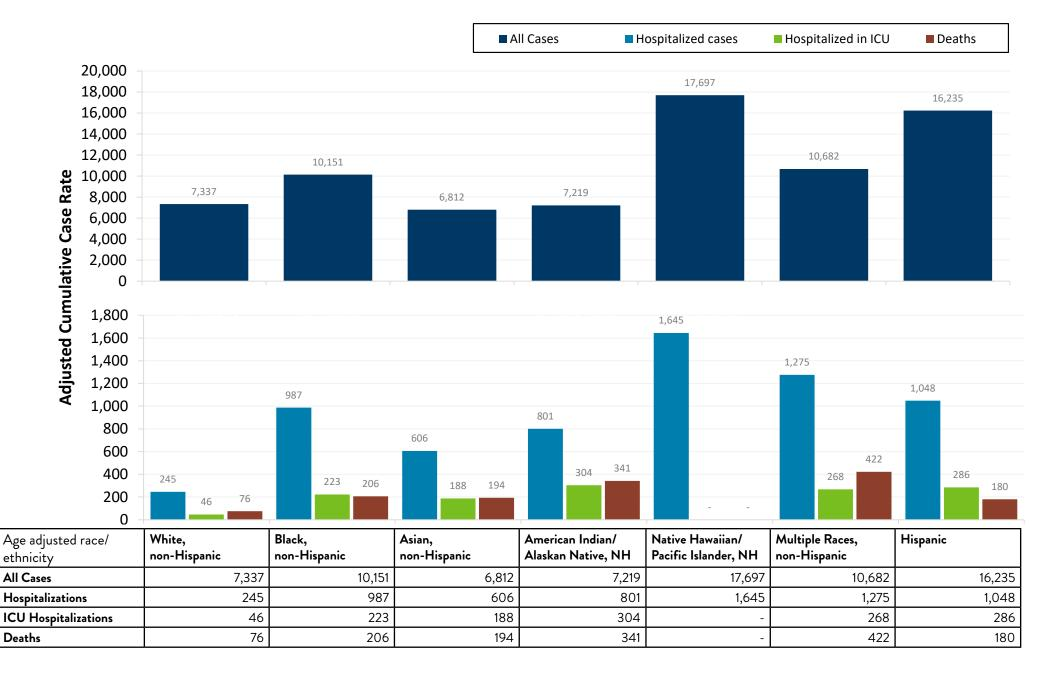
2,309

582

212

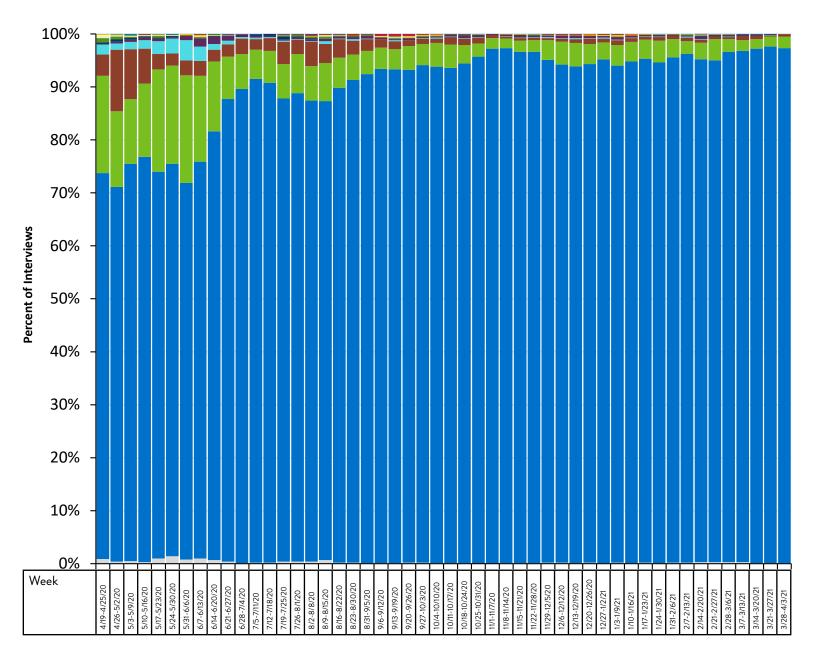
### Age-Adjusted Race & Ethnicity Rates

Age-adjusted rates allow us to compare rates for racial and ethnic groups that have very different age distributions in Minnesota; they essentially allow us to look at what the rates would be if the underlying population age distribution was the same for all races. Rates have been suppressed when total cases are less than 25. Cumulative case rate is the number of cases by race or ethnicity per 100,000 people in Minnesota. Numbers include confirmed and probable cases.



# Demographics: Interview Language

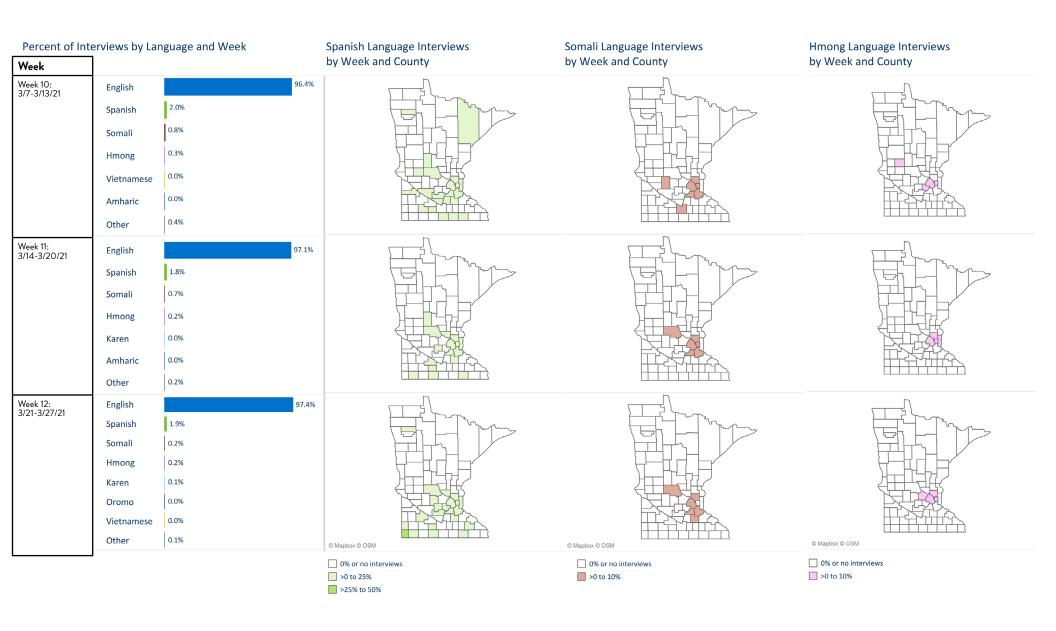
Language needs for cases interviewed by specimen collection date week. It is assumed that any interview recorded as not needing an interpreter was conducted in English.



	1
Language	Total % of
	Interviews
Mandarin	<1%
Cantonese	<1%
<ul><li>Russian</li></ul>	<1%
Arabic	<1%
Vietnamese	<1%
Laotian	<1%
<ul><li>Amharic</li></ul>	<1%
■ Oromo	<1%
■ Hmong	<1%
Karen	<1%
Somali	1%
Spanish	5%
<ul><li>English</li></ul>	93%
Other	<1%

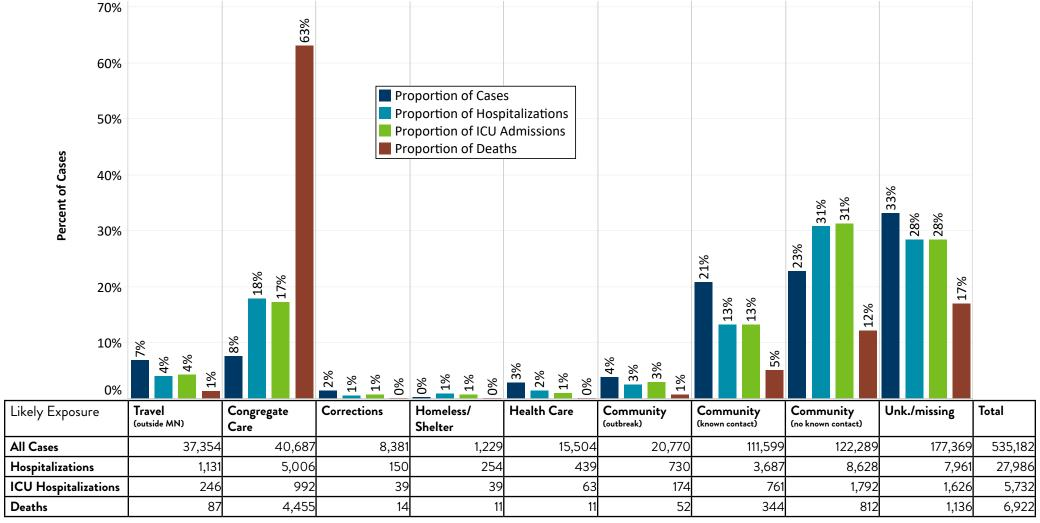
### Interview Language by County of Residence

Percent of interviews by language and week of specimen collection by county of residence.



## Likely Exposure

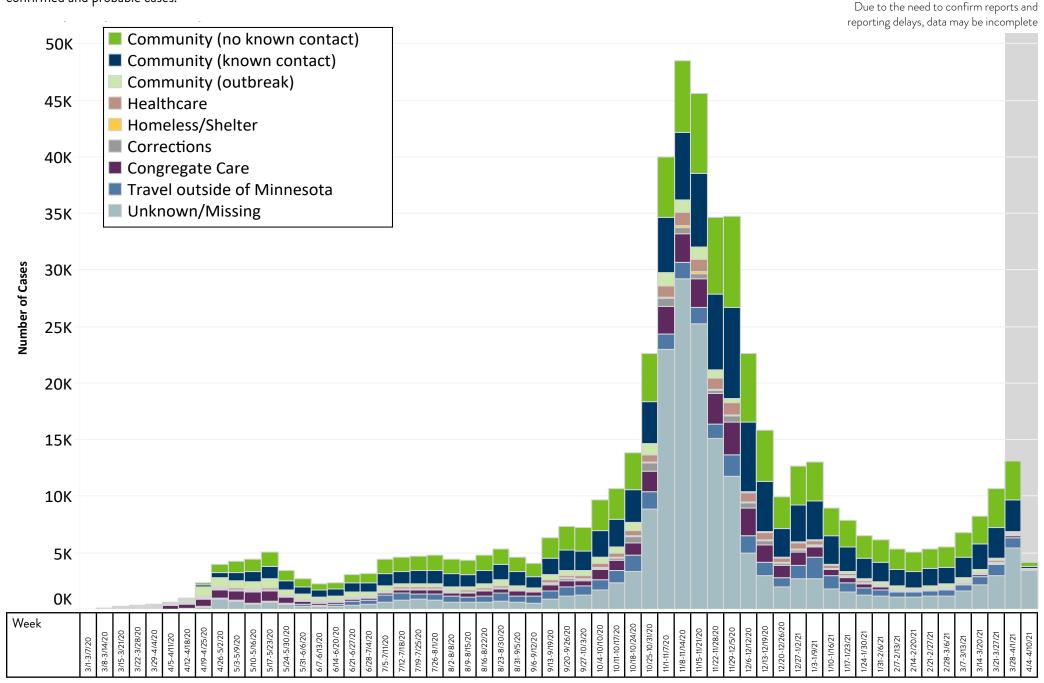
Likely exposure for confirmed and probable cases. Exposure data is collected at case interview. Cases are categorized according to a hierarchy following the order of exposure type: outbreak, travel, LTC staff and residents, corrections, homeless shelter, acute health care, community-exposure with known contact, community-no known exposure.



- Community (outbreak): Case was exposed to a known outbreak setting in Minnesota that is not also a congregate living setting (e.g., long-term care, corrections, shelter) or health care setting. This includes restaurant/bars, sports, worksites that are not living settings, etc.
- Travel: Case traveled outside of Minnesota in the 2 weeks before illness.
- Congregate Care Setting: Residents, and staff who are not part of a non-congregate care setting outbreak and did not have an exposure to a positive household member. Congregate care settings include long-term care facilities (LTCF), assisted living facilities, group homes, or residential behavioral health (RBH) facilities.
- Corrections: Inmates who were exposed while incarcerated, and staff of a jail/prison setting who are not part of a non-corrections outbreak and did not have an exposure to a positive household member.
- Homeless/Shelter: Residents/guests, and staff who are not part of a non-shelter outbreak and did not have an exposure to a positive household member.
- Health Care: Patients who were part of nosocomial outbreaks, and staff who are not part of a non-acute health care setting outbreak and did not have an exposure to a positive household member.
- Community (known contact with confirmed case): Case has a known exposure to a positive case and does not fit into any of the previous categories.
- Community (unknown contact with confirmed case): Case has no known exposure to a positive case and does not fit into any of the previous categories.

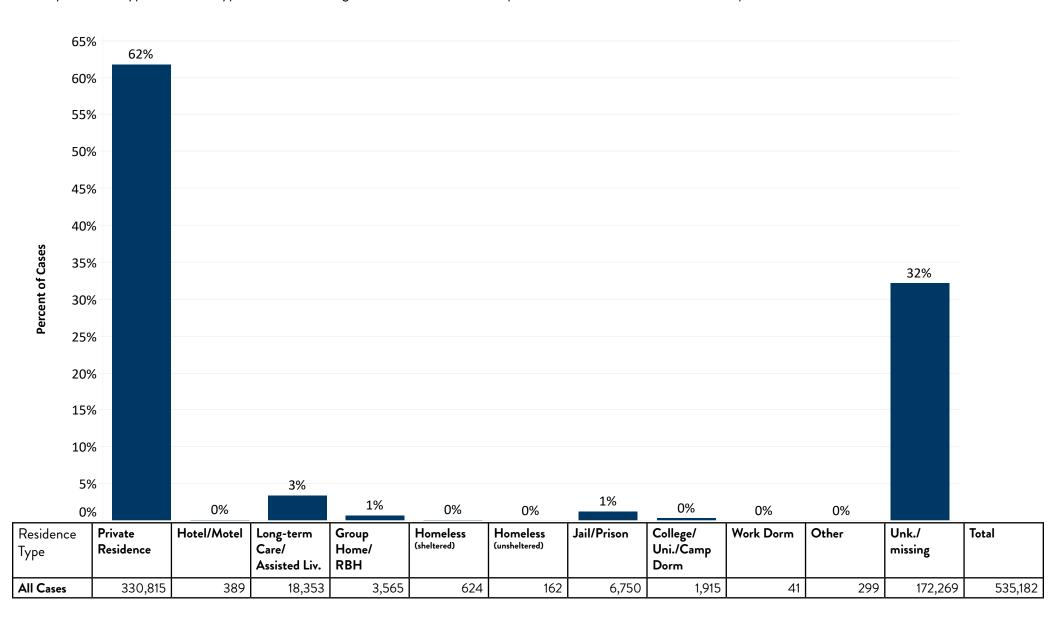
#### Cases by Likely Exposure and Specimen Collection Date

Cases by likely exposure by specimen collection date. This chart shows how exposure to COVID-19 has changed over time during the pandemic in Minnesota. Numbers include confirmed and probable cases.



## Residence Type

Cases by residence type. Residence type is collected during case interview and is self-reported. Numbers include confirmed and probable cases.



# Cases among Health Care Workers

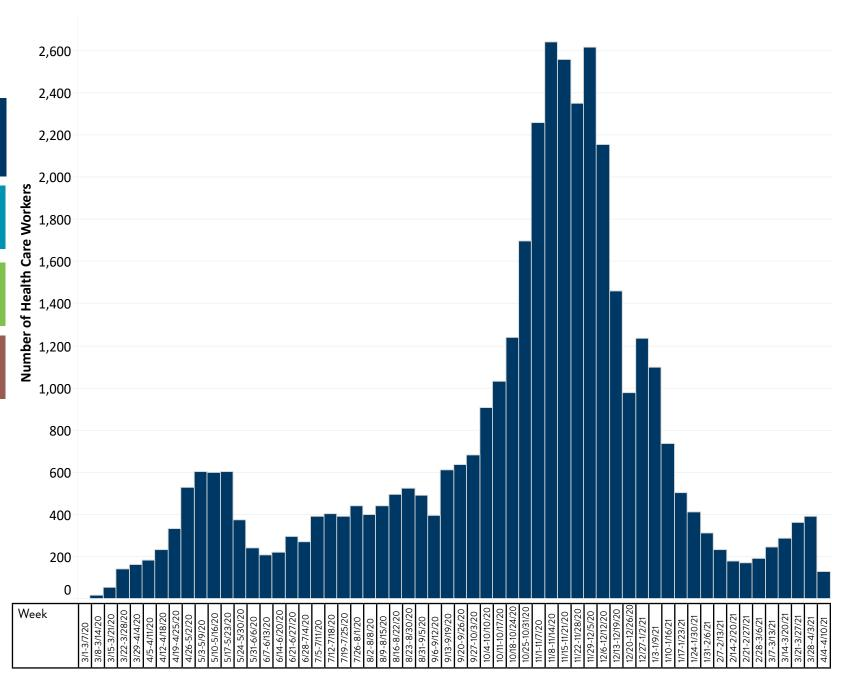
This data is for all cases who reported their occupation as health care staff in acute care or congregate care facilities. Not all cases who are health care workers were exposed at work. Numbers include confirmed and probable cases.

39,741
Total Health Care Workers (cumulative)

941
Total Health Care Staff Hospitalized (cumulative)

166
Total Health Care Staff Hospitalized in ICU (cumulative)

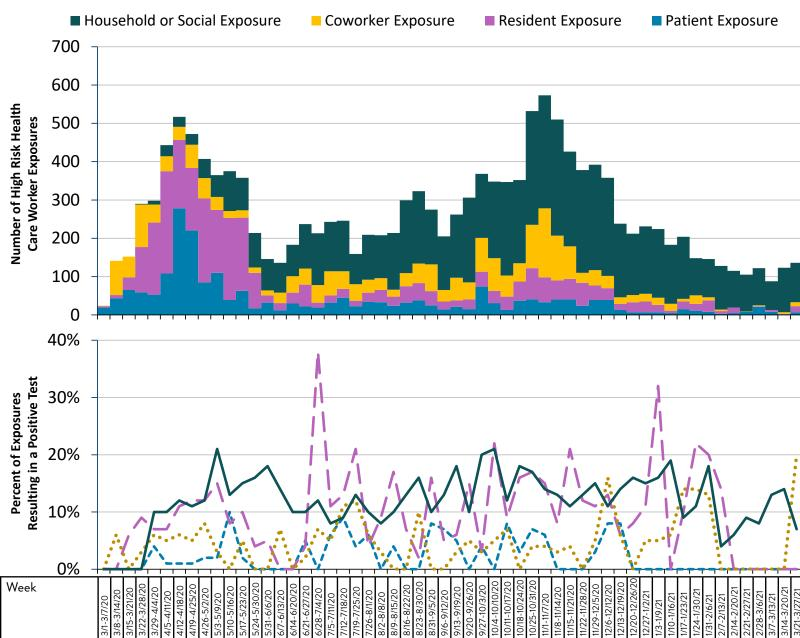
Total Health Care Staff Deaths (cumulative)



#### High Risk Exposures in Health Care Workers

MDH works with health care facilities to monitor health care workers who have had high-risk exposures with known positive patients/residents, co-workers, or social contacts. This data shows high-risk exposures experienced by health care workers in Minnesota who have been in contact with individuals with confirmed COVID-19 and the percent of exposures that lead to a positive test within 14 days of high-risk exposure (coworker, household/social, patient or resident). This data does not capture the exposures of all health care workers who become COVID-19 cases.





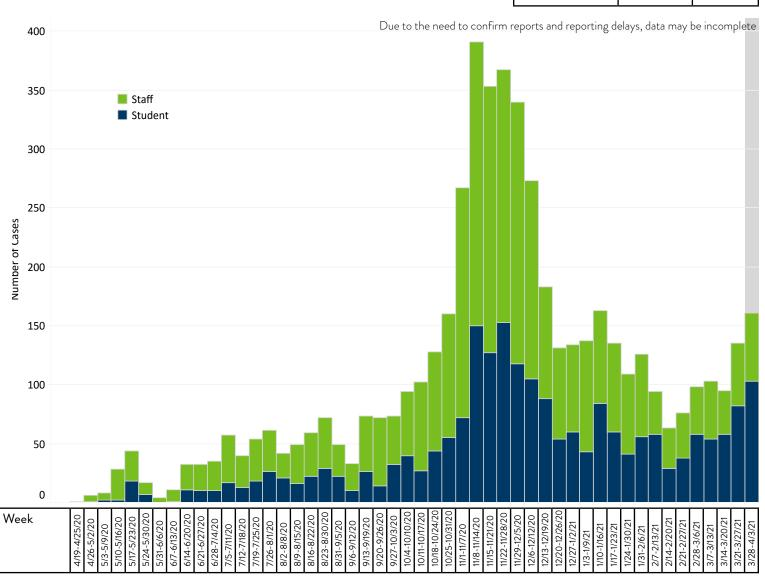
1,452
Total High Risk Health Care Worker Exposures
Reulting in a Positive Test (cumulative)

## Potential Exposure in Child Care Settings

Cases of COVID-19 with potential exposure in child care settings by specimen collection date. Cases include children and staff that attended a child care program while infectious, or who test positive and attended a child care program that reported a confirmed case in the past 28 days. Child care programs included: licensed child care centers, certified centers, summer day camps, and school-age care during peacetime emergency. Does not include in-home child cares. Cases by week are by specimen collection date. Numbers include confirmed and probable cases.



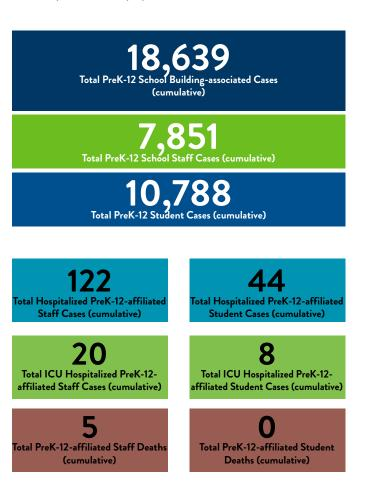


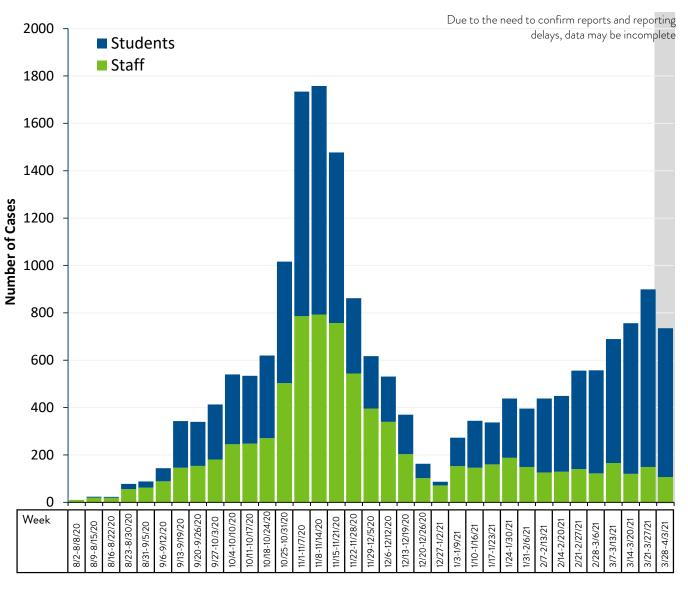


# Cases Associated with Pre-K through Grade 12 School Buildings

Cases of COVID-19 associated with school staff and students working or attending school at a prekindergarten through grade 12 building while they were able to spread COVID-19. These numbers include cases exposed in a school setting, cases exposed in other settings, and cases where the exposure setting was not confirmed. All Minnesota schools are represented including public, nonpublic, and tribal schools. Numbers include confirmed and probable cases.

Cases by week are by specimen collection date. Numbers listed as cumulative total are cumulative since Aug. 1, 2020.

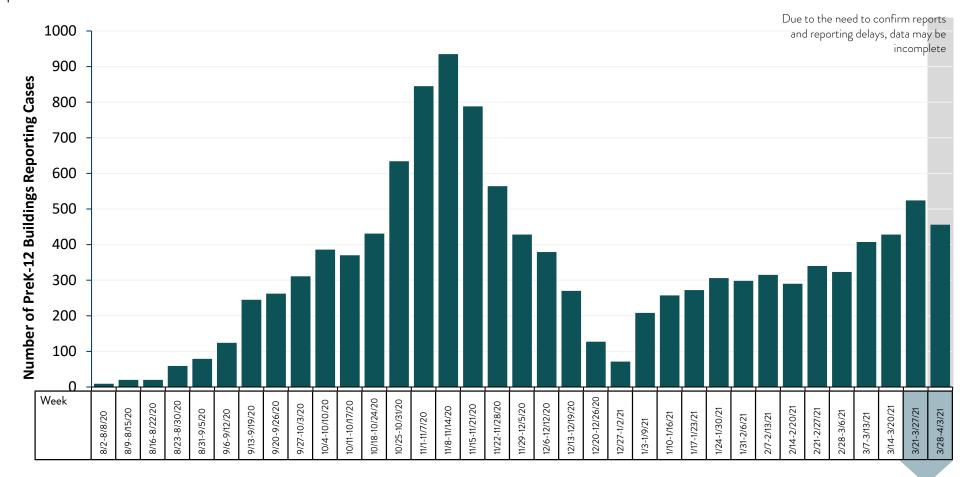




## PreK-12 School Buildings Reporting Cases

2,296
Total PreK-12 School Buildings Reporting Cases (cumulative)

Schools included are public, non-public, and tribal schools. Number of school buildings reporting cases by week are by specimen collection date. Numbers listed as cumulative total are cumulative since Aug. 1, 2020. Numbers include confirmed and probable cases.



Cases per building	Number of buildings reporting cases 3/21-4/3/21
1 case	419
2-4 cases	310
≥5 cases	61
Total	790

A list of School buildings listed below reported 5 or more cases of COVID-19 in students or staff who were in the building while infectious during a two-week reporting period by county is available in the Minnesota Situation Update for Coronavirus Disease 2019 (https://www.health.state.mn.us/diseases/coronavirus/situation.html)

# Cases that have an Affiliation with Institutes of Higher Education (IHE)


Cases of COVID-19 affiliated with faculty, staff, and students working or enrolled at a Minnesota Institute of Higher Education (IHE) while they were potentially exposed to or able to spread COVID-19. IHE include colleges, universities, and private career schools. Numbers include confirmed and probable cases.

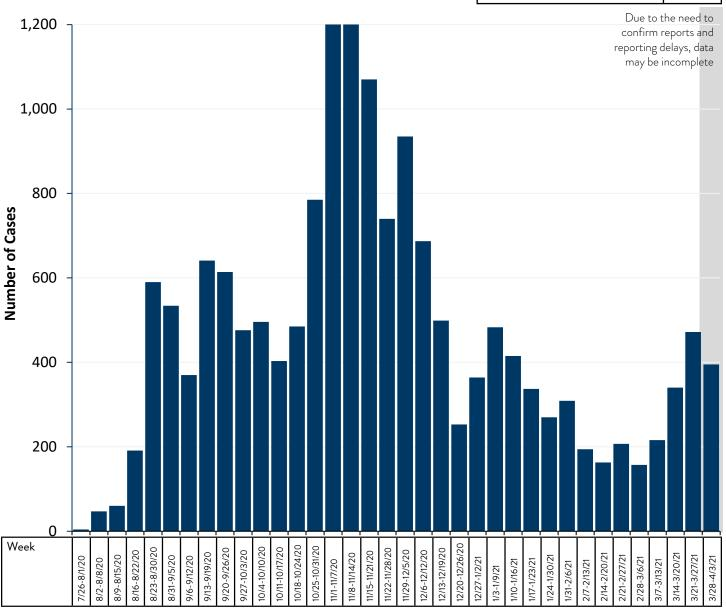
Cases by week are by specimen collection date. Numbers listed as cumulative total are cumulative since Aug. 1, 2020.

112
Total Hospitalized IHE-affiliated Cases
(cumulative)

Total ICU Hospitalized IHE-affiliated Case (cumulative)

Total IHE-affiliated Deaths
(cumulative)



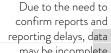


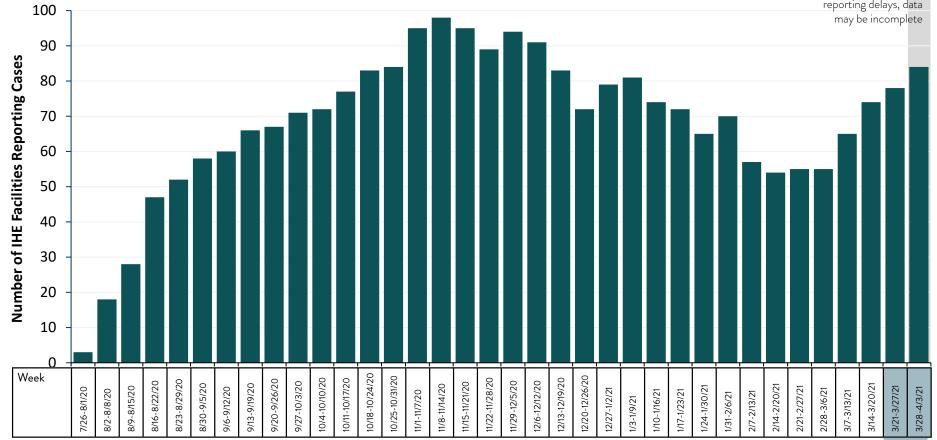
### Minnesota IHE Facilities Reporting Cases

Number of facilities that have had cases of COVID-19 in faculty, staff, and students working or enrolled at a Minnesota IHE while they were potentially exposed to or able to spread COVID-19. IHE include colleges, universities, and private career schools. Number of IHE Facilities reporting cases by week are by specimen collection date. Numbers listed as cumulative total are cumulative since Aug. 1, 2020. Numbers include confirmed and probable cases.

150

Total IHE Facilities that have Reported at Least One Case (cumulative)





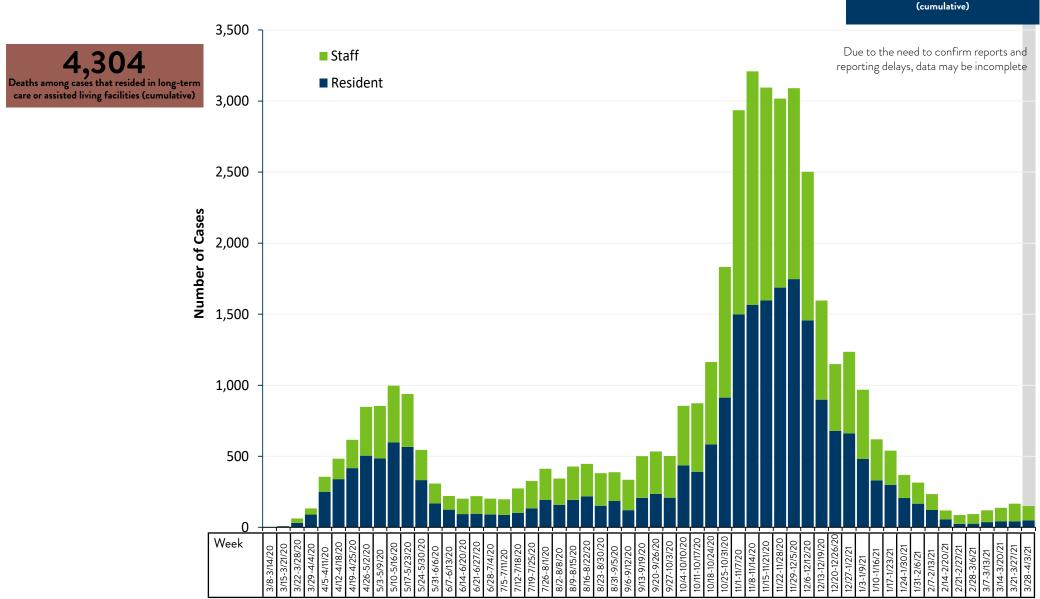
Cases per IHE facility	Number of IHEs reporting cases 3/21-4/3/21
1-10 cases	78
11-30 cases	14
31-99 cases	4
≥100 cases	1
Total	97

# Cases Associated with Congregate Care Settings

Cases of COVID-19 associated with staff and residents living in congregate settings by specimen collection date. Congregate care settings include nursing homes, assisted living-type facilities, group homes, and other communal-living settings with a healthcare component. Numbers include confirmed and probable cases.

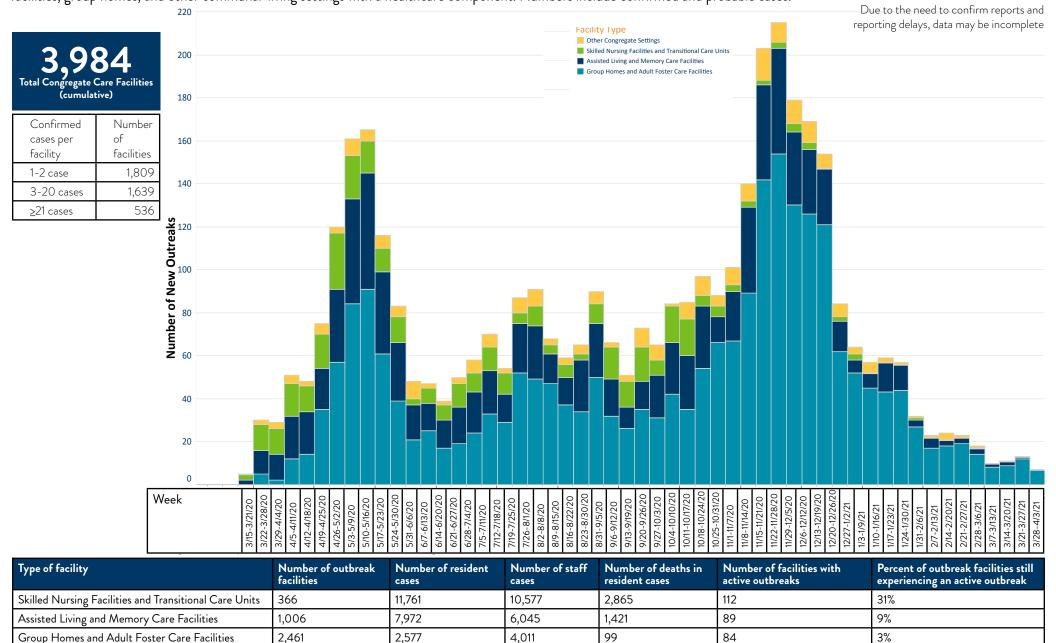
20,144
Total Congregate Care Staff
(cumulative)

22,399
Total Congregate Care Residents
(cumulative)



#### Congregate Care Facility Outbreaks

Congregate care facilities with confirmed cases in residents, staff, and visiting providers by specimen date. Congregate care settings include nursing homes, assisted living-type facilities, group homes, and other communal-living settings with a healthcare component. Numbers include confirmed and probable cases.



<sup>•</sup> A list of congregate care facilities reporting an exposure in the last 28 days from a case in a resident, staff person, or visiting provider and a cumulative list of long-term care facilities reporting a case in a resident, staff person, or visiting service provider are available on: <a href="Minnesota Situation Update for Coronavirus Disease 2019">Minnesota Situation Update for Coronavirus Disease 2019</a> (<a href="https://www.health.state.mn.us/diseases/coronavirus/situation.html">Minnesota Situation Update for Coronavirus Disease 2019</a> (<a href="https://www.health.state.mn.us/diseases/coronavirus/situation.html">Minnesota Situation Update for Coronavirus Disease 2019</a> (<a href="https://www.health.state.mn.us/diseases/coronavirus/situation.html">https://www.health.state.mn.us/diseases/coronavirus/situation.html</a>)

1.202

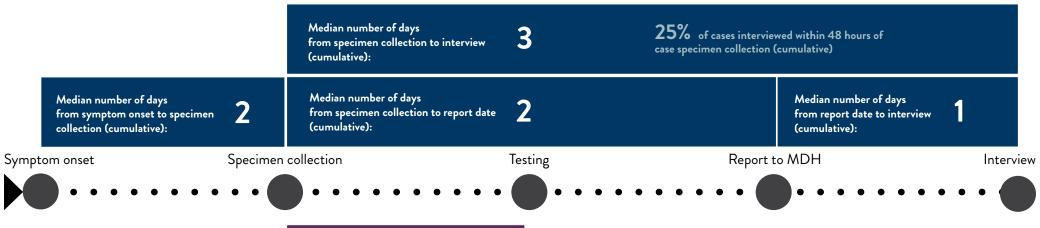
1.193

240

Other Congregate Care Settings

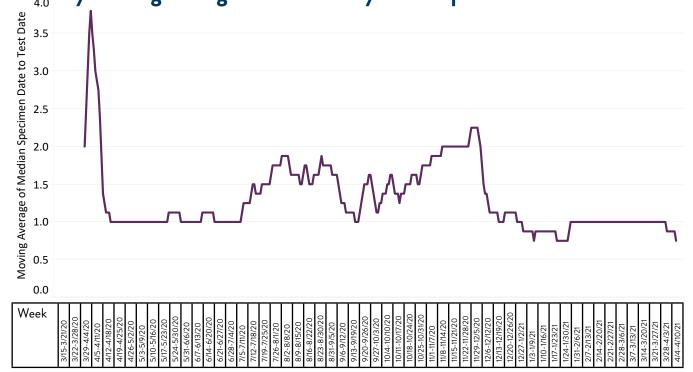
11%

# Response Metrics: Testing and Interview Timing



Median number of days from specimen collection to testing (cumulative):

#### Seven day moving average of median days from specimen collection to testing



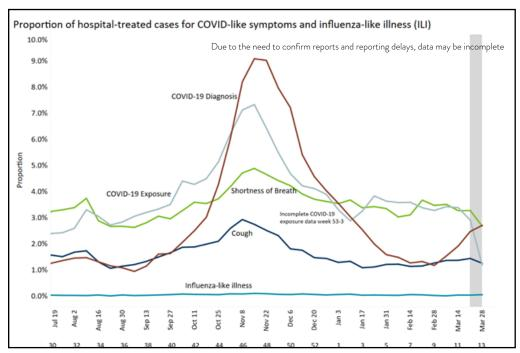
### Syndromic Surveillance

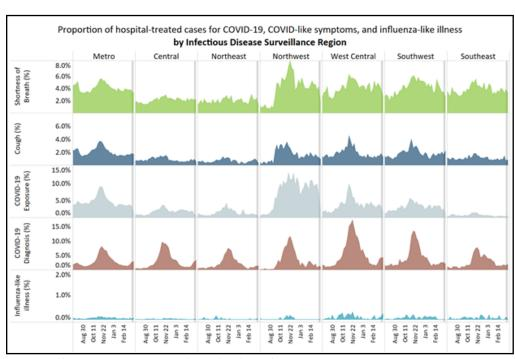
These syndromic surveillance data come from the Encounter Alert Service (EAS), which is utilizing an existing service to support and leverage the development of this activity. These data provide situational awareness to help inform public health decision making, resource allocation, and other actions.

Syndromic surveillance is a type of public health surveillance that uses near real-time data to help identify unusual activity that might need further investigation. These data help public health officials detect, monitor, and respond quickly to local public health threats and events of public health importance. The Minnesota Department of Health is currently using data on COVID-19-related symptoms and chief complaints reported during emergency department and inpatient hospital visits to identify trends. This data can provide an early signal that something is happening in a community with the outbreak even if case counts are not increasing at that time.

Data include emergency-department and inpatient hospital visits for COVID-like illness through April 3, 2021. Categories are based upon discharge diagnosis codes. Beginning with the November 27, 2020 Weekly COVID-19 report, conditions are reported from week 30 (July 20, 2020) forward due to a transition in data sources. The gray bar indicates a one week lag period in the data.

Through April 3, 2021, these data represent all patients from about 124 hospitals in Minnesota, covering approximately 88% of the hospital beds statewide. Efforts are underway to expand hospitals to more fully represent the state.





Map of Counties and Infectious Disease Surveillance Regions can be found on: Field Services Epidemiologists (https://www.health.state.mn.us/about/org/idepc/epis.html)

Minnesota Department of Health Weekly COVID-19 Report: Updated 4/8/2021 with data current as of 4 p.m. the previous day.