

# Minnesota Department of Health WEEKLY COVID-19 REPORT 8/20/2020

This MDH Weekly COVID-19 Report presents data in an easy to interpret way and enhances the information provided in the daily Situation Update for COVID-19 web page with trends and situational insights as well as trends over time.

- Minnesota Situation Update for Coronavirus Disease 2019 (COVID-19) (https://www.health.state.mn.us/diseases/coronavirus/situation.html) updated daily at 11 a.m.
- <u>Coronavirus Disease 2019 (COVID-19) Cases in the U.S. (https://www.cdc.gov/coronavirus/2019-ncov/cases-updates/cases-in-us.html)</u>
- Neighboring states' COVID-19 information:
- Wisconsin: Outbreaks in Wisconsin (https://www.dhs.wisconsin.gov/outbreaks/index.htm)
- <u>Iowa: Novel Coronavirus (COVID-19) (https://idph.iowa.gov/Emerging-Health-Issues/Novel-Coronavirus)</u>
- North Dakota: Coronavirus Cases (https://www.health.nd.gov/diseases-conditions/coronavirus/north-dakota-coronavirus-cases)
- South Dakota: Novel Coronavirus Updates and Information (https://doh.sd.gov/news/Coronavirus.aspx)

### **About Minnesota COVID-19 Data**

- Many people with COVID-19 are not tested, so the laboratory-confirmed cases in this report represent only a fraction of the total number of people in Minnesota who have had COVID-19. Data is for cases that were tested and returned positive.
- All data is preliminary and may change as cases are investigated.
  - Many data points are collected during case interviews. Data presented below is for all cases, regardless of interview status. Data for cases pending interview may be listed as "unknown/missing".
- Weekly data is reported by MMWR week, which is the week of the year assigned by the National Notifiable Diseases Surveillance System for the purposes of disease reporting and publishing.
- Numbers listed as cumulative total are cumulative since Jan. 20, 2020.



health.mn.gov/coronavirus

### **Contents**

About Minnesota COVID-19 Data	2
COVID-19 Overview Summary	3
Laboratory Tests for COVID-19  Number of Tests and Percent Positive by Week  Laboratory Test Rates by County of Residence  Percent of Tests Positive by County of Residence  Weekly Percent of Tests Positive by County of Residence	5 6 7
Laboratory Confirmed Cases	
Cases by County of Residence  Cumulative Case Rate by County of Residence  Weekly Case Rate by County of Residence	12
Hospitalizations, ICU Hospitalizations	15
Deaths by Week, 7-Day Average  Deaths by County of Residence	18
Demographics: Age	٦
Demographics: Gender	.22
Demographics: Race & Ethnicity	.23 .24
Demographics: Interview Language	
Likely Exposure	
Residence Type	.29
Occupational Related Cases: Health Care	30
Potential Exposure in Child Care Settings	31
Syndromic Surveillance	.32

# **COVID-19 Overview Summary**

1,322,220
Total Laboratory Tests (cumulative)

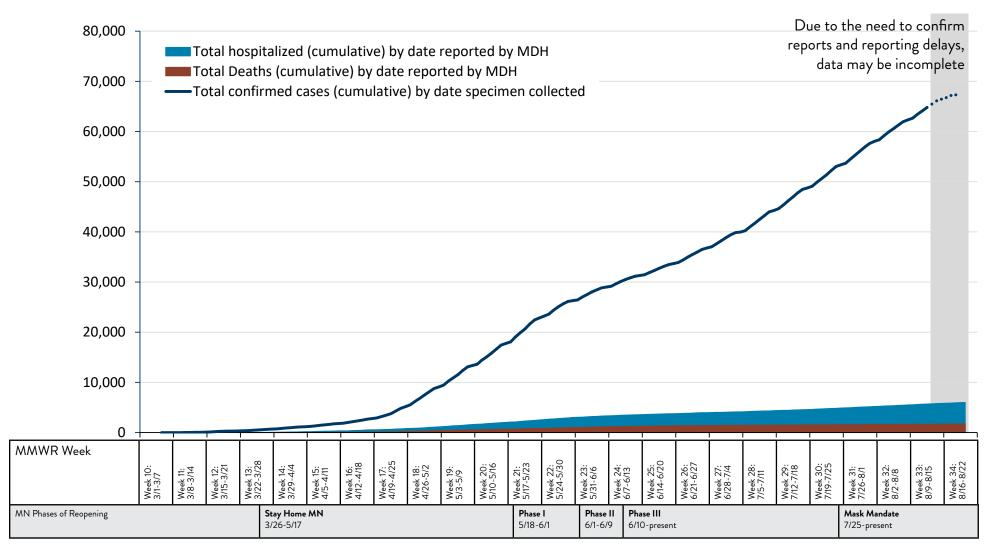
67,308
Total Confirmed Cases
(cumulative)

6,019
Total Hospitalizations
(cumulative)

1,734
Total ICU Hospitalizations (cumulative)

1,745
Total Deaths
(cumulative)

60,605
No Longer Needing Isolation (cumulative)

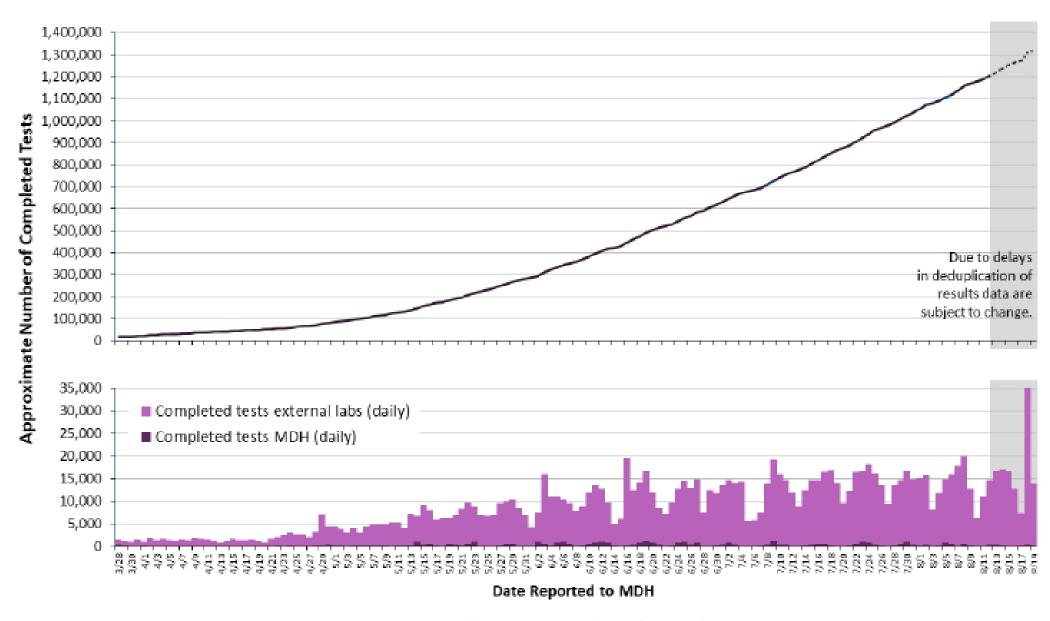


- More information on the MN Phases of Reopening can be found in the Minnesota's Stay Safe Plan (https://mn.gov/covid19/for-minnesotans/stay-safe-mn/stay-safe-plan.isp)
- Detailed data for this chart is outlined in the following pages. Current data: Minnesota Situation Update for Coronavirus Disease 2019 (https://www.health.state.mn.us/diseases/coronavirus/situation.html)

# **Laboratory Tests for COVID-19**

1,322,220
Total Laboratory Tests
(cumulative)

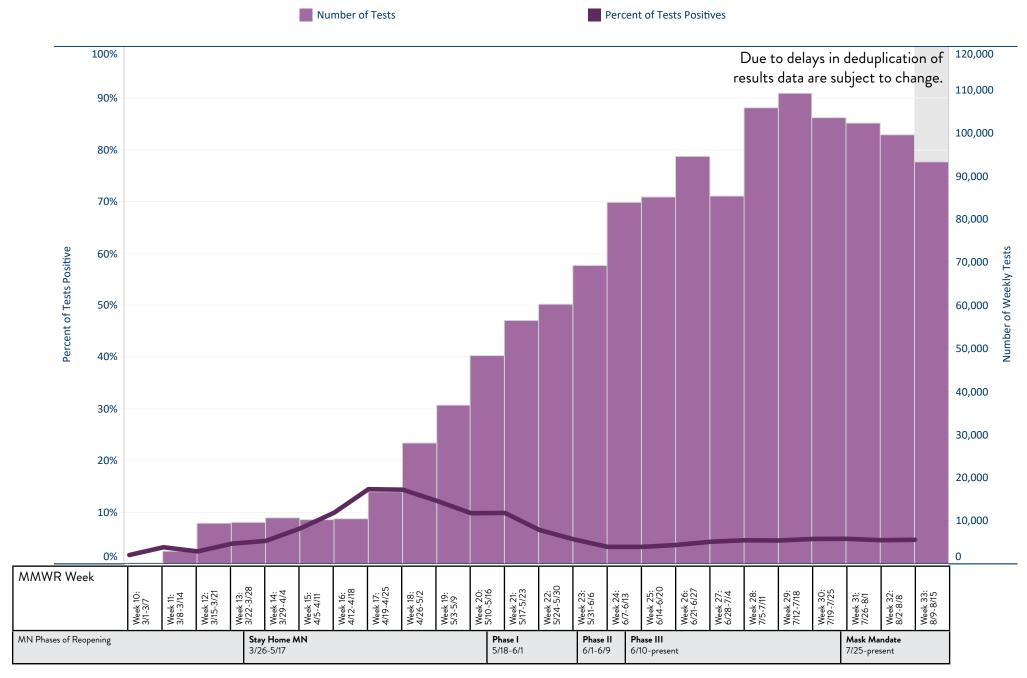
Testing numbers show how many total tests have been done for people who live in Minnesota. Some people get tested more than once. Tests are reported per test to account for changes in testing capacity and for individuals who are tested more than once over the course of the pandemic. Tests are reported by the date the test was run in the laboratory.



■ Current data: Minnesota Situation Update for Coronavirus Disease 2019 (COVID-19) (https://www.health.state.mn.us/diseases/coronavirus/situation.html)

# Number of Tests and Percent Positive by Week

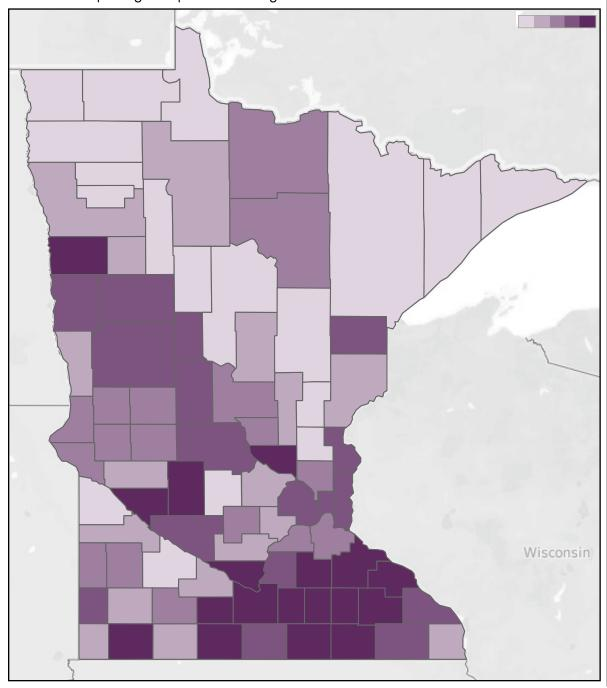
Number of tests and percentage positive by date of laboratory testing. Only tests reported by laboratories reporting both positive and negative results are included in positivity calculations. Percent positive is the percent of positive tests from the total number of tests by county of residence.



# Laboratory Test Rates by County of Residence

2,176
tests per 10,000 people statewide

Cumulative rate of tests by county of residence per 10,000 people. Only tests reported by laboratories reporting both positive and negative results are included.

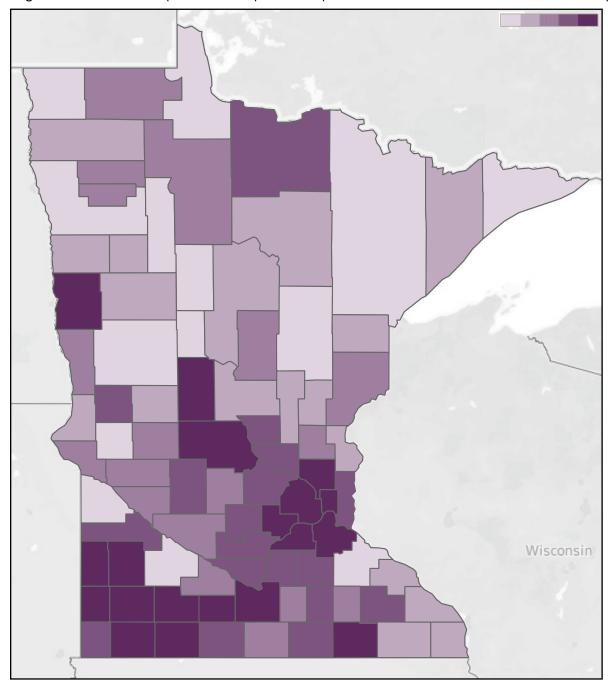


delice		tests per 10,000 people statewide			
County	Number of Tests	Cumulative Rate	County	Number of Tests	Cumulative Rate
Aitkin	1,667	1,053	Martin	5,921	2,966
Anoka	67,717	1,949	McLeod	6,141	1,714
Becker	7,699	2,280	Meeker	2,907	1,260
Beltrami	6,966	1,511	Mille Lacs	4,116	1,600
Benton	7,516	1,889	Morrison	5,631	1,709
Big Stone	949	1,892	Mower	17,863	4,511
Blue Earth	18,232	2,749	Murray	1,406	1,683
Brown	3,527	1,399	Nicollet	9,051	2,679
Carlton	7,430	2,091	Nobles	6,144	2,813
Carver	16,083	1,602	Norman	1,718	2,619
Cass	4,002	1,379	Olmsted	52,778	3,448
Chippewa	3,368	2,804	Otter Tail	12,600	2,173
Chisago	11,077	2,024	Pennington	1,952	1,376
Clay	13,967	2,224	Pine	4,355	1,495
Clearwater	1,080	1,226	Pipestone	2,224	2,421
Cook	692	1,303	Polk	4,971	1,574
Cottonwood	2,251	1,979	Pope	1,911	1,740
Crow Wing	10,284	1,611	Ramsey	122,081	2,255
Dakota	79,976	1,912	Red Lake	555	1,385
Dodge	6,066	2,947	Redwood	2,081	1,357
Douglas	6,593	1,772	Renville	2,968	2,016
Faribault	3,244	2,334	Rice	25,589	3,891
Fillmore	4,459	2,135	Rock	1,523	1,618
Freeborn	8,501	2,785	Roseau	1,812	1,172
Goodhue	13,075	2,829	Scott	27,927	1,948
Grant	1,047	1,763	Sherburne	22,918	2,458
Hennepin	289,074	2,340	Sibley	2,293	1,538
Houston	2,810	1,506	St. Louis	39,282	1,963
Hubbard	2,583	1,238	Stearns	34,014	2,169
Isanti	5,128	1,316	Steele	10,738	2,928
Itasca	8,596	1,902	Stevens	1,748	1,787
Jackson	1,479	1,472	Swift	1,586	1,685
Kanabec	1,905	1,190	Todd	4,922	2,014
Kandiyohi	13,243	3,104	Traverse	593	1,777
Kittson	328	756	Wabasha	5,423	2,522
Koochiching	2,253	1,782	Wadena	3,056	2,239
Lac qui Parle	738	1,090	Waseca	5,673	3,016
Lake	1,478	1,398	Washington	54,722	2,160
Lake of the Woods	341	895	Watonwan	3,300	3,007
Le Sueur	6,306	2,254	Wilkin	939	1,480
Lincoln	1,075	1,884	Winona	10,923	2,148
Lyon	5,131	1,986	Wright	20,966	1,579
Mahnomen	928	1,685	Yellow Medicine	1,452	1,471
Marshall	1,218	1,297			

# Percent of Tests Positive by County of Residence

5.5% % positive statewide

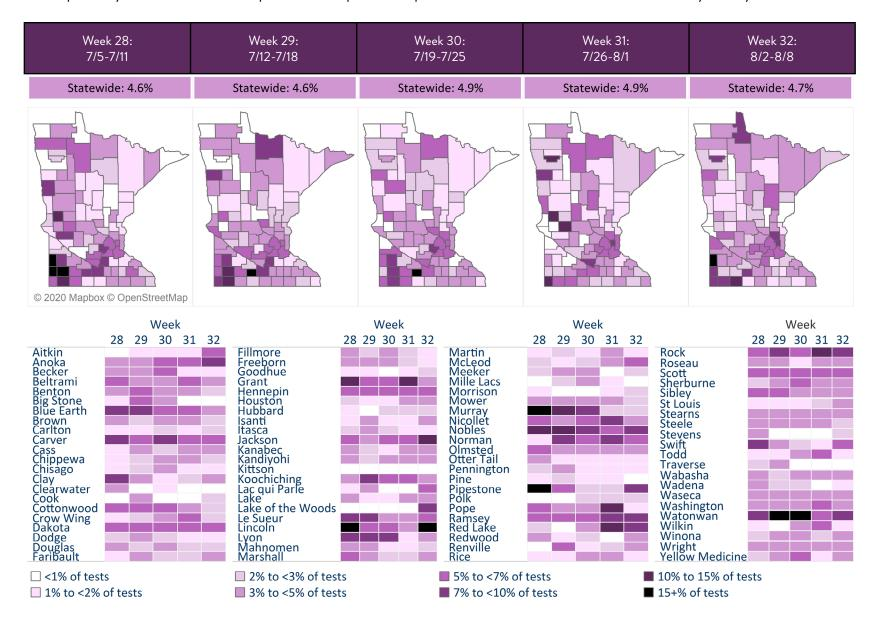
Positive number of tests and positivity calculations include only tests reported by labs that report both positive and negative results. Percent positive is the percent of positive tests from the total number of tests by county of residence.



		% positive statewide	
County	% Positive	County	% Positive
Aitkin	2.0%	Martin	4.3%
Anoka	6.6%	McLeod	4.0%
Becker	2.0%	Meeker	3.5%
Beltrami	3.6%	Mille Lacs	2.2%
Benton	5.0%	Morrison	2.1%
Big Stone	3.0%	Mower	7.0%
Blue Earth	6.0%	Murray	9.0%
Brown	3.0%	Nicollet	4.7%
Carlton	2.3%	Nobles	29.3%
Carver	6.7%	Norman	2.2%
Cass	2.2%	Olmsted	4.4%
Chippewa	3.9%	Otter Tail	1.7%
Chisago	2.1%	Pennington	3.0%
Clay	6.0%	Pine	3.1%
Clearwater	1.6%	Pipestone	6.9%
Cook	1.0%	Polk	2.0%
Cottonwood	8.7%	Pope	2.8%
Crow Wing	2.7%	Ramsey	7.6%
Dakota	6.6%	Red Lake	4.0%
Dodge	2.7%	Redwood	1.9%
Douglas	2.3%	Renville	2.9%
Faribault	3.7%	Rice	4.6%
Fillmore	2.2%	Rock	5.7%
Freeborn	5.3%	Roseau	3.3%
Goodhue	1.9%	Scott	6.4%
Grant	5.4%	Sherburne	4.0%
Hennepin	7.9%	Sibley	5.3%
Houston	2.5%	St. Louis	1.9%
Hubbard	1.3%	Stearns	8.9%
Isanti	2.7%	Steele	4.1%
İtasca	2.1%	Stevens	1.4%
Jackson	6.9%	Swift	3.9%
Kanabec	2.6%	Todd	9.7%
Kandiyohi	6.0%	Traverse	2.5%
Kittson	0.6%	Wabasha	2.3%
Koochiching	4.2%	Wadena	1.1%
Lac qui Parle	1.5%	Waseca	3.8%
Lake	2.1%	Washington	4.6%
Lake of the Woods	1.5%	Watonwan	12.2%
Le Sueur	5.2%	Wilkin	3.9%
Lincoln	6.1%	Winona	2.7%
Lyon	8.5%	Wright	4.9%
Mahnomen	2.4%	Yellow Medicine	4.6%
Marshall	2.2%	Unknown/missing	0.5%
• 1			D 7

# Weekly Percent of Tests Positive by County of Residence

Percent of positive tests by county of residence in Minnesota by week of specimen collection. Only tests reported by laboratories reporting both positive and negative results are included in positivity calculations. Percent positive is the percent of positive tests from the total number of tests by county of residence.

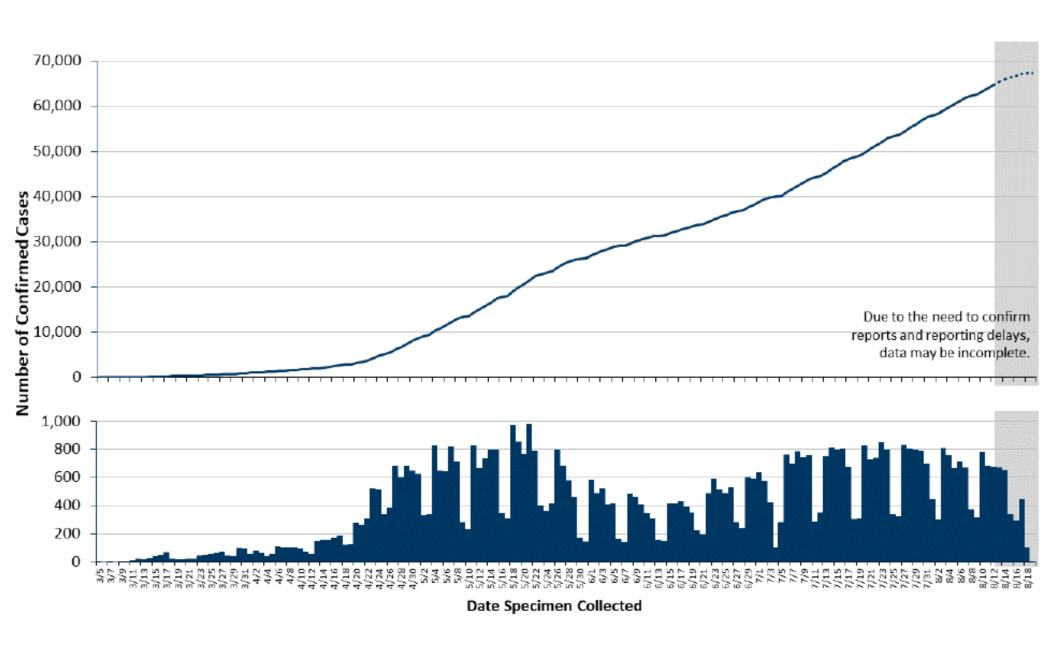


Downloadable CSV file of current data for these maps is provided at: Minnesota COVID-19 Weekly Report (https://www.health.state.mn.us/diseases/coronavirus/stats/index.html)

# Laboratory Confirmed Cases

67,308
Total Confirmed Cases
(cumulative)

Confirmed cases are individual people who live in Minnesota that tested positive for COVID-19. Cases are represented by the initial date of positive specimen collection.

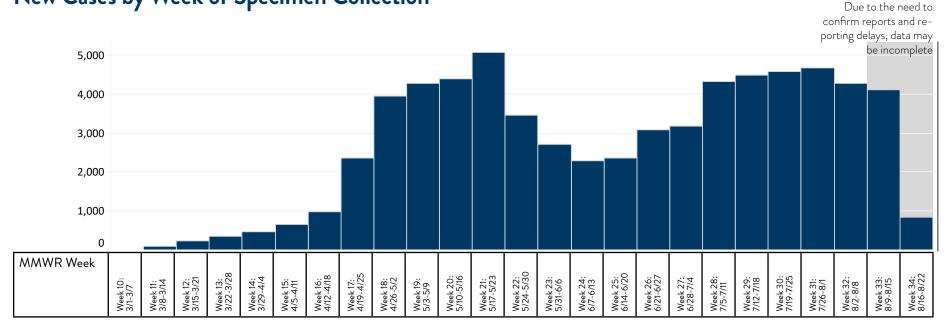


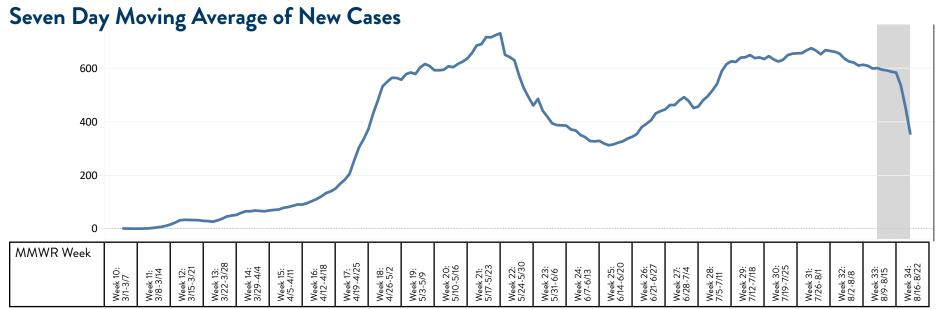
■ Tables of current data: Minnesota Situation Update for Coronavirus Disease 2019 (COVID-19) (https://www.health.state.mn.us/diseases/coronavirus/situation.html)

# New Cases by Week, 7-Day Average

Laboratory confirmed cases by week of specimen collection date, and 7-day moving average of new cases.

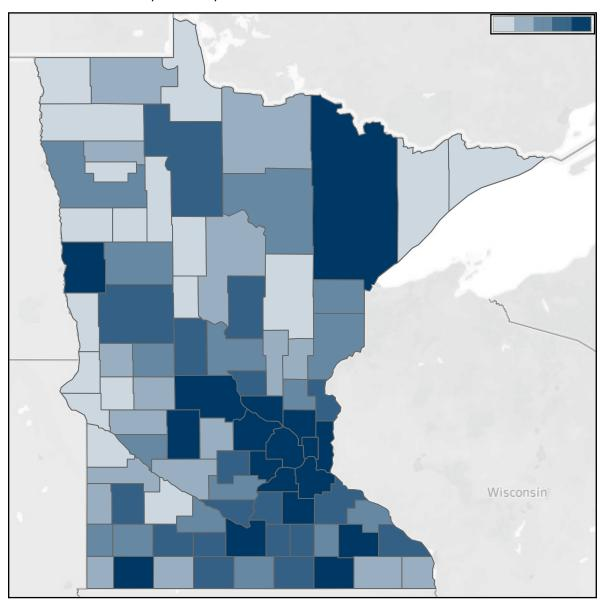
### New Cases by Week of Specimen Collection





# Cases by County of Residence Cumulative number of laboratory confirmed cases by county of residence, patients no longer

Cumulative number of laboratory confirmed cases by county of residence, patients no longer needing isolation. Patients no longer needing isolation represents individuals with confirmed COVID-19 who no longer need to self-isolate. MDH does not track cases over time to determine whether they have fully recovered.



- Up to date data for this chart is provided in the Minnesota Situation Update for Coronavirus Disease 2019 (COVID-19) (https://www.health.state.mn.us/diseases/coronavirus/situation.html)
- Confirmed cases by USPS zip code of residence is available as a downloadable CSV file at: Minnesota COVID-19
   Weekly Report (https://www.health.state.mn.us/diseases/coronavirus/stats/index.html)

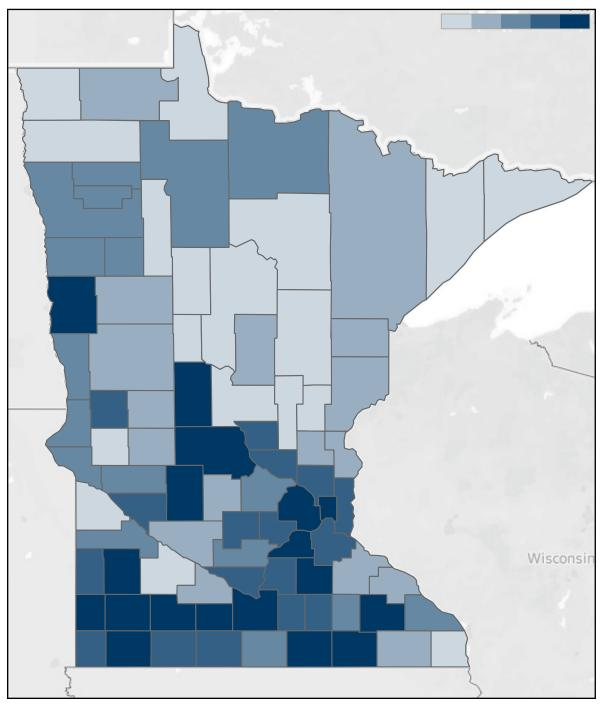
### 67,308 Total Confirmed Cases (cumulative)

60,605
No Longer Needing Isolation (cumulative)

County	Cases	Cases no longer needing isolation	County	Cases	Cases no longer needing isolation
Aitkin	44	40	Martin	214	202
Anoka	4,177	3,683	McLeod	282	211
Becker	170	161	Meeker	91	84
Beltrami	286	262	Mille Lacs	83	69
Benton	342	320	Morrison	104	92
Big Stone	29	22	Mower	1,139	1,104
Blue Earth	1,018	925	Murray	132	123
Brown	101	89	Nicollet	396	332
Carlton	162	147	Nobles	1,807	1,763
Carver	991	884	Norman	43	40
Cass	86	74	Olmsted	1,877	1,725
Chippewa	126	107	Otter Tail	229	200
Chisago	238	207	Pennington	74	73
Clay	807	747	Pine	132	129
Clearwater	15	14	Pipestone	166	150
Cook	6	5	Polk	171	153
Cottonwood	193	177	Pope	55	53
Crow Wing	279	227	Ramsey	8,312	7,486
Dakota	5,048	4,455	Red Lake	27	24
Dodge	143	128	Redwood	40	36
Douglas	146	135	Renville	69	62
Faribault	99	87	Rice	1,096	1,030
Fillmore	78	67	Rock	93	84
Freeborn	377	360	Roseau	58	52
Goodhue	232	192	Scott	1,782	1,584
Grant	55	51	Sherburne	801	726
Hennepin	21,050	18,863	Sibley	99	83
Houston	63	43	St. Louis	707	572
Hubbard	39	34	Stearns	3,019	2,897
Isanti	156	131	Steele	378	351
Itasca	153	134	Stevens	22	18
Jackson	87	79	Swift	58	54
Kanabec	48	33	Todd	436	428
Kandiyohi	753	700	Traverse	19	11
Kittson	3	3	Wabasha	107	91
Koochiching	84	77	Wadena	31	28
Lac qui Parle	10	8	Waseca	193	149
Lake	25	22	Washington	2,478	2,153
Lake of the Woods	7	4	Watonwan	395	381
Le Sueur	285	226	Wilkin	41	31
Lincoln	62	60	Winona	286	246
Lyon	436	423	Wright	1,019	902
Mahnomen	31	26	Yellow Medicine	57	52
Marshall	30	29	Unknown/missing	120	110

# Cumulative Case Rate by County of Residence

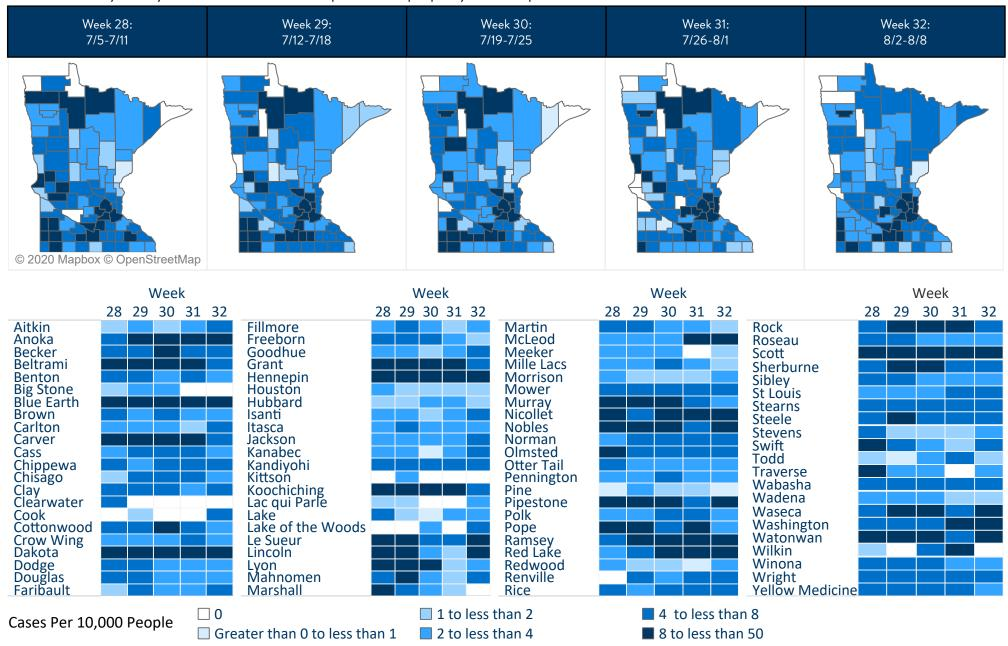
Cumulative number of cases by county of residence per 10,000 people.



County         Cumulative Rate         County         Cumulative Rate           Aitkin         28         Martin         107           Anoka         120         McLeod         79           Becker         50         Meeker         39           Beltrami         62         Mille Lacs         32           Big Stone         58         Mower         288           Blue Earth         153         Murray         158           Brown         40         Nicollet         117           Carlon         46         Nobles         827           Carver         99         Norman         66           Carss         30         Olmsted         123           Chisgo         43         Pennington         52           Clay         129         Pine         45           Clay         129         Penoington			cases	per 10,000 people
Anoka         120         McLeod         79           Becker         50         Meeker         39           Beltrami         62         Mille Lacs         32           Benton         86         Morrison         32           Big Stone         58         Mower         288           Blue Earth         153         Murray         158           Brown         40         Nicollet         117           Carlor         46         Nobles         827           Carver         99         Norman         66           Cass         30         Olmsted         123           Chippewa         105         Otter Tail         39           Chisage         43         Pennington         52           Clay         129         Pine         45           Cook         11         Polk         54	County	Cumulative Rate	County	Cumulative Rate
Becker         50         Meeker         39           Beltrami         62         Mille Lacs         32           Benton         86         Morrison         32           Big Stone         58         Mower         288           Blue Earth         153         Murray         158           Brown         40         Nicollet         117           Carton         46         Nobles         827           Carver         99         Norman         66           Cass         30         Olmsted         123           Chispewa         105         Otter Tail         39           Chisago         43         Pennington         52           Clay         129         Pine         45           Chata         170         Pipestone         181           Cook         11         Rolk         Ra <td>Aitkin</td> <td>28</td> <td>Martin</td> <td>107</td>	Aitkin	28	Martin	107
Betrami         62         Mille Lacs         32           Benton         86         Morrison         32           Big Stone         58         Mower         288           Blue Earth         153         Murray         158           Brown         40         Nicollet         117           Carton         46         Nobles         827           Carver         99         Norman         66           Carver         99         Norman         66           Cass         30         Olmsted         123           Chisago         43         Pennington         52           Clay         129         Pine         45           Cook         11         Polk         54           Cottonwood         170         Pope         50           Crow Wing         44         Ramsey         154	Anoka	120	McLeod	79
Benton         86         Morrison         32           Big Stone         58         Mower         288           Blue Earth         153         Murray         158           Brown         40         Nicollet         117           Carlon         46         Nobles         827           Carver         99         Norman         66           Cass         30         Olmsted         123           Chispewa         105         Otter Tail         39           Chisago         43         Pennington         52           Clay         129         Pine         45           Clay         129         Pine         45           Clay         17         Pipestone         181           Cook         11         Polk         54           Cottonwood         170         Pope         50           Crow Wing         44         Ramsey         154           Dakota         121         Red Lake         67           Douglas         39         Renville         47           Faribault         71         Rice         167           Fillmore         37         Rock	Becker	50	Meeker	39
Big Stone         58         Mower         288           Blue Earth         153         Murray         158           Brown         40         Nicollet         117           Carton         46         Nobles         827           Carver         99         Norman         66           Cass         30         Olmsted         123           Chippewa         105         Otter Tail         39           Chisago         43         Pennington         52           Clay         129         Pine         45           Clearwater         17         Pipestone         181           Cook         11         Polk         54           Cottonwood         170         Pope         50           Crow Wing         44         Ramsey         154           Dakota         121         Red Lake         67           Douglas         39         Renville         47           Faribault         71         Rice         167           Fillmore         37         Rock         99           Freeborn         124         Roseau         38           Goodhue         50         Scott <td>Beltrami</td> <td>62</td> <td>Mille Lacs</td> <td>32</td>	Beltrami	62	Mille Lacs	32
Blue Earth         153         Murray         158           Brown         40         Nicollet         117           Carlton         46         Nobles         827           Carver         99         Norman         66           Cass         30         Olmsted         123           Chippewa         105         Otter Tail         39           Chisago         43         Pennington         52           Clay         129         Pine         45           Clearwater         17         Pipestone         181           Cook         11         Polk         54           Cottonwood         170         Pope         50           Crow Wing         44         Ramsey         154           Dakota         121         Red Lake         67           Dadge         69         Redwood         26           Foodge         69         Redwood         26           Faribault         71         Rice         167           Fillmore         37         Rock         99           Freeborn         124         Roseau         38           Goodhue         50         Scott	Benton	86	Morrison	32
Brown         40         Nicollet         117           Carlton         46         Nobles         827           Carver         99         Norman         66           Cass         30         Olmsted         123           Chippewa         105         Otter Tail         39           Chisago         43         Pennington         52           Clay         129         Pine         45           Clay         129         Pine         45           Clearwater         17         Pipestone         181           Cook         11         Polk         54           Cattonwood         170         Pope         50           Crow Wing         44         Ramsey         154           Dakota         121         Red Lake         67           Dodge         69         Redwood         26           Douglas         39         Renville         47           Faribault         71         Rice         167           Fillmore         37         Rock         99           Freeborn         124         Roseau         38           Goodhue         50         Scott         <	Big Stone	58	Mower	288
Carton         46         Nobles         827           Carver         99         Norman         66           Cass         30         Olmsted         123           Chippewa         105         Otter Tail         39           Chisago         43         Pennington         52           Clay         129         Pine         45           Clearwater         17         Pipestone         181           Cook         11         Polk         54           Cattonwood         170         Pope         50           Crow Wing         44         Ramsey         154           Dakota         121         Red Lake         67           Dodge         69         Redwood         26           Douglas         39         Renville         47           Faribault         71         Rice         167           Fillmore         37         Rock         99           Freeborn         124         Roseau         38           Goodhue         50         Scott         124           Hennepin         170         Sibley         66           Houston         34         St. Louis	Blue Earth	153	Murray	158
Carver         99         Norman         66           Cass         30         Olmsted         123           Chippewa         105         Otter Tail         39           Chisago         43         Pennington         52           Clay         129         Pine         45           Cook         11         Polk         54           Cook         170         Pope         50           Crow Wing         44         Ramsey         154           Dadge         69         Redwood         26           Douglas         39         Renville         47           Faribault         71         Rice         167           Fre	Brown	40	Nicollet	117
Cass         30         Olmsted         123           Chippewa         105         Otter Tail         39           Chisago         43         Pennington         52           Clay         129         Pine         45           Clay         19         Pill         54           Cook         11         Polk         54           Cook         120         Polk         54           Cook         121         Red Lake         67           Dodge         69         Redwood         26           Douglas         39         Renville         47           Faribault         71         Rice         167           Fillmore         37         Rock         99           Freeborn         124         Roseau         38           G	Carlton	46	Nobles	827
Chippewa         105         Otter Tail         39           Chisago         43         Pennington         52           Clay         129         Pine         45           Clearwater         17         Pipestone         181           Cook         11         Polk         54           Cottonwood         170         Pope         50           Crow Wing         44         Ramsey         154           Dakota         121         Red Lake         67           Dodge         69         Redwood         26           Douglas         39         Renville         47           Faribault         71         Rice         167           Fillmore         37         Rock         99           Freeborn         124         Roseau         38           Goodhue         50         Scott         124           Grant         93         Sherburne         86           Hennepin         170         Sibley         66           Houston         34         St. Louis         35           Isanti         40         Steele         103           Isanti         40         Steele	Carver	99	Norman	66
Chisago         43         Pennington         52           Clay         129         Pine         45           Clearwater         17         Pipestone         181           Cook         11         Polk         54           Cottonwood         170         Pope         50           Crow Wing         44         Ramsey         154           Dakota         121         Red Lake         67           Dodge         69         Redwood         26           Douglas         39         Renville         47           Faribault         71         Rice         167           Fillmore         37         Rock         99           Freeborn         124         Roseau         38           Goodhue         50         Scott         124           Grant         93         Sherburne         86           Hennepin         170         Sibley         66           Houston         34         St. Louis         35           Hubbard         19         Stearns         193           Isanti         40         Steele         103           Itasca         34         Stevens	Cass	30	Olmsted	123
Clay         129         Pine         45           Clearwater         17         Pipestone         181           Cook         11         Polk         54           Cottonwood         170         Pope         50           Crow Wing         44         Ramsey         154           Dakota         121         Red Lake         67           Dodge         69         Redwood         26           Douglas         39         Renville         47           Faribault         71         Rice         167           Fillmore         37         Rock         99           Freeborn         124         Roseau         38           Goodhue         50         Scott         124           Grant         93         Sherburne         86           Hennepin         170         Sibley         66           Houston         34         St. Louis         35           Hubbard         19         Stearns         193           Isanti         40         Steele         103           Itasca         34         Stevens         22           Jackson         87         Swift	Chippewa	105	Otter Tail	39
Clearwater         17         Pipestone         181           Cook         11         Polk         54           Cottonwood         170         Pope         50           Crow Wing         44         Ramsey         154           Dakota         121         Red Lake         67           Dodge         69         Redwood         26           Douglas         39         Renville         47           Faribault         71         Rice         167           Fillmore         37         Rock         99           Freeborn         124         Roseau         38           Goodhue         50         Scott         124           Grant         93         Sherburne         86           Hennepin         170         Sibley         66           Houston         34         St. Louis         35           Hubbard         19         Stearns         193           Isanti         40         Steele         103           Itasca         34         Stevens         22           Jackson         87         Swift         62           Kanabec         30         Todd	Chisago	43	Pennington	52
Cook         11         Polk         54           Cottonwood         170         Pope         50           Crow Wing         44         Ramsey         154           Dakota         121         Red Lake         67           Dodge         69         Redwood         26           Douglas         39         Renville         47           Faribault         71         Rice         167           Fillmore         37         Rock         99           Freeborn         124         Roseau         38           Goodhue         50         Scott         124           Grant         93         Sherburne         86           Hennepin         170         Sibley         66           Houston         34         St. Louis         35           Hubbard         19         Stearns         193           Isanti         40         Steele         103           Itasca         34         Stevens         22           Jackson         87         Swift         62           Kanabec         30         Todd         178           Kanabec         30         Todd         1	Clay	129	Pine	45
Cottonwood         170         Pope         50           Crow Wing         44         Ramsey         154           Dakota         121         Red Lake         67           Dodge         69         Redwood         26           Douglas         39         Renville         47           Faribault         71         Rice         167           Fillmore         37         Rock         99           Freeborn         124         Roseau         38           Goodhue         50         Scott         124           Grant         93         Sherburne         86           Hennepin         170         Sibley         66           Houston         34         St. Louis         35           Hubbard         19         Stearns         193           Isanti         40         Steele         103           Itasca         34         Stevens         22           Jackson         87         Swift         62           Kanabec         30         Todd         178           Kandiyohi         177         Traverse         57           Kittson         7         Wabasha	Clearwater	17	Pipestone	181
Crow Wing         44         Ramsey         154           Dakota         121         Red Lake         67           Dodge         69         Redwood         26           Douglas         39         Renville         47           Faribault         71         Rice         167           Fillmore         37         Rock         99           Freeborn         124         Roseau         38           Goodhue         50         Scott         124           Grant         93         Sherburne         86           Hennepin         170         Sibley         66           Houston         34         St. Louis         35           Hubbard         19         Stearns         193           Isanti         40         Steele         103           Itasca         34         Stevens         22           Jackson         87         Swift         62           Kanabec         30         Todd         178           Kandiyohi         177         Traverse         57           Kittson         7         Wabasha         50           Kocchiching         66         Wadena	Cook	11	Polk	54
Dakota         121         Red Lake         67           Dodge         69         Redwood         26           Douglas         39         Renville         47           Faribault         71         Rice         167           Fillmore         37         Rock         99           Freeborn         124         Roseau         38           Goodhue         50         Scott         124           Grant         93         Sherburne         86           Hennepin         170         Sibley         66           Houston         34         St. Louis         35           Hubbard         19         Stearns         193           Isanti         40         Steele         103           Itasca         34         Stevens         22           Jackson         87         Swift         62           Kanabec         30         Todd         178           Kandiyohi         177         Traverse         57           Kittson         7         Wabasha         50           Kocchiching         66         Wadena         23           Lake         24         Washington	Cottonwood	170	Pope	50
Dodge         69         Redwood         26           Douglas         39         Renville         47           Faribault         71         Rice         167           Fillmore         37         Rock         99           Freeborn         124         Roseau         38           Goodhue         50         Scott         124           Grant         93         Sherburne         86           Hennepin         170         Sibley         66           Houston         34         St. Louis         35           Hubbard         19         Stearns         193           Isanti         40         Steele         103           Itasca         34         Stevens         22           Jackson         87         Swift         62           Kanabec         30         Todd         178           Kandiyohi         177         Traverse         57           Kittson         7         Wabasha         50           Koochiching         66         Wadena         23           Lake         24         Washington         98           Lake of the Woods         18         Waton	Crow Wing	44	Ramsey	154
Bouglas         39         Renville         47           Faribault         71         Rice         167           Fillmore         37         Rock         99           Freeborn         124         Roseau         38           Goodhue         50         Scott         124           Grant         93         Sherburne         86           Hennepin         170         Sibley         66           Houston         34         St. Louis         35           Hubbard         19         Stearns         193           Isanti         40         Steele         103           Itasca         34         Stevens         22           Jackson         87         Swift         62           Kanabec         30         Todd         178           Kandiyohi         177         Traverse         57           Kittson         7         Wabasha         50           Koochiching         66         Wadena         23           Lac qui Parle         15         Waseca         103           Lake         24         Washington         98           Lake of the Woods         18         <	Dakota	121	Red Lake	67
Faribault         71         Rice         167           Fillmore         37         Rock         99           Freeborn         124         Roseau         38           Goodhue         50         Scott         124           Grant         93         Sherburne         86           Hennepin         170         Sibley         66           Houston         34         St. Louis         35           Hubbard         19         Stearns         193           Isanti         40         Steele         103           Isasca         34         Stevens         22           Jackson         87         Swift         62           Kanabec         30         Todd         178           Kandiyohi         177         Traverse         57           Kittson         7         Wabasha         50           Koochiching         66         Wadena         23           Lac qui Parle         15         Waseca         103           Lake         24         Washington         98           Lake of the Woods         18         Watonwan         360           Le Sueur         102	Dodge	69	Redwood	26
Fillmore         37         Rock         99           Freeborn         124         Roseau         38           Goodhue         50         Scott         124           Grant         93         Sherburne         86           Hennepin         170         Sibley         66           Houston         34         St. Louis         35           Hubbard         19         Stearns         193           Isanti         40         Steele         103           Itasca         34         Stevens         22           Jackson         87         Swift         62           Kanabec         30         Todd         178           Kandiyohi         177         Traverse         57           Kittson         7         Wabasha         50           Koochiching         66         Wadena         23           Lac qui Parle         15         Waseca         103           Lake         24         Washington         98           Lake of the Woods         18         Watonwan         360           Le Sueur         102         Wilkin         65           Lincoln         109	Douglas	39	Renville	47
Freeborn         124         Roseau         38           Goodhue         50         Scott         124           Grant         93         Sherburne         86           Hennepin         170         Sibley         66           Houston         34         St. Louis         35           Hubbard         19         Stearns         193           Isanti         40         Steele         103           Itasca         34         Stevens         22           Jackson         87         Swift         62           Kanabec         30         Todd         178           Kandiyohi         177         Traverse         57           Kittson         7         Wabasha         50           Koochiching         66         Wadena         23           Lac qui Parle         15         Waseca         103           Lake         24         Washington         98           Lake of the Woods         18         Watonwan         360           Le Sueur         102         Wilkin         65           Lincoln         109         Winona         56           Lyon         169	Faribault	71	Rice	167
Goodhue         50         Scott         124           Grant         93         Sherburne         86           Hennepin         170         Sibley         66           Houston         34         St. Louis         35           Hubbard         19         Stearns         193           Isanti         40         Steele         103           Itasca         34         Stevens         22           Jackson         87         Swift         62           Kanabec         30         Todd         178           Kandiyohi         177         Traverse         57           Kittson         7         Wabasha         50           Koochiching         66         Wadena         23           Lac qui Parle         15         Waseca         103           Lake         24         Washington         98           Lake of the Woods         18         Watonwan         360           Le Sueur         102         Wilkin         65           Lincoln         109         Winona         56           Lyon         169         Wright         77           Mahnomen         56	Fillmore	37	Rock	99
Grant         93         Sherburne         86           Hennepin         170         Sibley         66           Houston         34         St. Louis         35           Hubbard         19         Stearns         193           Isanti         40         Steele         103           Itasca         34         Stevens         22           Jackson         87         Swift         62           Kanabec         30         Todd         178           Kandiyohi         177         Traverse         57           Kittson         7         Wabasha         50           Koochiching         66         Wadena         23           Lac qui Parle         15         Waseca         103           Lake         24         Washington         98           Lake of the Woods         18         Watonwan         360           Le Sueur         102         Wilkin         65           Lincoln         109         Winona         56           Lyon         169         Wright         77           Mahnomen         56         Yellow Medicine         58	Freeborn	124	Roseau	38
Hennepin         170         Sibley         66           Houston         34         St. Louis         35           Hubbard         19         Stearns         193           Isanti         40         Steele         103           Itasca         34         Stevens         22           Jackson         87         Swift         62           Kanabec         30         Todd         178           Kandiyohi         177         Traverse         57           Kittson         7         Wabasha         50           Koochiching         66         Wadena         23           Lac qui Parle         15         Waseca         103           Lake         24         Washington         98           Lake of the Woods         18         Watonwan         360           Le Sueur         102         Wilkin         65           Lincoln         109         Winona         56           Lyon         169         Wright         77           Mahnomen         56         Yellow Medicine         58           Marshall         32         Tellow Medicine         100	Goodhue	50	Scott	124
Houston 34 St. Louis 35 Hubbard 19 Stearns 193 Isanti 40 Steele 103 Itasca 34 Stevens 22 Jackson 87 Swift 62 Kanabec 30 Todd 178 Kandiyohi 177 Traverse 57 Kittson 7 Wabasha 50 Kocchiching 66 Wadena 23 Lac qui Parle 15 Waseca 103 Lake 24 Washington 98 Lake of the Woods 18 Watonwan 360 Le Sueur 102 Wilkin 65 Lincoln 109 Winona 56 Lyon 169 Wright 77 Mahnomen 56 Yellow Medicine 58 Marshall 32	Grant	93	Sherburne	86
Hubbard         19         Stearns         193           Isanti         40         Steele         103           Itasca         34         Stevens         22           Jackson         87         Swift         62           Kanabec         30         Todd         178           Kandiyohi         177         Traverse         57           Kittson         7         Wabasha         50           Koochiching         66         Wadena         23           Lac qui Parle         15         Waseca         103           Lake         24         Washington         98           Lake of the Woods         18         Watonwan         360           Le Sueur         102         Wilkin         65           Lincoln         109         Winona         56           Lyon         169         Wright         77           Mahnomen         56         Yellow Medicine         58           Marshall         32         Toda         Toda	Hennepin	170	Sibley	66
Isanti     40     Steele     103       Itasca     34     Stevens     22       Jackson     87     Swift     62       Kanabec     30     Todd     178       Kandiyohi     177     Traverse     57       Kittson     7     Wabasha     50       Koochiching     66     Wadena     23       Lac qui Parle     15     Waseca     103       Lake     24     Washington     98       Lake of the Woods     18     Watonwan     360       Le Sueur     102     Wilkin     65       Lincoln     109     Winona     56       Lyon     169     Wright     77       Mahnomen     56     Yellow Medicine     58       Marshall     32     Todd     103	Houston	34	St. Louis	35
Itasca         34         Stevens         22           Jackson         87         Swift         62           Kanabec         30         Todd         178           Kandiyohi         177         Traverse         57           Kittson         7         Wabasha         50           Koochiching         66         Wadena         23           Lac qui Parle         15         Waseca         103           Lake         24         Washington         98           Lake of the Woods         18         Watonwan         360           Le Sueur         102         Wilkin         65           Lincoln         109         Winona         56           Lyon         169         Wright         77           Mahnomen         56         Yellow Medicine         58           Marshall         32         Toda         Toda	Hubbard	19	Stearns	193
Jackson         87         Swift         62           Kanabec         30         Todd         178           Kandiyohi         177         Traverse         57           Kittson         7         Wabasha         50           Koochiching         66         Wadena         23           Lac qui Parle         15         Waseca         103           Lake         24         Washington         98           Lake of the Woods         18         Watonwan         360           Le Sueur         102         Wilkin         65           Lincoln         109         Winona         56           Lyon         169         Wright         77           Mahnomen         56         Yellow Medicine         58           Marshall         32         Todd         178	Isanti	40	Steele	103
Kanabec         30         Todd         178           Kandiyohi         177         Traverse         57           Kittson         7         Wabasha         50           Koochiching         66         Wadena         23           Lac qui Parle         15         Waseca         103           Lake         24         Washington         98           Lake of the Woods         18         Watonwan         360           Le Sueur         102         Wilkin         65           Lincoln         109         Winona         56           Lyon         169         Wright         77           Mahnomen         56         Yellow Medicine         58           Marshall         32	Itasca	34	Stevens	22
Kandiyohi         177         Traverse         57           Kittson         7         Wabasha         50           Koochiching         66         Wadena         23           Lac qui Parle         15         Waseca         103           Lake         24         Washington         98           Lake of the Woods         18         Watonwan         360           Le Sueur         102         Wilkin         65           Lincoln         109         Winona         56           Lyon         169         Wright         77           Mahnomen         56         Yellow Medicine         58           Marshall         32         Image: Control of the property of the pr	Jackson	87	Swift	62
Kittson         7         Wabasha         50           Koochiching         66         Wadena         23           Lac qui Parle         15         Waseca         103           Lake         24         Washington         98           Lake of the Woods         18         Watonwan         360           Le Sueur         102         Wilkin         65           Lincoln         109         Winona         56           Lyon         169         Wright         77           Mahnomen         56         Yellow Medicine         58           Marshall         32         Image: Control of the property of the pro	Kanabec	30	Todd	178
Koochiching         66         Wadena         23           Lac qui Parle         15         Waseca         103           Lake         24         Washington         98           Lake of the Woods         18         Watonwan         360           Le Sueur         102         Wilkin         65           Lincoln         109         Winona         56           Lyon         169         Wright         77           Mahnomen         56         Yellow Medicine         58           Marshall         32         Tellow Medicine         100	Kandiyohi	177	Traverse	57
Lac qui Parle     15     Waseca     103       Lake     24     Washington     98       Lake of the Woods     18     Watonwan     360       Le Sueur     102     Wilkin     65       Lincoln     109     Winona     56       Lyon     169     Wright     77       Mahnomen     56     Yellow Medicine     58       Marshall     32     Image: Control of the part of the p	Kittson	7	Wabasha	50
Lake     24     Washington     98       Lake of the Woods     18     Watonwan     360       Le Sueur     102     Wilkin     65       Lincoln     109     Winona     56       Lyon     169     Wright     77       Mahnomen     56     Yellow Medicine     58       Marshall     32     Section of the school of	Koochiching	66	Wadena	23
Lake of the Woods     18     Watonwan     360       Le Sueur     102     Wilkin     65       Lincoln     109     Winona     56       Lyon     169     Wright     77       Mahnomen     56     Yellow Medicine     58       Marshall     32	Lac qui Parle	15	Waseca	103
Le Sueur     102     Wilkin     65       Lincoln     109     Winona     56       Lyon     169     Wright     77       Mahnomen     56     Yellow Medicine     58       Marshall     32	Lake	24	Washington	98
Lincoln     109     Winona     56       Lyon     169     Wright     77       Mahnomen     56     Yellow Medicine     58       Marshall     32     Section 1	Lake of the Woods	18	Watonwan	360
Lyon         169         Wright         77           Mahnomen         56         Yellow Medicine         58           Marshall         32         Image: Control of the property of the pro	Le Sueur	102	Wilkin	65
Mahnomen         56         Yellow Medicine         58           Marshall         32         32	Lincoln	109	Winona	56
Marshall 32	Lyon	169	Wright	77
	Mahnomen	56	Yellow Medicine	58

## Weekly Case Rate by County of Residence

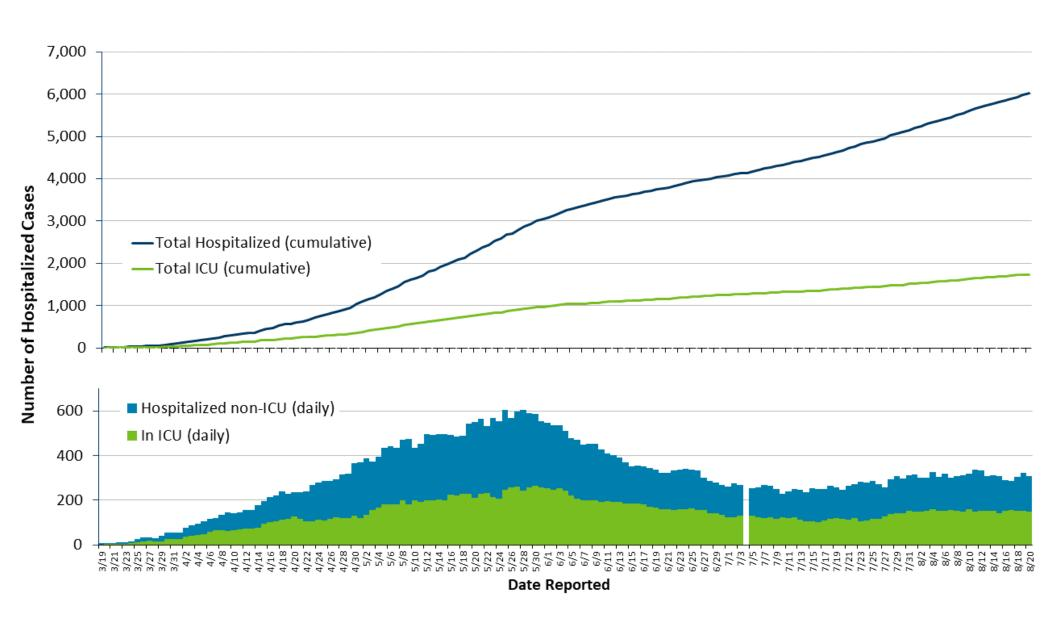
Number of cases by county of residence in Minnesota per 10,000 people by week of specimen collection.



Downloadable CSV file of current data for these maps is provided at: Minnesota COVID-19 Weekly Report (https://www.health.state.mn.us/diseases/coronavirus/stats/index.html)

# Hospitalizations, ICU Hospitalizations



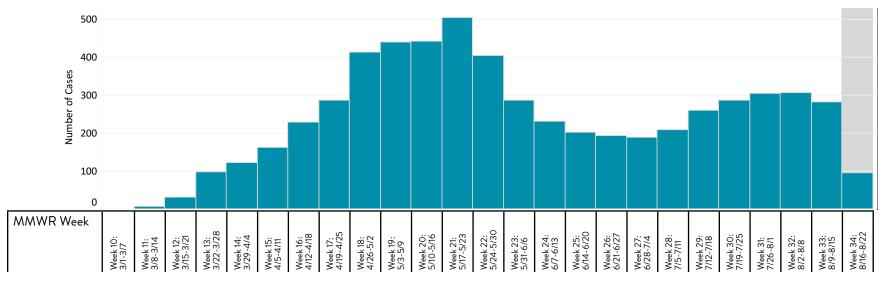


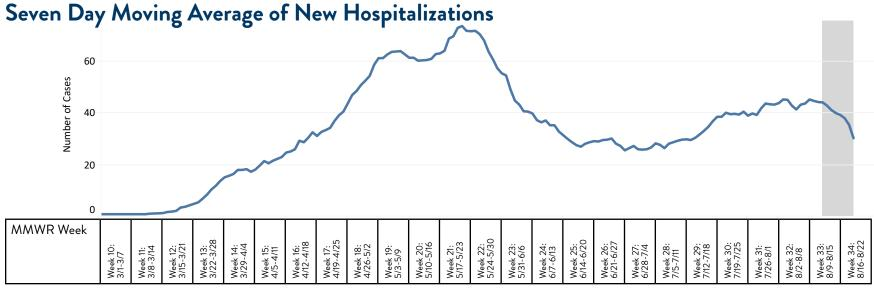
<sup>■</sup> Tables of current data: Minnesota Situation Update for Coronavirus Disease 2019 (COVID-19) (https://www.health.state.mn.us/diseases/coronavirus/situation.html)

# Hospitalizations by Week, 7-Day Average

Laboratory confirmed cases by week of initial hospitalization, and 7-day moving average of new hospitalizations.

### New Hospitalization by Week First Hospital Admission

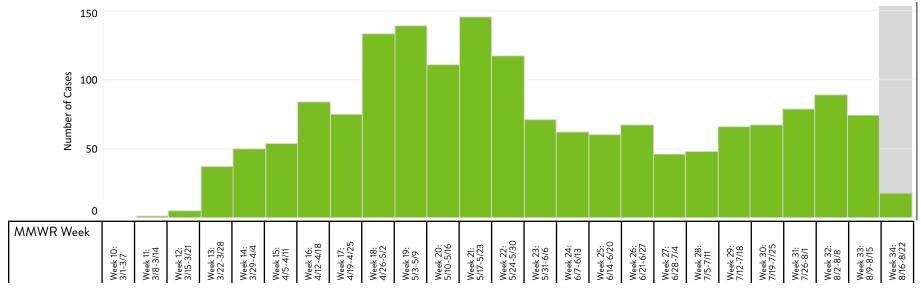


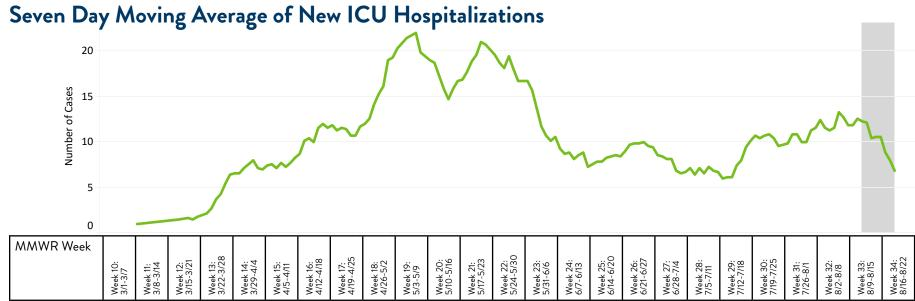


# ICU Hospitalizations by Week, 7-Day Average

Laboratory confirmed cases by week of ICU hospital admission, and 7-day moving average of new ICU hospitalizations.

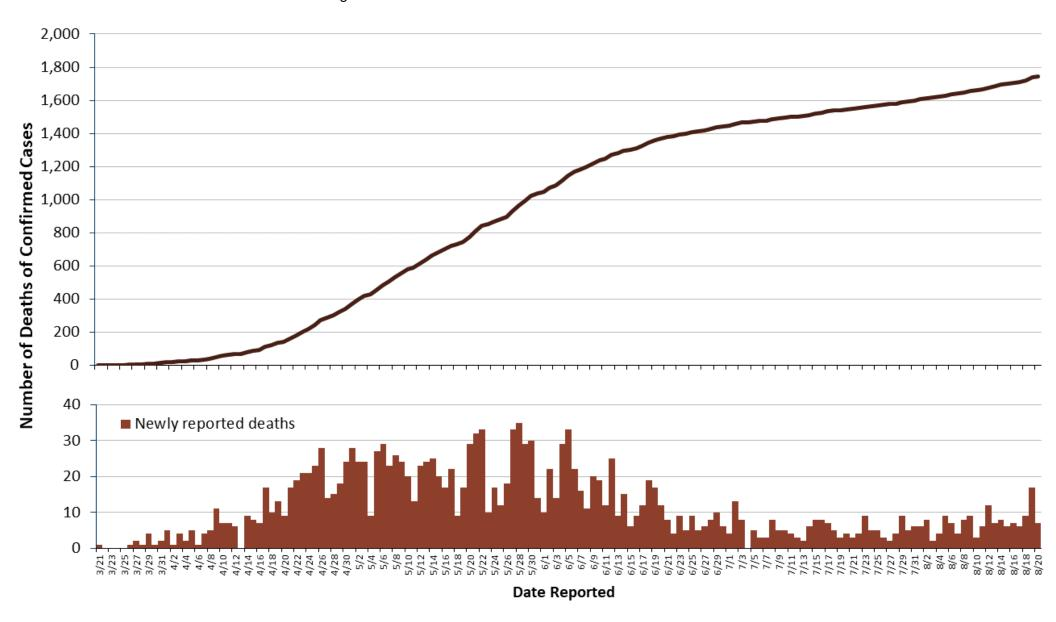
### New ICU Hospitalizations by Week of First ICU Hospital Admission





### **Deaths**

Deaths are confirmed deaths due to COVID-19, and have a positive laboratory-confirmed PCR test for SARS-CoV-2, and either COVID-19 is listed on the death certificate, or clinical history/autopsy findings that provide evidence that the death is related to COVID-19 without an alternative cause (i.e. drowning, homicide, trauma, etc.).

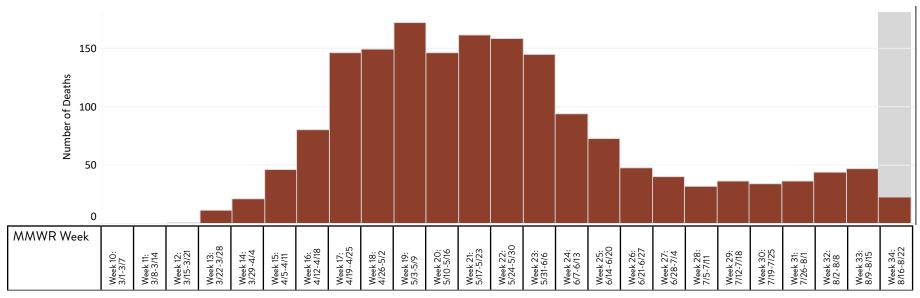


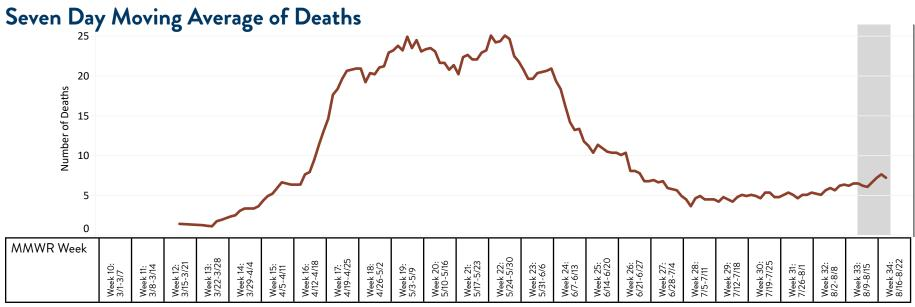
■ Tables of current data: Minnesota Situation Update for Coronavirus Disease 2019 (COVID-19) (https://www.health.state.mn.us/diseases/coronavirus/situation.html)

# Deaths by Week, 7-Day Average

Laboratory confirmed cases by week of death, and 7-day moving average of deaths.

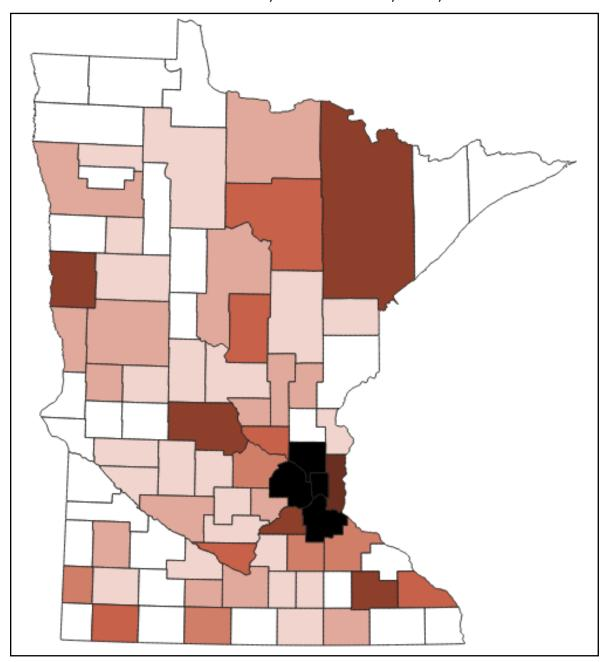






# Deaths by County of Residence

Cumulative number of deaths in laboratory confirmed cases by county of residence.



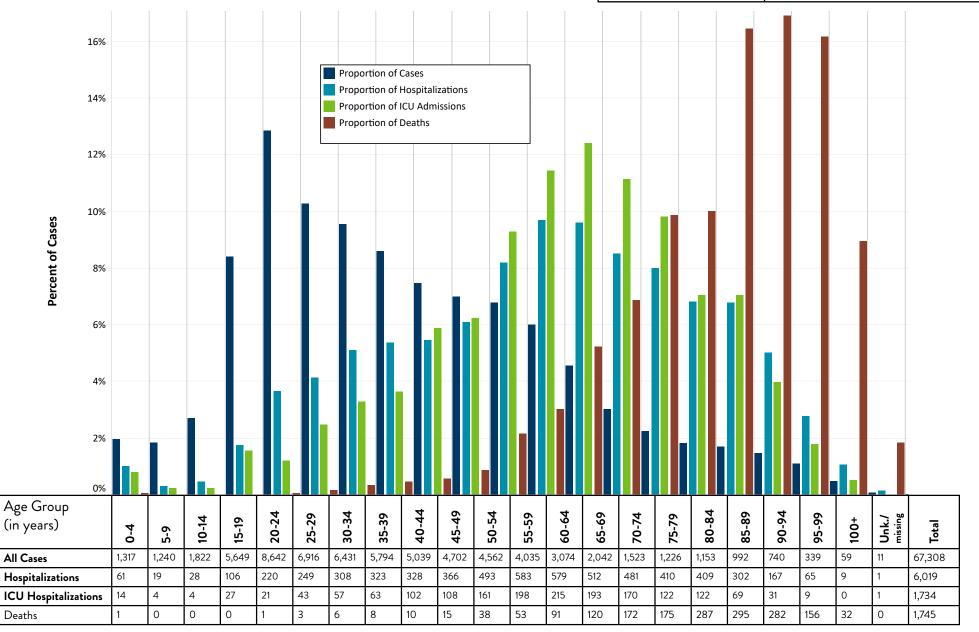
 Up to date data for this chart is provided in the Minnesota Situation Update for Coronavirus Disease 2019 (COVID-19) (https://www.health.state.mn.us/diseases/coronavirus/situation.html)

	Total Deaths (cumulative)		
County	Deaths	County	Deaths
Aitkin	1	Martin	6
Anoka	116	McLeod	1
Becker	1	Meeker	2
Beltrami	1	Mille Lacs	3
Benton	3	Morrison	1
Big Stone	0	Mower	3
Blue Earth	5	Murray	1
Brown	2	Nicollet	13
Carlton	1	Nobles	11
Carver	4	Norman	0
Cass	3	Olmsted	24
Chippewa	1	Otter Tail	4
Chisago	1	Pennington	1
Clay	40	Pine	0
Clearwater	0	Pipestone	9
Cook	0	Polk	4
Cottonwood	0	Pope	0
Crow Wing	15	Ramsey	280
Dakota	108	Red Lake	0
Dodge	0	Redwood	0
Douglas	1	Renville	5
Faribault	0	Rice	8
Fillmore	0	Rock	0
Freeborn	1	Roseau	0
Goodhue	9	Scott	25
Grant	4	Sherburne	11
Hennepin	860	Sibley	2
Houston	0	St. Louis	21
Hubbard	0	Stearns	21
Isanti	0	Steele	2
Itasca	12	Stevens	0
Jackson	0	Swift	1
Kanabec	4	Todd	2
Kandiyohi	1	Traverse	0
Kittson	0	Wabasha	0
Koochiching	3	Wadena	0
Lac qui Parle	0	Waseca	1
Lake	0	Washington	51
Lake of the Woods	0	Watonwan	3
Le Sueur	2	Wilkin	3
Lincoln	0	Winona	17
Lyon	3	Wright	6
Mahnomen	1	Yellow Medicine	0
Marshall	0	Unknown/missing	0
**************************************	<u> </u>	Juniouvilling	D 10

# Demographics: Age

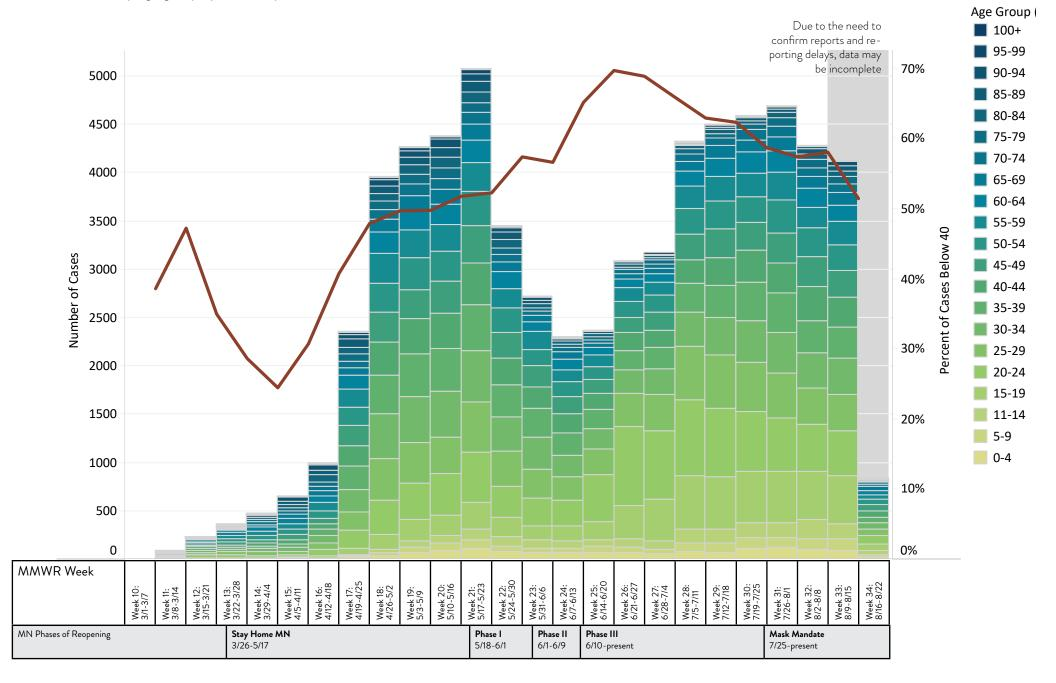
Age groups, median age, and range for confirmed cases.

	Median Age (Range) in Years
All Cases	36 (<1 month – 109)
Non-Hospitalized Cases	34 (<1 month - 109)
Hospitalizations	59 (<1 month - 105)
ICU Hospitalizations	61 (<1 month - 99)
Deaths	83 (<1 - 109)



# Number of Cases by Age Group and Specimen Collection Date

Confirmed cases by age group by date of specimen collection in Minnesota.



Downloadable CSV file of current data for this graph is provided at: Minnesota COVID-19 Weekly Report (https://www.health.state.mn.us/diseases/coronavirus/stats/index.html)

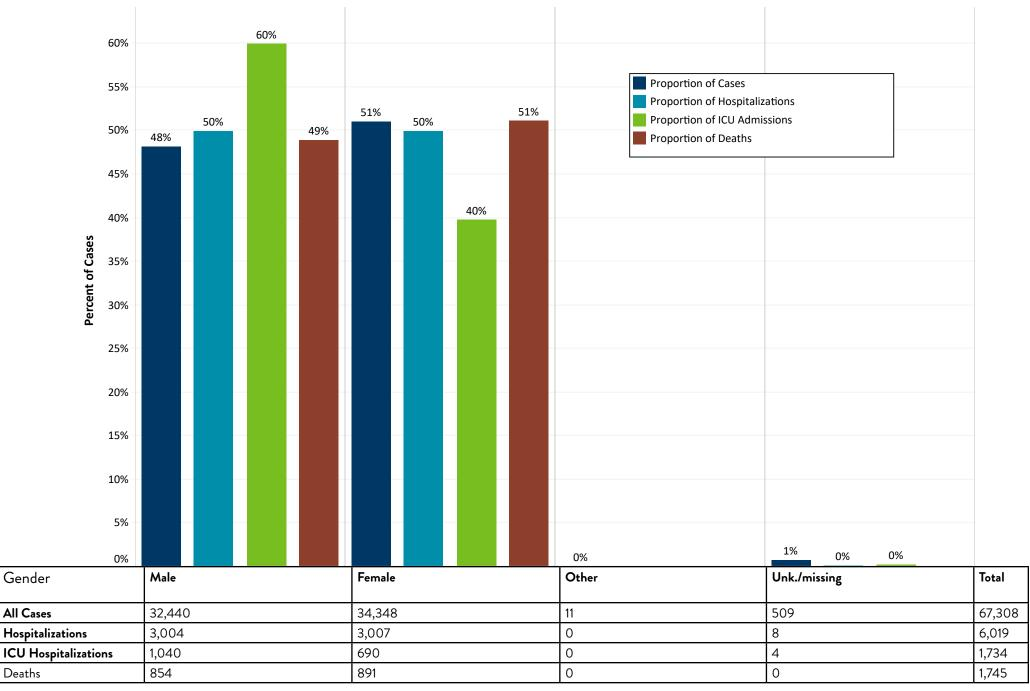
# Demographics: Gender

Gender

**All Cases** 

Deaths

Gender for confirmed cases. Gender is collected during case interview and is self-reported.



# Demographics: Race & Ethnicity

Race and ethnicity is reported during case interview. Individuals who report more than one race are categorized into the multiple race category.

All Cases

Deaths

Hospitalizations

**ICU** Hospitalizations

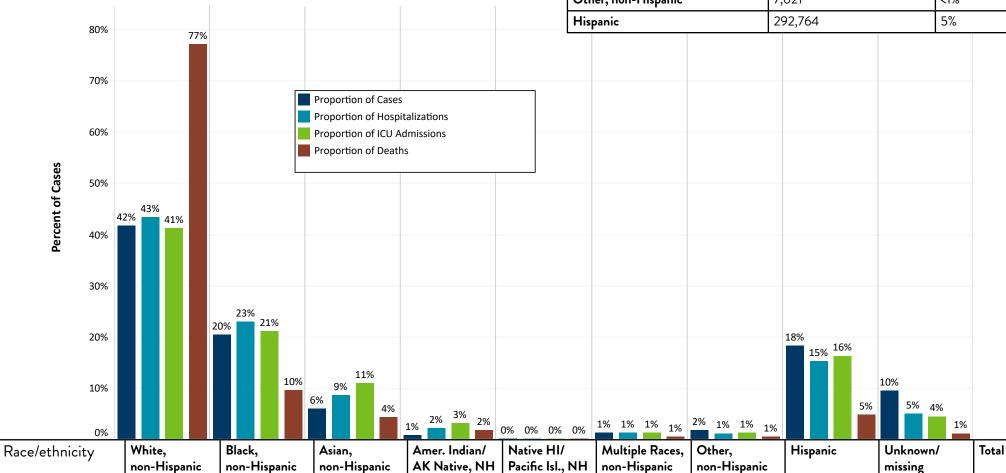
28,090

2,612

1,347

715

Race/Ethnicity	Minnesota Population (2018)	% of Population
White, non-Hispanic	4,438,071	80%
Black, non-Hispanic	336,505	6%
Asian, non-Hispanic	260,797	5%
American Indian/Alaska Native, non-Hispanic	53,168	1%
Native Hawaiian/Pacific Islander, non-Hispanic	1,799	<1%
Multiple Races, non-Hispanic	137,233	2%
Other, non-Hispanic	7,021	<1%
Hispanic	292,764	5%



112

9

2

842

77

22

1,246

69

24

12,286

921

284

83

6,422

305

78

536

126

54

32

3,982

518

190

75

13,792

1,382

365

169

67,308

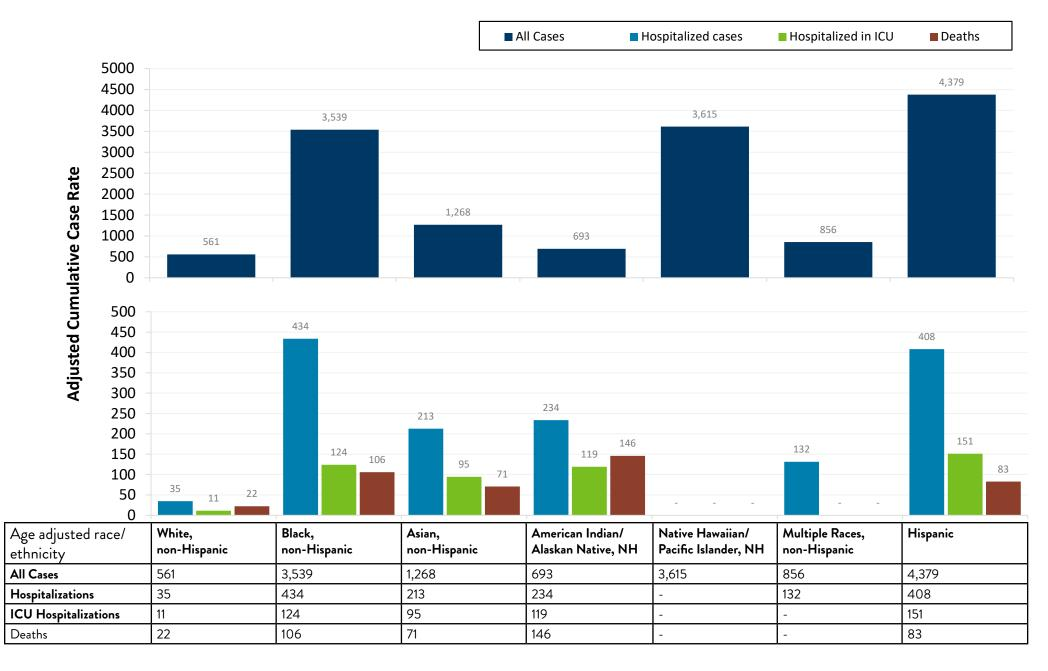
6,019

1,734

1,745

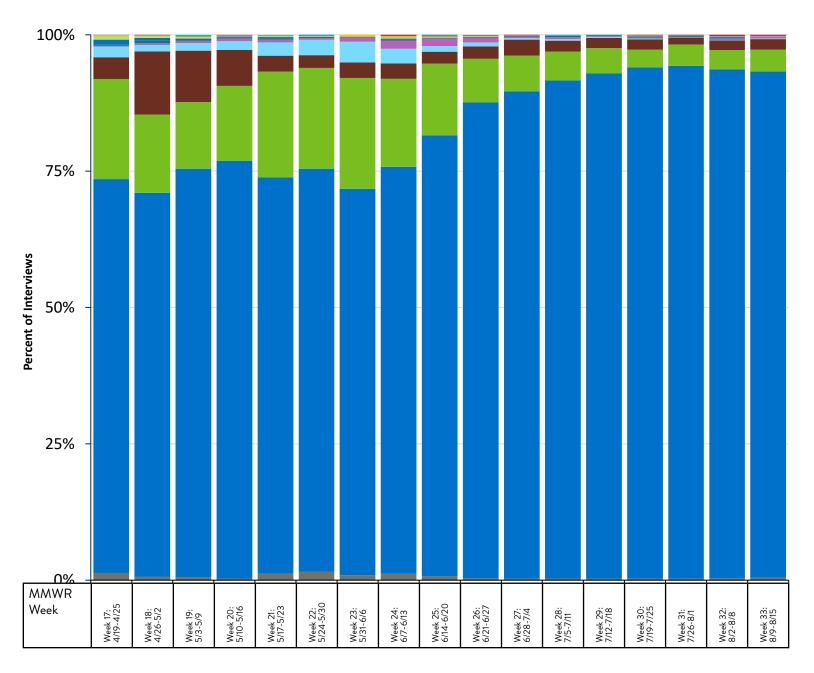
# Age-Adjusted Race & Ethnicity Rates

Age-adjusted rates allow us to compare rates for racial and ethnic groups that have very different age distributions in Minnesota; they essentially allow us to look at what the rates would be if the underlying population age distribution was the same for all races. Rates have been suppressed when total cases are less than 25. Cumulative case rate is the number of cases by race or ethnicity per 100,000 people in Minnesota.



# Demographics: Interview Language

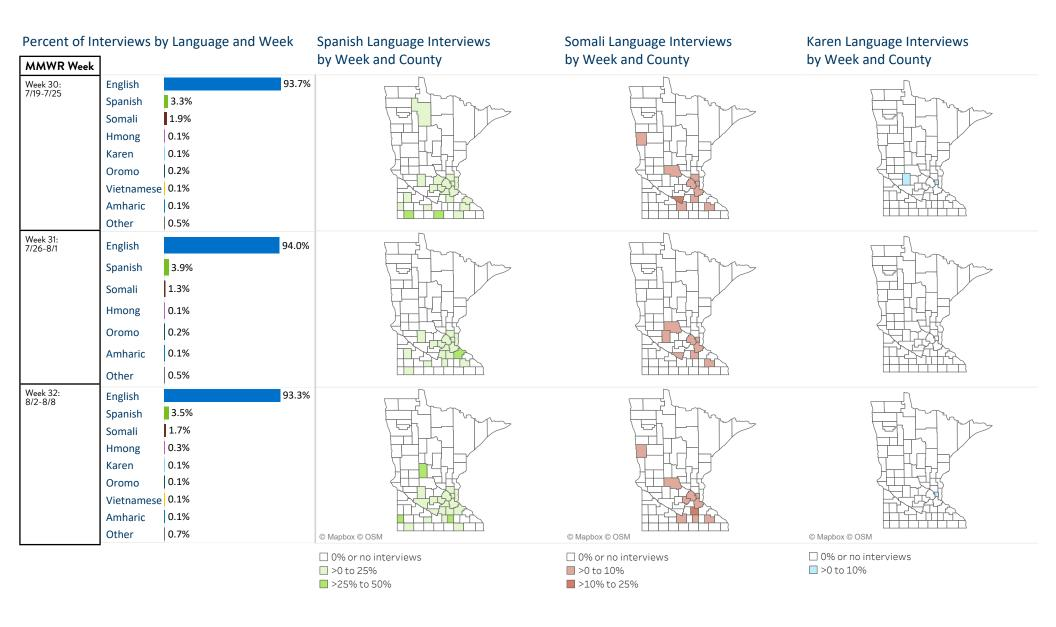
Language needs for cases interviewed by specimen collection date week. It is assumed that any interview recorded as not needing an interpreter was conducted in English.



Total % of
Interviews
<1%
<1%
<1%
<1%
<1%
<1%
<1%
<1%
<1%
1%
4%
11%
83%
1%

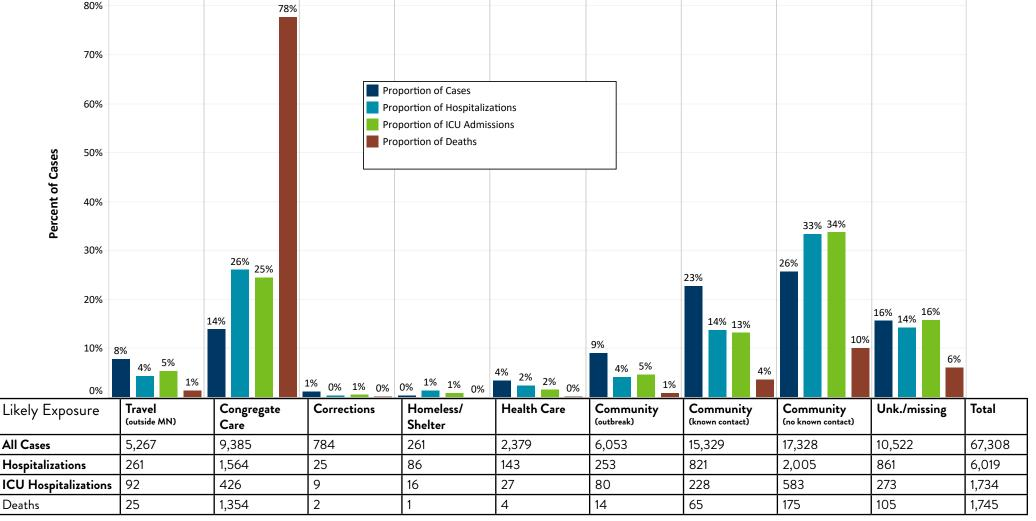
# Interview Language by County of Residence

Percent of interviews by language and week of specimen collection by county of residence.



# Likely Exposure

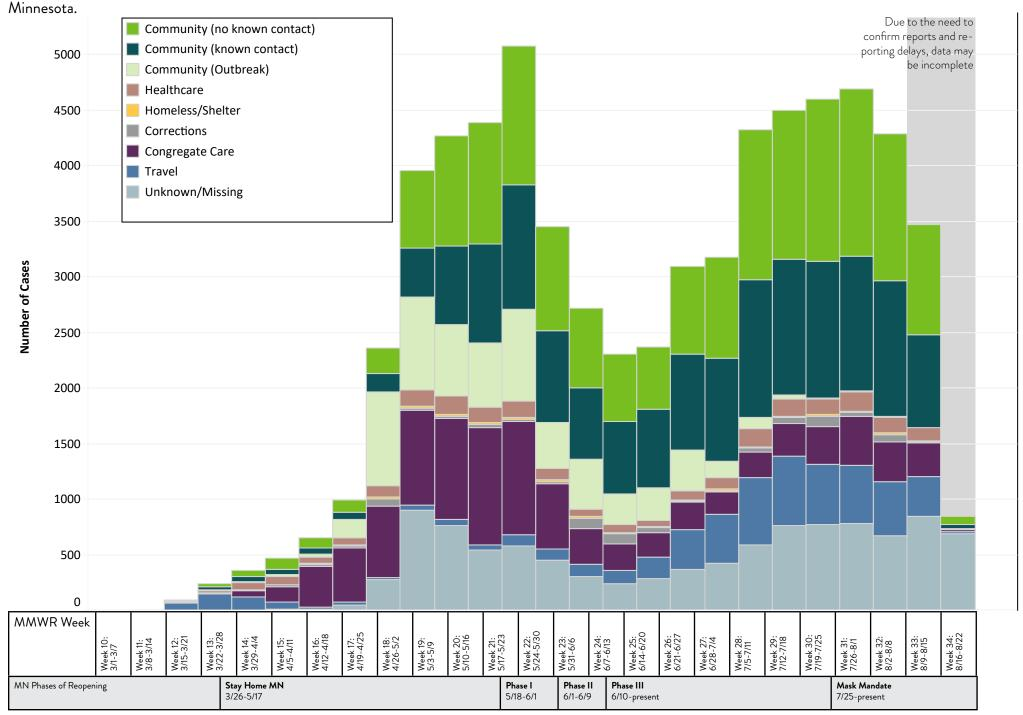
Exposure data is collected at case interview. Cases are categorized according to a hierarchy following the order of exposure type: outbreak, travel, LTC staff and residents, corrections, homeless shelter, acute health care, community-exposure with known contact, community-no known exposure.



- Community (outbreak): Case was exposed to a known outbreak setting in Minnesota that is not also a congregate living setting (e.g., long-term care, corrections, shelter) or health care setting. This includes restaurant/bars, sports, worksites that are not living settings, etc.
- Travel: Case traveled outside of Minnesota in the 2 weeks before illness.
- Congregate Care Setting: Residents, and staff who are not part of a non-congregate care setting outbreak and did not have an exposure to a positive household member. Congregate care settings include long-term care facilities (LTCF), assisted living facilities, group homes, or residential behavioral health (RBH) facilities.
- Corrections: Inmates who were exposed while incarcerated, and staff of a jail/prison setting who are not part of a non-corrections outbreak and did not have an exposure to a positive household member.
- Homeless/Shelter: Residents/guests, and staff who are not part of a non-shelter outbreak and did not have an exposure to a positive household member.
- Health Care: Patients who were part of nosocomial outbreaks, and staff who are not part of a non-acute health care setting outbreak and did not have an exposure to a positive household member.
- Community (known contact with confirmed case): Case has a known exposure to a positive case and does not fit into any of the previous categories.
- Community (unknown contact with confirmed case): Case has no known exposure to a positive case and does not fit into any of the previous categories.

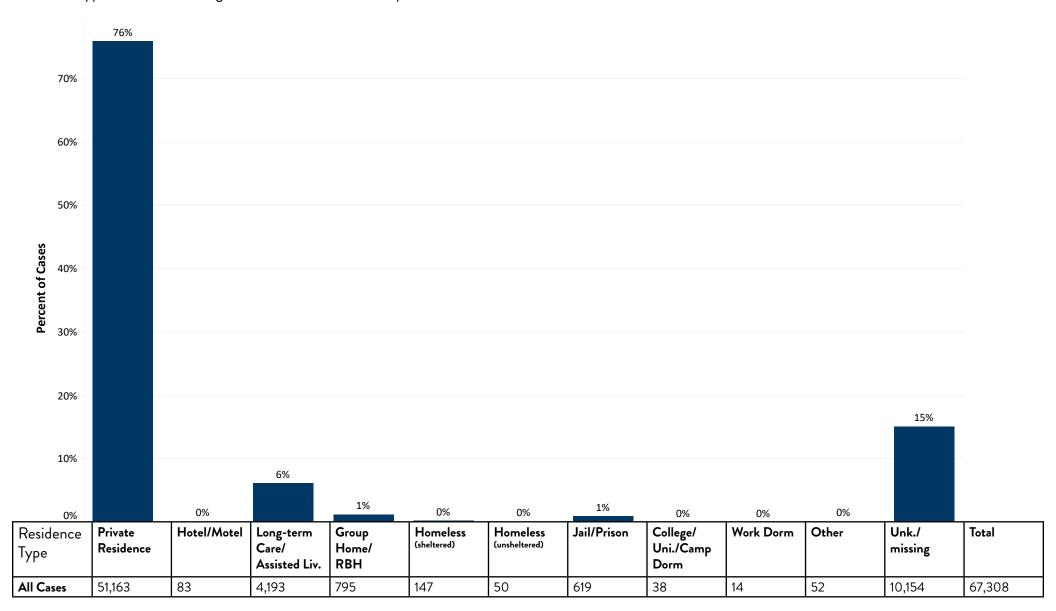
# Cases by Likely Exposure and Specimen Collection Date

Confirmed cases by likely exposure by specimen collection date. This chart shows how exposure to COVID-19 has changed over time during the pandemic in

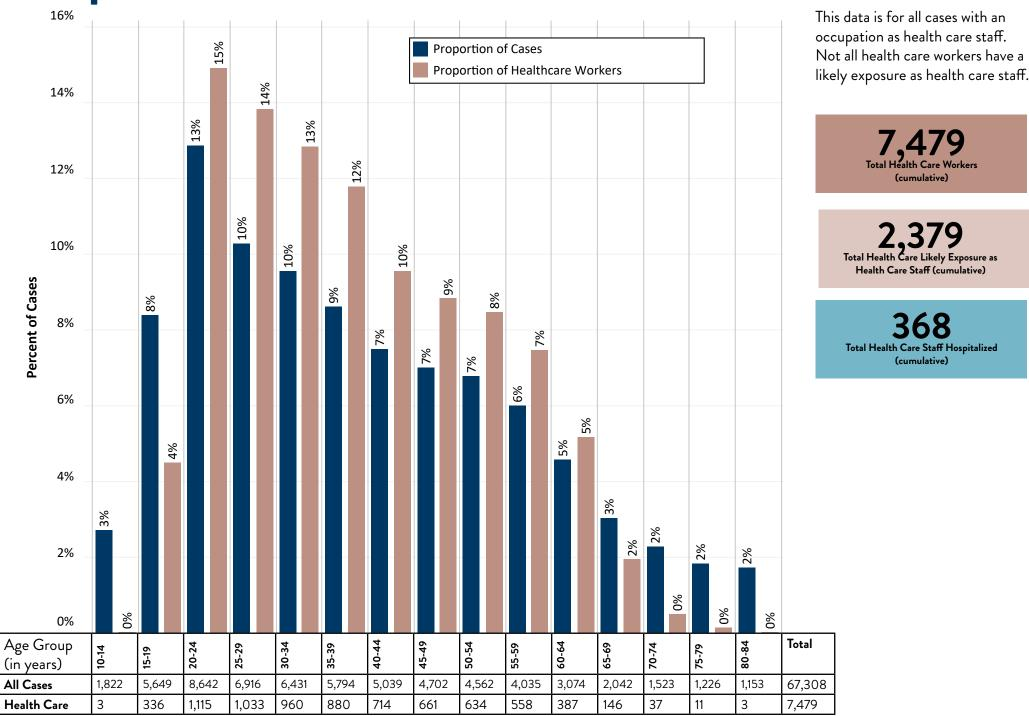


# Residence Type

Residence type is collected during case interview and is self-reported.

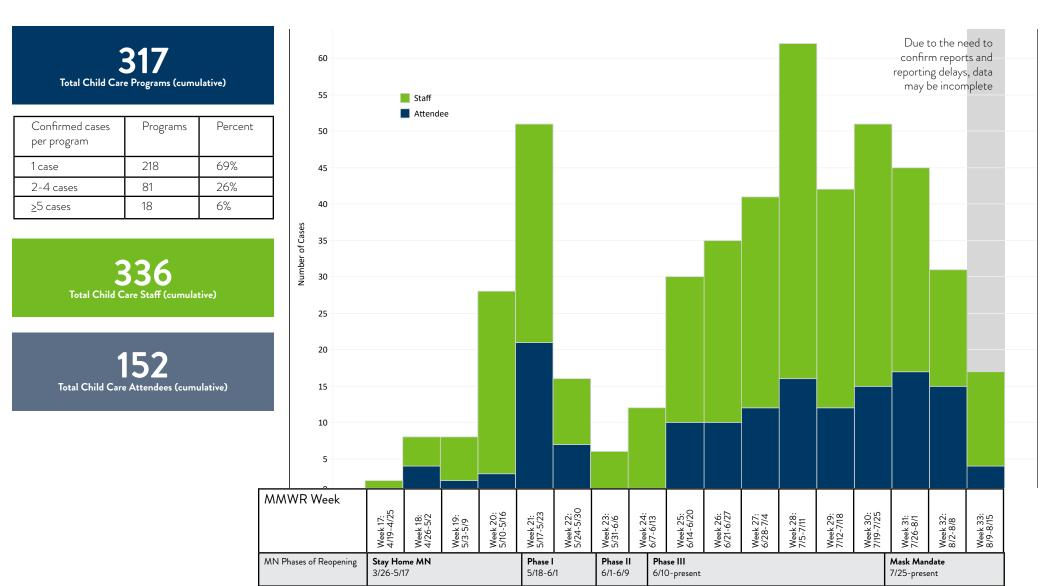


# Occupational Related Cases: Health Care



# Potential Exposure in Child Care Settings

Lab confirmed cases of COVID-19 with potential exposure in child care settings by specimen collection date. Confirmed cases include children and staff that attended a child care program while infectious, or who test positive and attended a child care program that reported a confirmed case in the past 28 days. Child care programs included: licensed child care centers, certified centers, summer day camps, and school-age care during peacetime emergency. Does not include in-home child cares.



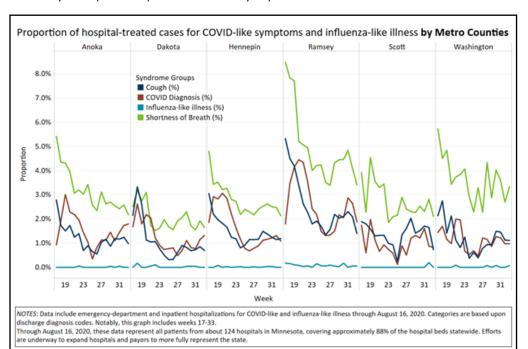
# Syndromic Surveillance

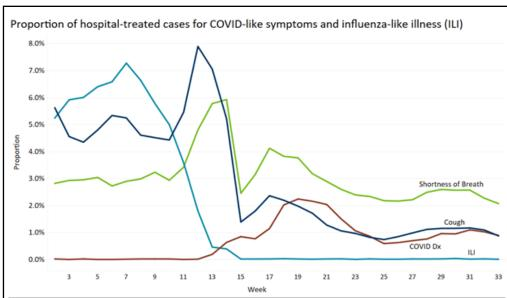
These syndromic surveillance data come from the Encounter Alert Service (EAS), which is utilizing an existing service to support and leverage the development of this activity. These data provide situational awareness to help inform public health decision making, resource allocation, and other actions.

Syndromic surveillance is a type of public health surveillance that uses near real-time data to help identify unusual activity that might need further investigation. These data help public health officials detect, monitor, and respond quickly to local public health threats and events of public health importance. The Minnesota Department of Health is currently using data on COVID-19-related symptoms and chief complaints reported during emergency department and inpatient hospital visits to identify trends. This data can provide an early signal that something is happening in a community with the outbreak even if case counts are not increasing at that time.

Data include emergency-department and inpatient hospital visits for COVID-like illness through August 16, 2020. Categories are based upon discharge diagnosis codes.

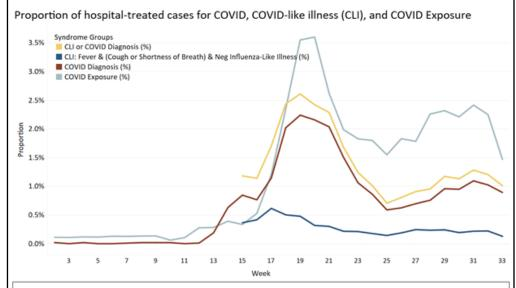
Through August 16, 2020, these data represent all patients from about 124 hospitals in Minnesota, covering approximately 88% of the hospital beds statewide. Efforts are underway to expand hospitals to more fully represent the state.





NOTES: Data include emergency-department and inpatient hospitalizations for COVID-like and influenza-like illness through August 16, 2020. Categories are based upon discharge diagnosis codes.

Through August 16, 2020, these data represent all patients from about 124 hospitals in Minnesota, covering approximately 88% of the hospital beds statewide. Efforts are underway to expand hospitals and payors to more fully represent the state.



NOTES: Data include emergency-department and inpatient hospitalizations for COVID-like and influenza-like illness through August 16, 2020. Categories are based upon discharge diagnosis codes. Due to a transition in data sources, the CLI condition and CLI or COVID Diagnosis conditions are reported from week 15 forward. Through August 16, 2020, these data represent all patients from about 124 hospitals in Minnesota, covering approximately 88% of the hospital beds statewide. Efforts are underway to expand hospitals and payors to more fully represent the state.