

# Minnesota Department of Health WEEKLY COVID-19 REPORT 9/10/2020

This MDH Weekly COVID-19 Report presents data in an easy to interpret way and enhances the information provided in the daily Situation Update for COVID-19 web page with trends and situational insights as well as trends over time.

- Minnesota Situation Update for Coronavirus Disease 2019 (COVID-19) (https://www.health.state.mn.us/diseases/coronavirus/situation.html) updated daily at 11 a.m.
- Coronavirus Disease 2019 (COVID-19) Cases in the U.S. (https://www.cdc.gov/coronavirus/2019-ncov/cases-updates/cases-in-us.html)
- Neighboring states' COVID-19 information:
- Wisconsin: Outbreaks in Wisconsin (https://www.dhs.wisconsin.gov/outbreaks/index.htm)
- <u>Iowa: Novel Coronavirus (COVID-19) (https://idph.iowa.gov/Emerging-Health-Issues/Novel-Coronavirus)</u>
- North Dakota: Coronavirus Cases (https://www.health.nd.gov/diseases-conditions/coronavirus/north-dakota-coronavirus-cases)
- South Dakota: Novel Coronavirus Updates and Information (https://doh.sd.gov/news/Coronavirus.aspx)

#### **About Minnesota COVID-19 Data**

- Many people with COVID-19 are not tested, so the laboratory-confirmed cases in this report represent only a fraction of the total number of people in Minnesota who have had COVID-19. Data is for cases that were tested and returned positive.
- All data is preliminary and may change as cases are investigated.
  - Many data points are collected during case interviews. Data presented below is for all cases, regardless of interview status. Data for cases pending interview may be listed as "unknown/missing".
- Weekly data is reported by MMWR week, which is the week of the year assigned by the National Notifiable Diseases Surveillance System for the purposes of disease reporting and publishing.
- Numbers listed as cumulative total are cumulative since Jan. 20, 2020.



health.mn.gov/coronavirus

#### **Contents**

About Minnesota COVID-19 Data	2
COVID-19 Overview Summary	3
Laboratory Tests for COVID-19  Number of Tests and Percent Positive by Week  Laboratory Test Rates by County of Residence  Percent of Tests Positive by County of Residence  Weekly Percent of Tests Positive by County of Residence  Testing Demographics: Age	5 6 .7 8 9
Laboratory Confirmed Cases	
Cases by County of Residence	4
Hospitalizations, ICU Hospitalizations	17
Deaths by Week, 7-Day Average 20 Deaths by County of Residence 2	0
Demographics: Age2  Number of Cases by Age Group and Specimen Collection  Date2	
Demographics: Gender20	4
Demographics: Race & Ethnicity2  Age-Adjusted Race & Ethnicity Rates	
Demographics: Interview Language	
Likely Exposure2'  Cases by Likely Exposure and Specimen Collection Date 30	
Residence Type3	31
Occupational Related Cases: Health Care3	2
Potential Exposure in Child Care Settings	3
Cases Associated with Congregate Care Settings3. Congregate Care Facility Outbreaks3	4
Response Metrics: Testing and Interview Timing3	6
Syndromic Surveillance	7

# **COVID-19 Overview Summary**

1,646,961
Total Laboratory Tests
(cumulative)

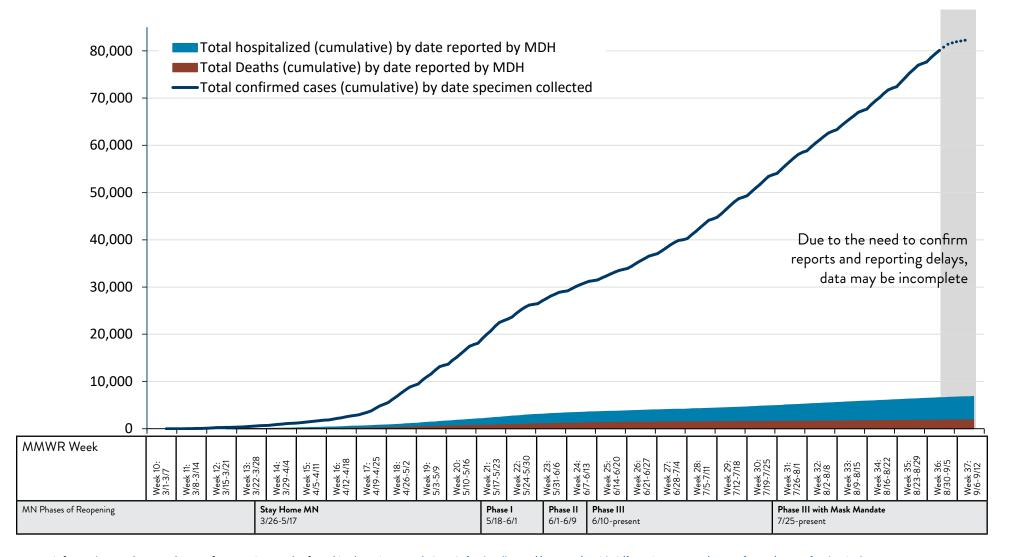
82,249
Total Confirmed Cases
(cumulative)

6,380
Total Hospitalizations
(cumulative)

1,927
Total ICU Hospitalizations (cumulative)

1,884
Total Deaths
(cumulative)

75,425
No Longer Needing Isolation (cumulative)

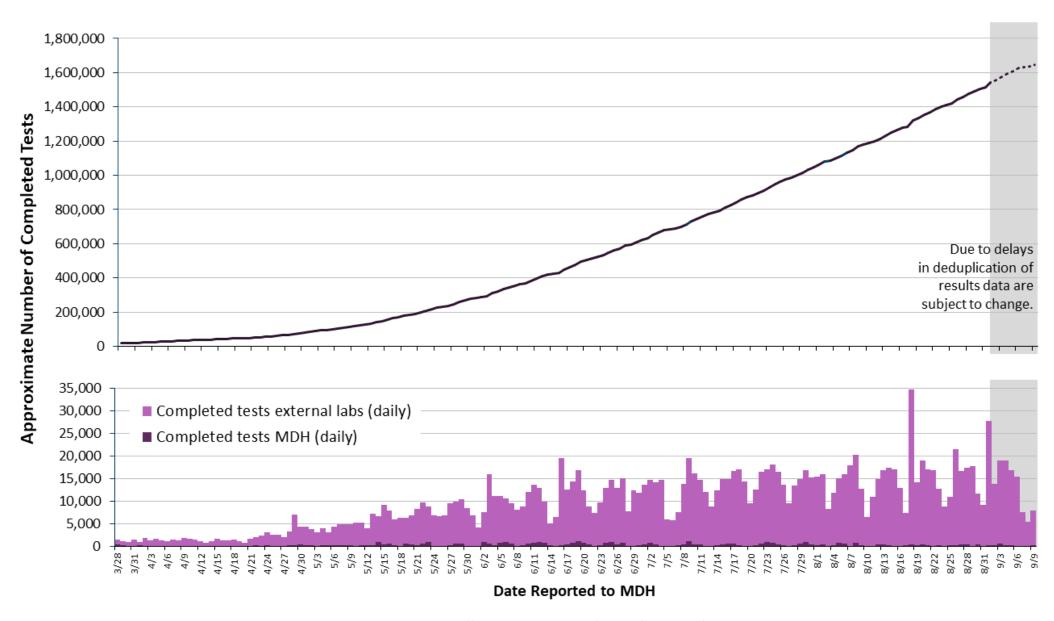


- More information on the MN Phases of Reopening can be found in the Minnesota's Stay Safe Plan (https://mn.gov/covid19/for-minnesotans/stay-safe-mn/stay-safe-plan.jsp)
- Detailed data for this chart is outlined in the following pages. Current data: Minnesota Situation Update for Coronavirus Disease 2019 (https://www.health.state.mn.us/diseases/coronavirus/situation.html)

# **Laboratory Tests for COVID-19**

1,646,961
Total Laboratory Tests
(cumulative)

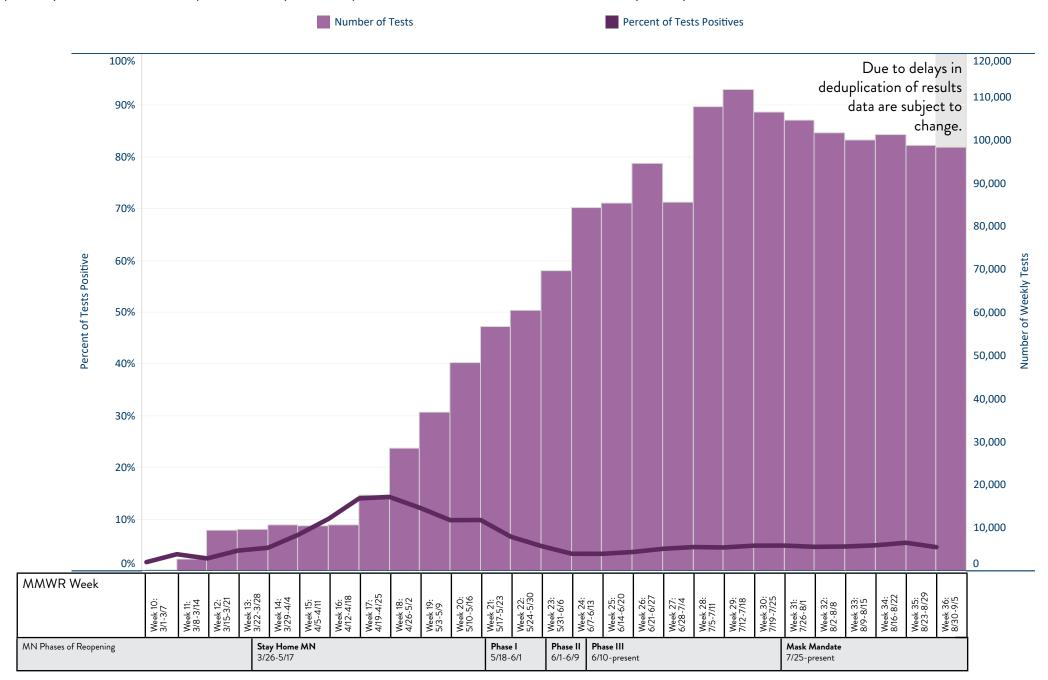
Testing numbers show how many total tests have been done for people who live in Minnesota. Some people get tested more than once. Tests are reported per test to account for changes in testing capacity and for individuals who are tested more than once over the course of the pandemic. Tests are reported by the date the test was run in the laboratory.



Current data: Minnesota Situation Update for Coronavirus Disease 2019 (COVID-19) (https://www.health.state.mn.us/diseases/coronavirus/situation.html)

### Number of Tests and Percent Positive by Week

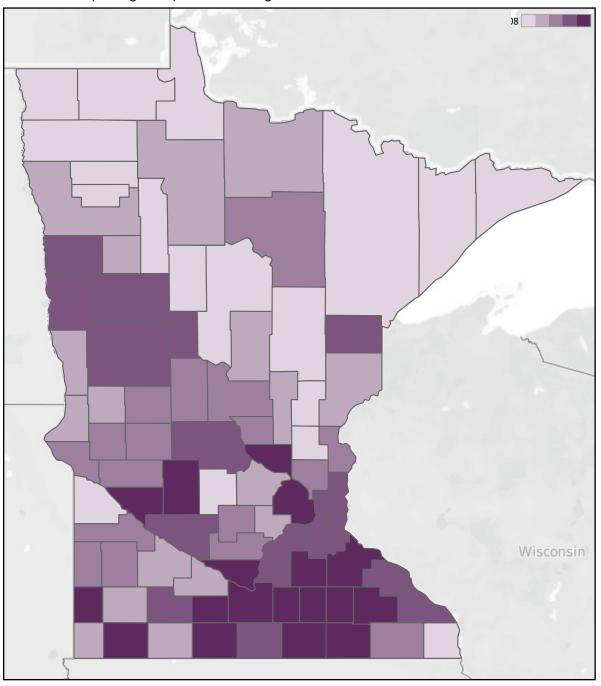
Number of tests and percentage positive by date of laboratory testing. Only tests reported by laboratories reporting both positive and negative results are included in positivity calculations. Percent positive is the percent of positive tests from the total number of tests by county of residence.



## Laboratory Test Rates by County of Residence

2,960 tests per 10,000 people statewide

Cumulative rate of tests by county of residence per 10,000 people. Only tests reported by laboratories reporting both positive and negative results are included.

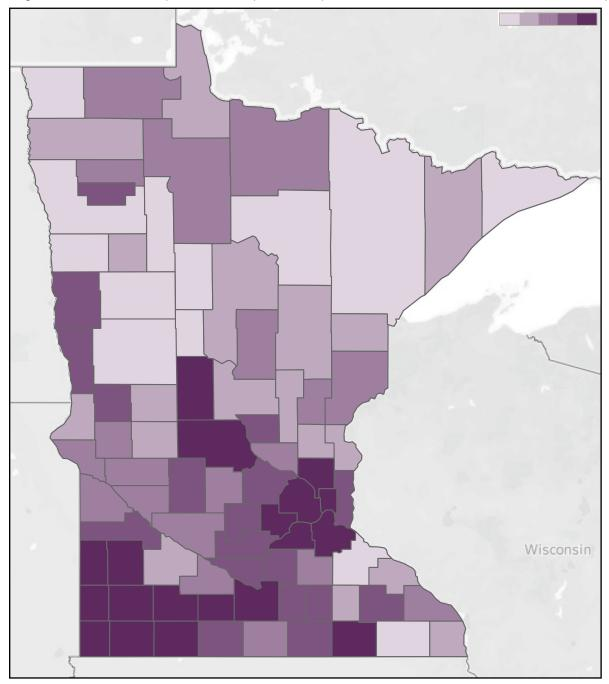


County         Number of Texts         Cumulative Rate         County         Number of Texts         Cumulative Rate           Arltán         2,086         1317         Martín         6,682         3,347           Anchas         8,5352         2,497         Alclaed         8,299         2,315           Becker         9,822         2,908         Meeker         3,888         1,685           Beltari         8,700         1,887         Allie Lacs         5,314         2,005           Benton         9,154         2,301         Morrison         7,080         2,149           Blue Earth         23,473         3,539         Murry         1,744         2,088           Brown         4,621         1,833         Nicollet         11,058         3,273           Curton         9,039         2,543         Nobles         6,908         3,163           Curtor         2,0506         2,042         Norman         1,322         2,242           Carser         4,904         1,690         Olmsted         61,24         3,993           Chisage         13,480         2,463         Pennington         2,316         1,633           Clay         1,683         Pence <th colspan="2">401100</th> <th colspan="3">tests per 10,000 people statewide</th>	401100		tests per 10,000 people statewide			
Anoka         85,352         2,457         McLeod         8,295         2,315           Becker         9,822         2,908         Meeker         3,888         1,685           Bertrami         8,700         1,1887         Mille Lacs         5,314         2,065           Bertrami         9,154         2,301         Morrison         7,080         2,149           Big Stone         1,235         2,462         Mower         20,316         5,130           Bly Earth         23,473         3,539         Murray         1,744         2,088           Brown         4,621         1,833         Nicellet         11,058         3,273           Carlton         9,039         2,543         Nobles         6,908         3,163           Carton         20,506         2,042         Norman         1,352         2,824           Cass         4,904         1,690         Olmsted         61,124         3,993           Chisage         13,480         2,463         Pennington         2,316         1,633           Clay         16,053         2,556         Pine         5,400         1,854           Clary         16,053         2,556         Pine <t< th=""><th>County</th><th>Number of Tests</th><th>Cumulative Rate</th><th>County</th><th>Number of Tests</th><th>Cumulative Rate</th></t<>	County	Number of Tests	Cumulative Rate	County	Number of Tests	Cumulative Rate
Becker         9,822         2,908         Meeker         3,888         1,685           Beltrami         8,700         1,887         Alille Lacs         5,314         2,065           Bentan         9,154         2,301         Morrison         7,080         2,149           Big Stone         1,235         2,462         Mower         20,316         5,130           Blue Earth         23,473         3,539         Murray         1,744         2,088           Brown         4,621         1,833         Nicollet         11,058         3,273           Carton         9,099         2,543         Nobles         6,908         3,163           Carver         20,506         2,042         Norman         1,852         2,824           Cass         4,904         1,690         Olmsted         61,243         3,993           Chisage         13,480         2,463         Pennington         2,316         1,632           Chisage         13,480         2,463         Pennington         2,755         2,999           Chack         1,969         1,825         Polk         5,990         1,896           Chisage         1,321         1,499         Pipestone	Aitkin	2,086	1,317	Martin	6,682	3,347
Beltrami         8,700         1,887         Mille Lacs         5,314         2,065           Benton         9,154         2,301         Morrison         7,080         2,149           Big Stone         1,235         2,462         Moorer         20,316         5,130           Blue Earth         23,473         3,539         Murray         1,744         2,088           Brown         4,621         1,833         Nicollet         11,058         3,273           Carton         9,039         2,543         Nicollet         11,058         3,273           Carver         20,506         2,042         Norman         1,852         2,824           Cass         4,904         1,690         Olmsted         61,124         3,993           Chisage         13,480         2,463         Pennington         2,316         1,633           Clay         16,053         2,556         Pine         5,400         1,854           Clearwater         1,321         1,499         Pipestone         2,755         2,999           Cock         969         1,825         Polk         5,990         1,896           Crow Wing         12,322         1,930         Ramsey	Anoka	85,352	2,457	McLeod	8,295	2,315
Benton         9,154         2,301         Morrison         7,080         2,149           Big Stone         1,235         2,462         Mower         20,316         5,130           Blue Earth         23,473         3,539         Murray         1,744         2,088           Brown         4,621         1,833         Nicollet         11,058         3,273           Carton         9,039         2,543         Nobles         6,908         3,163           Carror         20,506         2,042         Norman         1,852         2,824           Cass         4,904         1,690         Olmsted         61,124         3,993           Chisago         13,480         2,463         Pennington         2,316         1,633           Chisago         13,480         2,463         Pennington         2,316         1,633           Clearwater         1,321         1,499         Pipestone         2,755         2,999           Cook         969         1,825         Polk         5,990         1,896           Cottomovod         2,969         2,611         Pope         2,430         2,213           Crow Wing         12,322         1,930         Rarnsey	Becker	9,822	2,908	Meeker	3,888	1,685
Big Stone         1,235         2,462         Mower         20,316         5,130           Blue Earth         23,473         3,539         Murrey         1,744         2,088           Brown         4,621         1,833         Nicollet         11,058         3,273           Carlton         9,039         2,543         Nobles         6,908         3,163           Carver         20,506         2,042         Norman         1,852         2,824           Cass         4,904         1,690         Olmsted         61,124         3,993           Chispewa         3,947         3,286         Otter Tall         16,209         2,795           Chiago         13,480         2,463         Pennington         2,316         1,633           Cley         16,053         2,556         Pine         5,400         1,854           Clearwater         1,321         1,499         Pjestone         2,755         2,999           Cook         969         1,825         Polk         5,990         1,886           Cottonwood         2,999         2,611         Pope         2,430         2,213           Crow Wing         12,322         1,930         Ransey	Beltrami	8,700	1,887	Mille Lacs	5,314	2,065
Blue Earth   23,473   3,539   Murray   1,744   2,088   Brown   4,621   1,833   Nicollet   11,058   3,273   Carlton   9,039   2,543   Nobles   6,908   3,163   Carver   20,506   2,042   Norman   1,852   2,824   Cass   4,904   1,690   Olmsted   61,124   3,993   Chippena   3,947   3,286   Otter Tail   16,209   2,795   Chisago   13,480   2,463   Pennington   2,316   1,633   Clay   16,053   2,556   Pine   5,400   1,854   Clearwater   1,321   1,499   Pipestone   2,755   2,999   Code   969   1,825   Polik   5,990   1,896   Cottonwood   2,969   1,825   Polik   5,990   1,896   Cottonwood   2,969   2,611   Pope   2,430   2,213   Cottonwood   2,969   2,611   Pope   2,430   2,213   Cottonwood   2,969   2,611   Pope   2,430   2,213   Cottonwood   2,969   3,244   Red Lake   681   1,699   Cottonwood   2,969   3,244   Red Lake   681   1,699   Cottonwood   2,969   3,244   Red Lake   681   1,699   Cottonwood   2,863   1,867   Cottonwood   2,877   2,866   Cottonwood   2,863   2,877   2,864   Cottonwood	Benton	9,154	2,301	Morrison	7,080	2,149
Brown         4,621         1,833         Nicollet         1,058         3,273           Carlton         9,039         2,543         Nobles         6,908         3,163           Carver         20,506         2,042         Norman         1,852         2,824           Class         4,904         1,690         Oltrer Tail         16,209         2,795           Chippewa         3,947         3,286         Otter Tail         16,209         2,795           Chirago         13,480         2,463         Pennington         2,316         1,633           Clay         16,053         2,556         Pine         5,400         1,854           Clearwater         1,321         1,499         Pipestone         2,755         2,999           Cook         969         1,825         Polk         5,990         1,896           Cottomood         2,969         2,611         Pope         2,430         2,213           Crow Wing         12,322         1,930         Ramsey         154,720         2,857           Dalota         106,379         2,544         Red Lake         681         1,699           Douglas         7,940         2,134         Remville	Big Stone	1,235	2,462	Mower	20,316	5,130
Carton         9,039         2,543         Nobles         6,908         3,163           Carver         20,506         2,042         Norman         1,852         2,824           Cass         4,904         1,690         Olmsted         61,124         3,993           Chippewa         3,947         3,286         Otter Tail         16,209         2,795           Chisago         13,480         2,463         Pennington         2,316         1,633           Clay         16,053         2,555         Pine         5,400         1,854           Clearwater         1,321         1,499         Pipestone         2,755         2,999           Cook         969         1,825         Polk         5,990         1,896           Cottonwood         2,969         2,611         Pope         2,430         2,213           Crow Wing         12,322         1,930         Ramsey         154,720         2,857           Dakota         106,379         2,544         Red Lake         681         1,699           Dodge         6,892         3,349         Redwood         2,863         1,867           Faribault         3,929         2,827         Rice <t< td=""><td>Blue Earth</td><td>23,473</td><td>3,539</td><td>Murray</td><td>1,744</td><td>2,088</td></t<>	Blue Earth	23,473	3,539	Murray	1,744	2,088
Carver         20,506         2,042         Norman         1,852         2,824           Cass         4,904         1,690         Olmsted         61,124         3,993           Chippewa         3,947         3,286         Otter Tail         16,209         2,795           Chisago         13,480         2,463         Pennington         2,316         1,633           Cley         16,053         2,556         Pine         5,400         1,854           Clearwater         1,321         1,499         Pipestone         2,755         2,999           Cook         969         1,825         Polk         5,990         1,896           Cottonwood         2,969         2,611         Pope         2,430         2,213           Crow Wing         12,322         1,930         Ramsey         154,720         2,857           Dakota         106,379         2,544         Red Lake         681         1,699           Dadge         6,892         3,349         Redwood         2,863         1,867           Douglas         7,940         2,134         Renwille         3,821         2,596           Faribault         3,929         2,827         Rice	Brown	4,621	1,833	Nicollet	11,058	3,273
Cass         4,904         1,690         Olmsted         61,124         3,993           Chippewa         3,947         3,286         Otter Tail         16,209         2,795           Chiago         13,480         2,463         Pennington         2,316         1,633           Clay         16,053         2,556         Pine         5,400         1,854           Clearwater         1,321         1,499         Pipestone         2,755         2,999           Cook         969         1,825         Polk         5,990         1,896           Cottonwood         2,969         2,611         Pope         2,430         2,213           Crow Wing         12,322         1,930         Ramsey         154,720         2,857           Dakota         106,379         2,544         Red Lake         681         1,697           Dodge         6,892         3,349         Redwood         2,863         1,867           Douglas         7,940         2,134         Renville         3,821         2,596           Faribault         3,929         2,827         Rice         33,618         5,112           Fillmore         5,163         2,472         Rock	Carlton	9,039	2,543	Nobles	6,908	3,163
Chippewa         3,947         3,286         Otter Tail         16,209         2,795           Chisage         13,480         2,463         Pennington         2,316         1,633           Clay         16,053         2,556         Pine         5,400         1,854           Clearwater         1,321         1,499         Pipestone         2,755         2,999           Cook         969         1,825         Polk         5,990         1,886           Cottonwood         2,969         2,611         Pope         2,430         2,213           Crow Wing         12,322         1,930         Ramsey         154,720         2,857           Dakota         106,379         2,544         Red Lake         681         1,699           Dodge         6,892         3,349         Redwood         2,863         1,867           Douglas         7,940         2,134         Renville         3,821         2,596           Faribault         3,929         2,827         Rice         33,618         5,112           Fillmore         5,163         2,472         Rock         1,774         1,885           Feeborn         10,315         3,379         Rseau	Carver	20,506	2,042	Norman	1,852	2,824
Chisago         13,480         2,463         Pennington         2,316         1,633           Clay         16,053         2,556         Pine         5,400         1,854           Clearwater         1,321         1,499         Pipestone         2,755         2,999           Cook         969         1,825         Polk         5,990         1,896           Cottonwood         2,969         2,611         Pope         2,430         2,213           Crow Wing         12,322         1,930         Ransey         154,720         2,857           Dakota         106,379         2,544         Red Lake         681         1,699           Dodge         6,892         3,349         Redwood         2,863         1,867           Douglas         7,940         2,134         Renville         3,821         2,596           Faribault         3,929         2,827         Rice         33,618         5,112           Fillmore         5,163         2,472         Rock         1,774         1,885           Freeborn         10,315         3,379         Roseau         2,495         1,614           Goodhue         15,166         3,281         Scott <t< td=""><td>Cass</td><td>4,904</td><td>1,690</td><td>Olmsted</td><td>61,124</td><td>3,993</td></t<>	Cass	4,904	1,690	Olmsted	61,124	3,993
Clay         16,053         2,556         Pine         5,400         1,854           Clearwater         1,321         1,499         Pipestone         2,755         2,999           Cook         969         1,825         Polk         5,990         1,896           Cottonwood         2,969         2,611         Pope         2,430         2,213           Crow Wing         12,322         1,930         Ramsey         154,720         2,857           Dakota         106,379         2,544         Red Lake         681         1,699           Dodge         6,892         3,349         Redwood         2,863         1,867           Douglas         7,940         2,134         Renville         3,821         2,596           Faribault         3,929         2,827         Rice         33,618         5,112           Fillmore         5,163         2,472         Rock         1,774         1,885           Freeborn         10,315         3,379         Roseau         2,495         1,614           Goodhue         15,166         3,281         Scott         36,219         2,526           Grant         1,257         2,117         Sherburne         2	Chippewa	3,947	3,286	Otter Tail	16,209	2,795
Clearwater         1,321         1,499         Pipestone         2,755         2,999           Cook         969         1,825         Polk         5,990         1,896           Cottonwood         2,969         2,611         Pope         2,430         2,213           Crow Wing         12,322         1,930         Ramsey         154,720         2,857           Dakota         106,379         2,544         Red Lake         681         1,699           Dodge         6,892         3,349         Redwood         2,863         1,867           Douglas         7,940         2,134         Renville         3,821         2,596           Faribault         3,929         2,827         Rice         33,618         5,112           Filmore         5,163         2,472         Rock         1,774         1,885           Freeborn         10,315         3,379         Roseau         2,495         1,614           Goodhue         15,166         3,281         Scott         36,219         2,526           Grant         1,257         2,117         Sherburne         28,797         3,089           Houston         3,324         1,781         St. Louis	Chisago	13,480	2,463	Pennington	2,316	1,633
Cook         969         1,825         Polk         5,990         1,896           Cottonwood         2,969         2,611         Pope         2,430         2,213           Crow Wing         12,322         1,930         Ramsey         154,720         2,857           Dakota         106,379         2,544         Red Lake         681         1,699           Douglas         6,892         3,349         Redwood         2,863         1,867           Douglas         7,940         2,134         Renville         3,821         2,596           Faribault         3,929         2,827         Rice         33,618         5,112           Fillmore         5,163         2,472         Rock         1,774         1,885           Freeborn         10,315         3,379         Roseau         2,495         1,614           Goodhue         15,166         3,281         Scott         36,219         2,526           Grant         1,257         2,117         Sherburne         28,797         3,089           Hennepin         364,227         2,948         Sibley         3,292         2,208           Hubstar         1,250         1,683         Steelons	Clay	16,053	2,556	Pine	5,400	1,854
Cottonwood         2,969         2,611         Pope         2,430         2,213           Crow Wing         12,322         1,930         Ramsey         154,720         2,857           Dakota         106,379         2,544         Red Lake         681         1,699           Dodge         6,892         3,349         Redwood         2,863         1,867           Douglas         7,940         2,134         Renville         3,821         2,596           Faribault         3,929         2,827         Rice         33,618         5,112           Fillmore         5,163         2,472         Rock         1,774         1,885           Freeborn         10,315         3,379         Roseau         2,495         1,614           Goodhue         15,166         3,281         Scott         36,219         2,526           Grant         1,257         2,117         Sherburne         28,797         3,089           Hennepin         364,227         2,948         Sibley         3,292         2,208           Houston         3,324         1,781         St. Louis         50,008         2,499           Hubbard         3,094         1,483         Stearns	Clearwater	1,321	1,499	Pipestone	2,755	2,999
Crow Wing         12,322         1,930         Ramsey         154,720         2,857           Dakota         106,379         2,544         Red Lake         681         1,699           Dodge         6,892         3,349         Redwood         2,863         1,867           Douglas         7,940         2,134         Renville         3,821         2,596           Faribault         3,929         2,827         Rice         33,618         5,112           Fillmore         5,163         2,472         Rock         1,774         1,885           Freeborn         10,315         3,379         Roseau         2,495         1,614           Goodhue         15,166         3,281         Scott         36,219         2,526           Grant         1,257         2,117         Sherburne         28,797         3,089           Hennepin         364,227         2,948         Sibley         3,292         2,208           Houston         3,324         1,781         St. Louis         50,008         2,499           Hubbard         3,094         1,483         Stearns         41,408         2,640           Isanti         6,559         1,683         Steele	Cook	969	1,825	Polk	5,990	1,896
Dakota         106,379         2,544         Red Lake         681         1,699           Dodge         6,892         3,349         Redwood         2,863         1,867           Douglas         7,940         2,134         Renville         3,821         2,596           Faribault         3,929         2,827         Rice         33,618         5,112           Fillmore         5,163         2,472         Rock         1,774         1,885           Freeborn         10,315         3,379         Roseau         2,495         1,614           Goodhue         15,166         3,281         Scott         36,219         2,526           Grant         1,257         2,117         Sherburne         28,797         3,089           Hennepin         364,227         2,948         Sibley         3,292         2,208           Houston         3,324         1,781         St. Louis         50,008         2,499           Hubbard         3,094         1,483         Stearns         41,408         2,640           Isanti         6,559         1,683         Steele         12,665         3,453           Itasca         11,181         2,474         Stevens	Cottonwood	2,969	2,611	Pope	2,430	2,213
Dodge         6,892         3,349         Redwood         2,863         1,867           Douglas         7,940         2,134         Renville         3,821         2,596           Faribault         3,929         2,827         Rice         33,618         5,112           Fillmore         5,163         2,472         Rock         1,774         1,885           Freeborn         10,315         3,379         Roseau         2,495         1,614           Goodhue         15,166         3,281         Scott         36,219         2,526           Grant         1,257         2,117         Sherburne         28,797         3,089           Hennepin         364,227         2,948         Sibley         3,292         2,208           Houston         3,324         1,781         St. Louis         50,008         2,499           Hubbard         3,094         1,483         Steens         41,408         2,640           Isanti         6,559         1,683         Steele         12,665         3,453           Itasca         11,181         2,474         Stevens         2,302         2,353           Jackson         1,869         1,860         Swift	Crow Wing	12,322	1,930	Ramsey	154,720	2,857
Douglas         7,940         2,134         Renville         3,821         2,596           Faribault         3,929         2,827         Rice         33,618         5,112           Fillmore         5,163         2,472         Rock         1,774         1,885           Freeborn         10,315         3,379         Roseau         2,495         1,614           Goodhue         15,166         3,281         Scott         36,219         2,526           Grant         1,257         2,117         Sherburne         28,797         3,089           Hennepin         364,227         2,948         Sibley         3,292         2,208           Houston         3,324         1,781         St. Louis         50,008         2,499           Hubbard         3,094         1,483         Stearns         41,408         2,640           Isanti         6,559         1,683         Steele         12,665         3,453           Itasca         11,181         2,474         Stevens         2,302         2,353           Jackson         1,869         1,860         Swift         2,106         2,238           Kanabec         2,481         1,550         Todd	Dakota	106,379	2,544	Red Lake	681	1,699
Faribault         3,929         2,827         Rice         33,618         5,112           Fillmore         5,163         2,472         Rock         1,774         1,885           Freeborn         10,315         3,379         Roseau         2,495         1,614           Goodhue         15,166         3,281         Scott         36,219         2,526           Grant         1,257         2,117         Sherburne         28,797         3,089           Hennepin         364,227         2,948         Sibley         3,292         2,208           Houston         3,324         1,781         St. Louis         50,008         2,499           Hubbard         3,094         1,483         Stearns         41,408         2,640           Isanti         6,559         1,683         Steele         12,665         3,453           Itasca         11,181         2,474         Stevens         2,302         2,353           Jackson         1,869         1,860         Swift         2,106         2,238           Kanabec         2,481         1,550         Todd         6,050         2,475           Kandiyohi         16,798         3,938         Traverse	Dodge	6,892	3,349	Redwood	2,863	1,867
Fillmore         5,163         2,472         Rock         1,774         1,885           Freeborn         10,315         3,379         Roseau         2,495         1,614           Goodhue         15,166         3,281         Scott         36,219         2,526           Grant         1,257         2,117         Sherburne         28,797         3,089           Hennepin         364,227         2,948         Sibley         3,292         2,208           Houston         3,324         1,781         St. Louis         50,008         2,499           Hubbard         3,094         1,483         Stearns         41,408         2,640           Isanti         6,559         1,683         Steele         12,665         3,453           Itasca         11,181         2,474         Stevens         2,302         2,353           Jackson         1,869         1,860         Swift         2,106         2,238           Kanabec         2,481         1,550         Todd         6,050         2,475           Kandiyohi         16,798         3,938         Traverse         707         2,119           Kittson         437         1,008         Wabasha	Douglas	7,940	2,134	Renville	3,821	2,596
Freeborn         10,315         3,379         Roseau         2,495         1,614           Goodhue         15,166         3,281         Scott         36,219         2,526           Grant         1,257         2,117         Sherburne         28,797         3,089           Hennepin         364,227         2,948         Sibley         3,292         2,208           Houston         3,324         1,781         St. Louis         50,008         2,499           Hubbard         3,094         1,483         Stearns         41,408         2,640           Isanti         6,559         1,683         Steele         12,665         3,453           Itasca         11,181         2,474         Stevens         2,302         2,353           Jackson         1,869         1,860         Swift         2,106         2,238           Kanabec         2,481         1,550         Todd         6,050         2,475           Kandiyohi         16,798         3,938         Traverse         707         2,119           Kittson         437         1,008         Wabasha         6,157         2,864           Koochiching         2,581         2,041         Waseca	Faribault	3,929	2,827	Rice	33,618	5,112
Goodhue         15,166         3,281         Scott         36,219         2,526           Grant         1,257         2,117         Sherburne         28,797         3,089           Hennepin         364,227         2,948         Sibley         3,292         2,208           Houston         3,324         1,781         St. Louis         50,008         2,499           Hubbard         3,094         1,483         Stearns         41,408         2,640           Isanti         6,559         1,683         Steele         12,665         3,453           Itasca         11,181         2,474         Stevens         2,302         2,353           Jackson         1,869         1,860         Swift         2,106         2,238           Kanabec         2,481         1,550         Todd         6,050         2,475           Kandiyohi         16,798         3,938         Traverse         707         2,119           Kittson         437         1,008         Wabasha         6,157         2,864           Koochiching         2,581         2,041         Waseca         7,288         3,875           Lake         1,853         1,753         Washington	Fillmore	5,163	2,472	Rock	1,774	1,885
Grant         1,257         2,117         Sherburne         28,797         3,089           Hennepin         364,227         2,948         Sibley         3,292         2,208           Houston         3,324         1,781         St. Louis         50,008         2,499           Hubbard         3,094         1,483         Stearns         41,408         2,640           Isanti         6,559         1,683         Steele         12,665         3,453           Itasca         11,181         2,474         Stevens         2,302         2,353           Jackson         1,869         1,860         Swift         2,106         2,238           Kanabec         2,481         1,550         Todd         6,050         2,475           Kandiyohi         16,798         3,938         Traverse         707         2,119           Kittson         437         1,008         Wabasha         6,157         2,864           Koochiching         2,581         2,041         Waseca         7,288         3,875           Lac qui Parle         973         1,437         Waseca         7,2859         2,876           Lake         1,853         1,753         Watonwan	Freeborn	10,315	3,379	Roseau	2,495	1,614
Hennepin         364,227         2,948         Sibley         3,292         2,208           Houston         3,324         1,781         St. Louis         50,008         2,499           Hubbard         3,094         1,483         Stearns         41,408         2,640           Isanti         6,559         1,683         Steele         12,665         3,453           Itasca         11,181         2,474         Stevens         2,302         2,353           Jackson         1,869         1,860         Swift         2,106         2,238           Kanabec         2,481         1,550         Todd         6,050         2,475           Kandiyohi         16,798         3,938         Traverse         707         2,119           Kittson         437         1,008         Wabasha         6,157         2,864           Koochiching         2,581         2,041         Wadena         3,672         2,691           Lac qui Parle         973         1,437         Waseca         7,288         3,875           Lake         1,853         1,753         Washington         72,859         2,876           Lake of the Woods         462         1,213         Waton	Goodhue	15,166	3,281	Scott	36,219	2,526
Houston         3,324         1,781         St. Louis         50,008         2,499           Hubbard         3,094         1,483         Stearns         41,408         2,640           Isanti         6,559         1,683         Steele         12,665         3,453           Itasca         11,181         2,474         Stevens         2,302         2,353           Jackson         1,869         1,860         Swift         2,106         2,238           Kanabec         2,481         1,550         Todd         6,050         2,475           Kandiyohi         16,798         3,938         Traverse         707         2,119           Kittson         437         1,008         Wabasha         6,157         2,864           Koochiching         2,581         2,041         Wadena         3,672         2,691           Lac qui Parle         973         1,437         Waseca         7,288         3,875           Lake         1,853         1,753         Washington         72,859         2,876           Lake of the Woods         462         1,213         Watonwan         4,005         3,650           Le Sueur         7,858         2,808         Wilki	Grant	1,257	2,117	Sherburne	28,797	3,089
Hubbard         3,094         1,483         Stearns         41,408         2,640           Isanti         6,559         1,683         Steele         12,665         3,453           Itasca         11,181         2,474         Stevens         2,302         2,353           Jackson         1,869         1,860         Swift         2,106         2,238           Kanabec         2,481         1,550         Todd         6,050         2,475           Kandiyohi         16,798         3,938         Traverse         707         2,119           Kittson         437         1,008         Wabasha         6,157         2,864           Koochiching         2,581         2,041         Wadena         3,672         2,691           Lac qui Parle         973         1,437         Waseca         7,288         3,875           Lake         1,853         1,753         Washington         72,859         2,876           Lake of the Woods         462         1,213         Watonwan         4,005         3,650           Le Sueur         7,858         2,808         Wilkin         1,172         1,848           Lincoln         1,220         2,138         Winona <td>Hennepin</td> <td>364,227</td> <td>2,948</td> <td>Sibley</td> <td>3,292</td> <td>2,208</td>	Hennepin	364,227	2,948	Sibley	3,292	2,208
Isanti         6,559         1,683         Steele         12,665         3,453           Itasca         11,181         2,474         Stevens         2,302         2,353           Jackson         1,869         1,860         Swift         2,106         2,238           Kanabec         2,481         1,550         Todd         6,050         2,475           Kandiyohi         16,798         3,938         Traverse         707         2,119           Kittson         437         1,008         Wabasha         6,157         2,864           Koochiching         2,581         2,041         Wadena         3,672         2,691           Lac qui Parle         973         1,437         Waseca         7,288         3,875           Lake         1,853         1,753         Washington         72,859         2,876           Lake of the Woods         462         1,213         Watonwan         4,005         3,650           Le Sueur         7,858         2,808         Wilkin         1,172         1,848           Lincoln         1,220         2,138         Winona         13,711         2,697           Lyon         6,069         2,349         Wright	Houston	3,324	1,781	St. Louis	50,008	2,499
Itasca         11,181         2,474         Stevens         2,302         2,353           Jackson         1,869         1,860         Swift         2,106         2,238           Kanabec         2,481         1,550         Todd         6,050         2,475           Kandiyohi         16,798         3,938         Traverse         707         2,119           Kittson         437         1,008         Wabasha         6,157         2,864           Koochiching         2,581         2,041         Wadena         3,672         2,691           Lac qui Parle         973         1,437         Waseca         7,288         3,875           Lake         1,853         1,753         Washington         72,859         2,876           Lake of the Woods         462         1,213         Watonwan         4,005         3,650           Le Sueur         7,858         2,808         Wilkin         1,172         1,848           Lincoln         1,220         2,138         Winona         13,711         2,697           Lyon         6,069         2,349         Wright         26,139         1,969           Mahnomen         1,053         1,912         Yellow Medi	Hubbard	3,094	1,483	Stearns	41,408	2,640
Jackson         1,869         1,860         Swift         2,106         2,238           Kanabec         2,481         1,550         Todd         6,050         2,475           Kandiyohi         16,798         3,938         Traverse         707         2,119           Kittson         437         1,008         Wabasha         6,157         2,864           Koochiching         2,581         2,041         Wadena         3,672         2,691           Lac qui Parle         973         1,437         Waseca         7,288         3,875           Lake         1,853         1,753         Washington         72,859         2,876           Lake of the Woods         462         1,213         Watonwan         4,005         3,650           Le Sueur         7,858         2,808         Wilkin         1,172         1,848           Lincoln         1,220         2,138         Winona         13,711         2,697           Lyon         6,069         2,349         Wright         26,139         1,969           Mahnomen         1,053         1,912         Yellow Medicine         2,383         2,415	Isanti	6,559	1,683	Steele	12,665	3,453
Kanabec         2,481         1,550         Todd         6,050         2,475           Kandiyohi         16,798         3,938         Traverse         707         2,119           Kittson         437         1,008         Wabasha         6,157         2,864           Koochiching         2,581         2,041         Wadena         3,672         2,691           Lac qui Parle         973         1,437         Waseca         7,288         3,875           Lake         1,853         1,753         Washington         72,859         2,876           Lake of the Woods         462         1,213         Watonwan         4,005         3,650           Le Sueur         7,858         2,808         Wilkin         1,172         1,848           Lincoln         1,220         2,138         Winona         13,711         2,697           Lyon         6,069         2,349         Wright         26,139         1,969           Mahnomen         1,053         1,912         Yellow Medicine         2,383         2,415	Itasca	11,181	2,474	Stevens	2,302	2,353
Kandiyohi         16,798         3,938         Traverse         707         2,119           Kittson         437         1,008         Wabasha         6,157         2,864           Koochiching         2,581         2,041         Wadena         3,672         2,691           Lac qui Parle         973         1,437         Waseca         7,288         3,875           Lake         1,853         1,753         Washington         72,859         2,876           Lake of the Woods         462         1,213         Watonwan         4,005         3,650           Le Sueur         7,858         2,808         Wilkin         1,172         1,848           Lincoln         1,220         2,138         Winona         13,711         2,697           Lyon         6,069         2,349         Wright         26,139         1,969           Mahnomen         1,053         1,912         Yellow Medicine         2,383         2,415	Jackson	1,869	1,860	Swift	2,106	2,238
Kittson         437         1,008         Wabasha         6,157         2,864           Koochiching         2,581         2,041         Wadena         3,672         2,691           Lac qui Parle         973         1,437         Waseca         7,288         3,875           Lake         1,853         1,753         Washington         72,859         2,876           Lake of the Woods         462         1,213         Watonwan         4,005         3,650           Le Sueur         7,858         2,808         Wilkin         1,172         1,848           Lincoln         1,220         2,138         Winona         13,711         2,697           Lyon         6,069         2,349         Wright         26,139         1,969           Mahnomen         1,053         1,912         Yellow Medicine         2,383         2,415	Kanabec	2,481	1,550	Todd	6,050	2,475
Koochiching         2,581         2,041         Wadena         3,672         2,691           Lac qui Parle         973         1,437         Waseca         7,288         3,875           Lake         1,853         1,753         Washington         72,859         2,876           Lake of the Woods         462         1,213         Watonwan         4,005         3,650           Le Sueur         7,858         2,808         Wilkin         1,172         1,848           Lincoln         1,220         2,138         Winona         13,711         2,697           Lyon         6,069         2,349         Wright         26,139         1,969           Mahnomen         1,053         1,912         Yellow Medicine         2,383         2,415	Kandiyohi	16,798	3,938	Traverse	707	2,119
Lac qui Parle     973     1,437     Waseca     7,288     3,875       Lake     1,853     1,753     Washington     72,859     2,876       Lake of the Woods     462     1,213     Watonwan     4,005     3,650       Le Sueur     7,858     2,808     Wilkin     1,172     1,848       Lincoln     1,220     2,138     Winona     13,711     2,697       Lyon     6,069     2,349     Wright     26,139     1,969       Mahnomen     1,053     1,912     Yellow Medicine     2,383     2,415	Kittson	437	1,008	Wabasha	6,157	2,864
Lake     1,853     1,753     Washington     72,859     2,876       Lake of the Woods     462     1,213     Watonwan     4,005     3,650       Le Sueur     7,858     2,808     Wilkin     1,172     1,848       Lincoln     1,220     2,138     Winona     13,711     2,697       Lyon     6,069     2,349     Wright     26,139     1,969       Mahnomen     1,053     1,912     Yellow Medicine     2,383     2,415	Koochiching	2,581	2,041	Wadena	3,672	2,691
Lake of the Woods     462     1,213     Watonwan     4,005     3,650       Le Sueur     7,858     2,808     Wilkin     1,172     1,848       Lincoln     1,220     2,138     Winona     13,711     2,697       Lyon     6,069     2,349     Wright     26,139     1,969       Mahnomen     1,053     1,912     Yellow Medicine     2,383     2,415	Lac qui Parle	973	1,437	Waseca	7,288	3,875
Le Sueur     7,858     2,808     Wilkin     1,172     1,848       Lincoln     1,220     2,138     Winona     13,711     2,697       Lyon     6,069     2,349     Wright     26,139     1,969       Mahnomen     1,053     1,912     Yellow Medicine     2,383     2,415	Lake	1,853	1,753	Washington	72,859	2,876
Lincoln     1,220     2,138     Winona     13,711     2,697       Lyon     6,069     2,349     Wright     26,139     1,969       Mahnomen     1,053     1,912     Yellow Medicine     2,383     2,415	Lake of the Woods	462	1,213	Watonwan	4,005	3,650
Lyon         6,069         2,349         Wright         26,139         1,969           Mahnomen         1,053         1,912         Yellow Medicine         2,383         2,415	Le Sueur	7,858	2,808	Wilkin	1,172	1,848
Mahnomen         1,053         1,912         Yellow Medicine         2,383         2,415	Lincoln	1,220	2,138	Winona	13,711	2,697
	Lyon	6,069	2,349	Wright	26,139	1,969
Marshall 1,431 1,524 Unknown/missing 125,492	Mahnomen	1,053	1,912	Yellow Medicine	2,383	2,415
	Marshall	1,431	1,524	Unknown/missing	125,492	

## Percent of Tests Positive by County of Residence

5.4% positive statewide

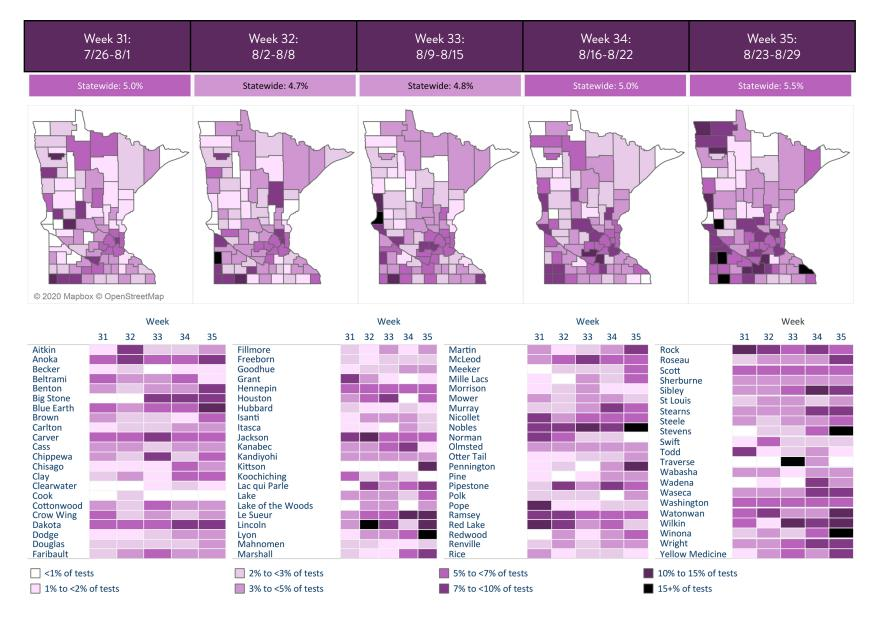
Positive number of tests and positivity calculations include only tests reported by labs that report both positive and negative results. Percent positive is the percent of positive tests from the total number of tests by county of residence.



		% positive statewide	
County	% Positive	County	% Positive
Aitkin	2.7%	Martin	4.4%
Anoka	6.4%	McLeod	4.5%
Becker	2.0%	Meeker	3.8%
Beltrami	3.5%	Mille Lacs	2.7%
Benton	5.2%	Morrison	2.3%
Big Stone	3.4%	Mower	6.6%
Blue Earth	6.3%	Murray	8.4%
Brown	3.1%	Nicollet	4.6%
Carlton	2.4%	Nobles	27.5%
Carver	6.4%	Norman	2.2%
Cass	2.4%	Olmsted	4.3%
Chippewa	4.2%	Otter Tail	1.9%
Chisago	2.8%	Pennington	3.8%
Clay	6.1%	Pine	3.3%
Clearwater	1.8%	Pipestone	7.3%
Cook	0.7%	Polk	2.1%
Cottonwood	7.3%	Pope	2.9%
Crow Wing	3.0%	Ramsey	7.1%
Dakota	6.6%	Red Lake	4.6%
Dodge	2.8%	Redwood	2.8%
Douglas	2.6%	Renville	3.2%
Faribault	3.8%	Rice	4.0%
Fillmore	2.2%	Rock	6.1%
Freeborn	4.9%	Roseau	3.8%
Goodhue	2.1%	Scott	6.3%
Grant	4.5%	Sherburne	4.0%
Hennepin	7.3%	Sibley	5.5%
Houston	2.7%	St. Louis	2.3%
Hubbard	1.5%	Stearns	8.5%
Isanti	3.0%	Steele	4.3%
İtasca	2.3%	Stevens	3.6%
Jackson	6.4%	Swift	3.8%
Kanabec	3.2%	Todd	8.4%
Kandiyohi	5.6%	Traverse	2.7%
Kittson	2.3%	Wabasha	2.5%
Koochiching	4.0%	Wadena	1.6%
Lac qui Parle	3.1%	Waseca	5.3%
Lake	2.7%	Washington	4.9%
Lake of the Woods	2.6%	Watonwan	11.4%
Le Sueur	6.1%	Wilkin	4.7%
Lincoln	6.5%	Winona	4.2%
Lyon	10.5%	Wright	5.4%
Mahnomen	2.4%	Yellow Medicine	5.8%
Marshall	2.7%	Unknown/missing	0.6%
• 1			D 7

## Weekly Percent of Tests Positive by County of Residence

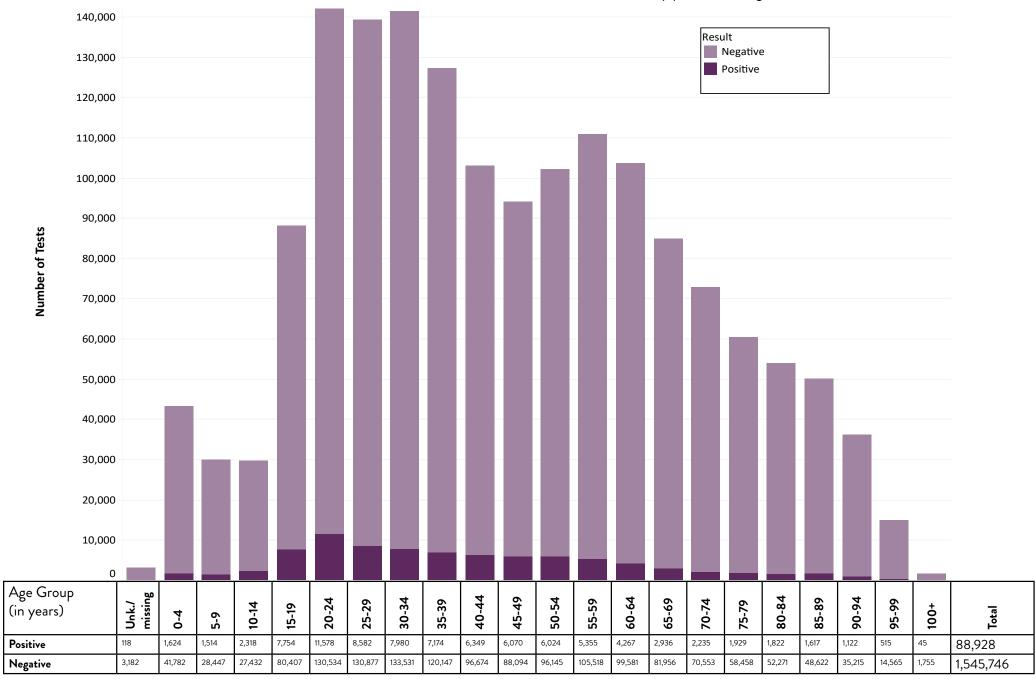
Percent of positive tests by county of residence in Minnesota by week of specimen collection. Only tests reported by laboratories reporting both positive and negative results are included in positivity calculations. Percent positive is the percent of positive tests from the total number of tests by county of residence.



Downloadable CSV file of current data for these maps is provided at: Minnesota COVID-19 Weekly Report (https://www.health.state.mn.us/diseases/coronavirus/stats/index.html)

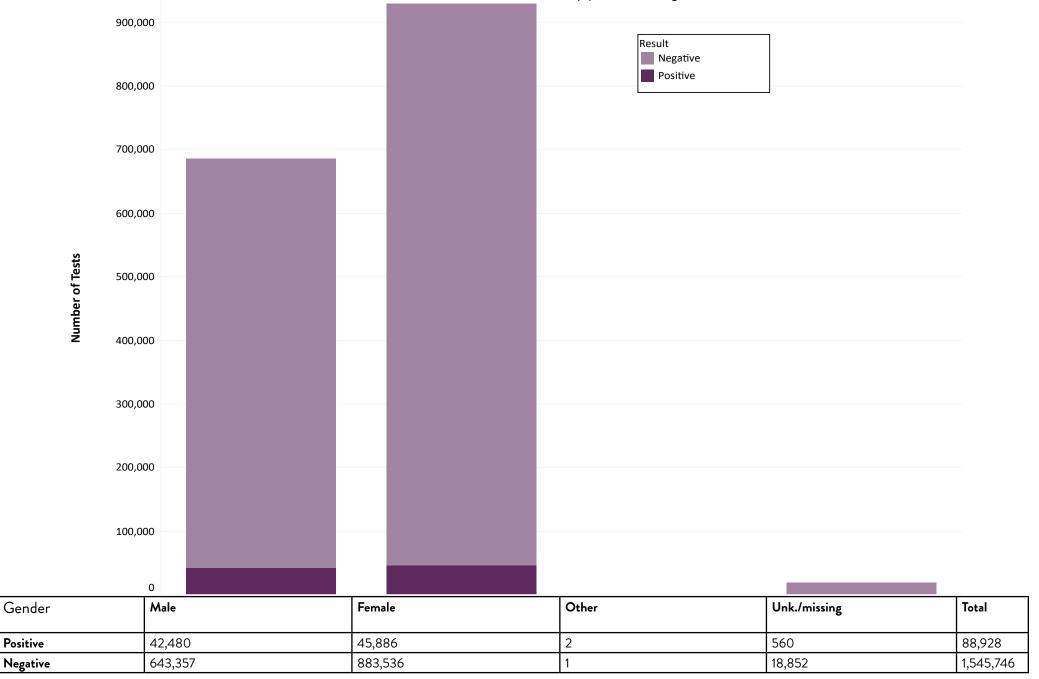
# Testing Demographics: Age

Number of positive and negative tests by age group. Only tests reported by laboratories reporting both positive and negative results are included in positivity calculations, inconclusive test results are not included (inconclusive test results are those that are not clearly positive or negative).



# Testing Demographics: Gender

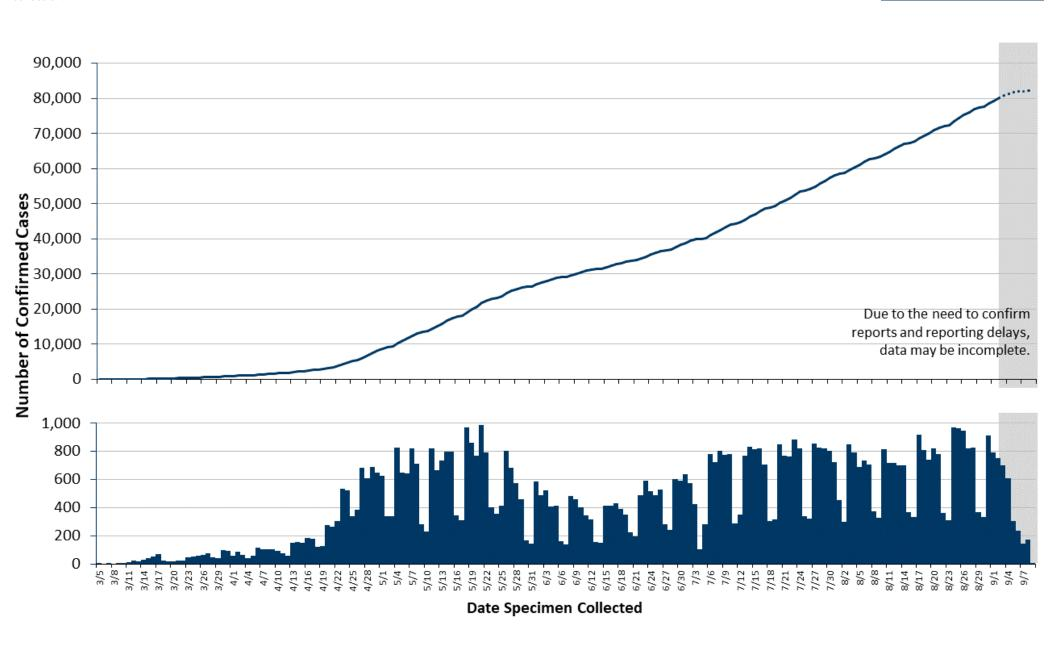
Number of positive and negative tests by gender. Only tests reported by laboratories reporting both positive and negative results are included in positivity calculations, inconclusive test results are not included (inconclusive test results are those that are not clearly positive or negative).



# Laboratory Confirmed Cases

82,249
Total Confirmed Cases
(cumulative)

Confirmed cases are individual people who live in Minnesota that tested positive for COVID-19. Cases are represented by the initial date of positive specimen collection.

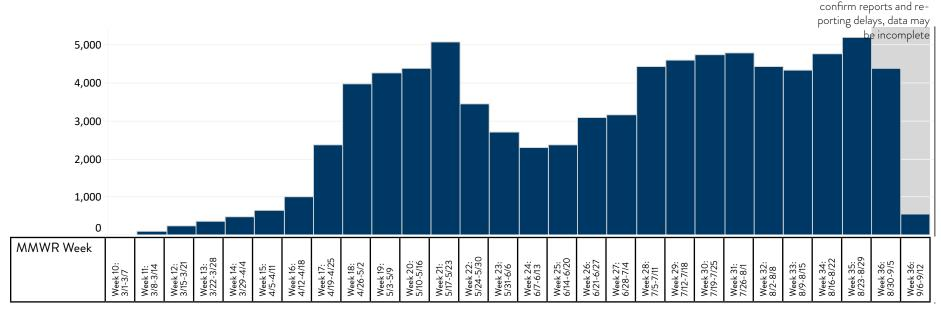


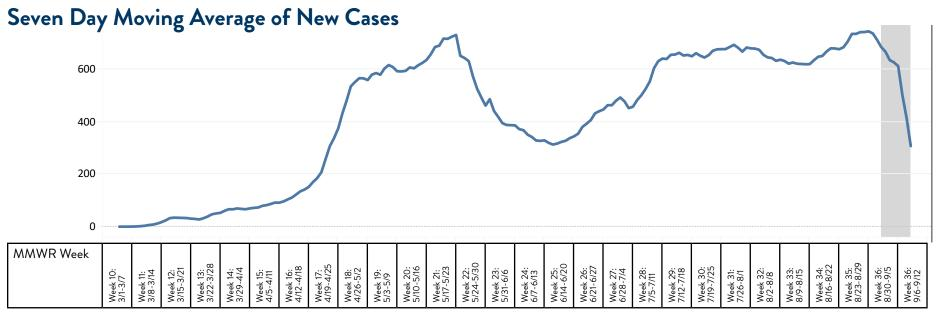
■ Tables of current data: Minnesota Situation Update for Coronavirus Disease 2019 (COVID-19) (https://www.health.state.mn.us/diseases/coronavirus/situation.html)

## New Cases by Week, 7-Day Average

Laboratory confirmed cases by week of specimen collection date, and 7-day moving average of new cases.

#### New Cases by Week of Specimen Collection

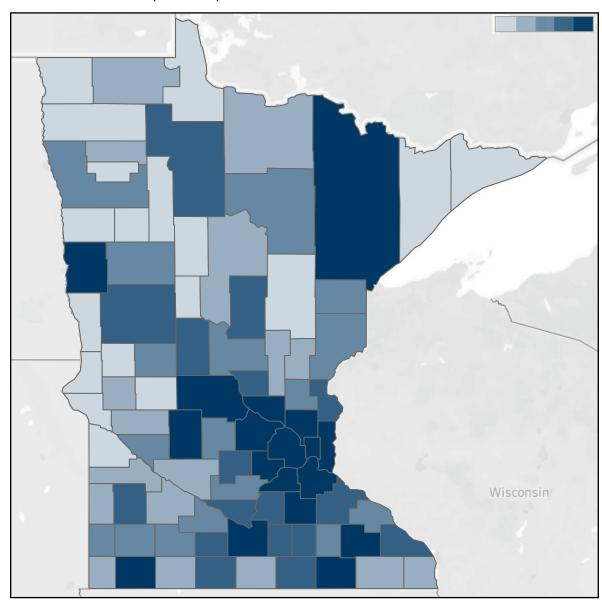




Due to the need to

# Cases by County of Residence Cumulative number of laboratory confirmed cases by county of residence, patients no longer

Cumulative number of laboratory confirmed cases by county of residence, patients no longer needing isolation. Patients no longer needing isolation represents individuals with confirmed COVID-19 who no longer need to self-isolate. MDH does not track cases over time to determine whether they have fully recovered.



- Up to date data for this chart is provided in the Minnesota Situation Update for Coronavirus Disease 2019 (COVID-19) (https://www.health.state.mn.us/diseases/coronavirus/situation.html)
- Confirmed cases by USPS zip code of residence is available as a downloadable CSV file at: Minnesota COVID-19
  Weekly Report (https://www.health.state.mn.us/diseases/coronavirus/stats/index.html)

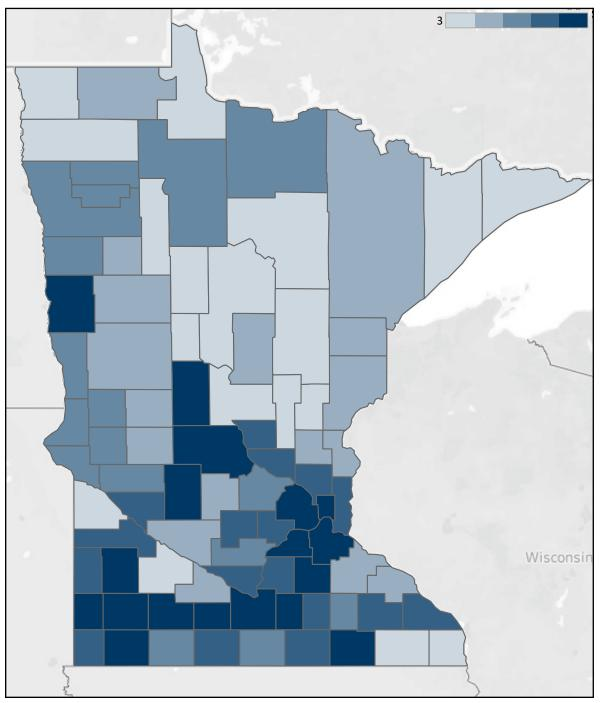
#### 82,249 Total Confirmed Cases (cumulative)

75,425
No Longer Needing Isolation (cumulative)

County	Cases	Cases no longer needing isolation	County	Cases	Cases no longer needing isolation
Aitkin	63	48	Martin	253	229
Anoka	5,167	4,728	McLeod	401	368
Becker	214	197	Meeker	134	110
Beltrami	339	322	Mille Lacs	122	99
Benton	437	411	Morrison	152	121
Big Stone	43	35	Mower	1,219	1,179
Blue Earth	1,468	1,289	Murray	149	140
Brown	139	127	Nicollet	469	427
Carlton	209	194	Nobles	1,899	1,856
Carver	1,221	1,163	Norman	48	46
Cass	110	103	Olmsted	2,147	2,015
Chippewa	165	143	Otter Tail	322	293
Chisago	376	318	Pennington	102	92
Clay	1,045	862	Pine	173	157
Clearwater	21	19	Pipestone	198	180
Cook	6	6	Polk	227	201
Cottonwood	208	201	Роре	72	65
Crow Wing	362	298	Ramsey	9,805	9,075
Dakota	6,629	6,098	Red Lake	35	29
Dodge	170	157	Redwood	78	66
Douglas	193	168	Renville	99	78
Faribault	120	115	Rice	1,241	1,196
Fillmore	89	86	Rock	119	109
Freeborn	441	399	Roseau	92	74
Goodhue	284	252	Scott	2,217	2,061
Grant	56	52	Sherburne	985	915
Hennepin	24,389	22,443	Sibley	150	139
Houston	91	77	St. Louis	1,073	879
Hubbard	52	46	Stearns	3,476	3,289
Isanti	207	181	Steele	488	434
Itasca	225	188	Stevens	78	50
Jackson	100	95	Swift	74	64
Kanabec	76	59	Todd	461	451
Kandiyohi	868	826	Traverse	27	21
Kittson	12	7	Wabasha	140	123
Koochiching	95	86	Wadena	57	49
Lac qui Parle	26	18	Waseca	353	264
Lake	44	34	Washington	3,316	3,062
Lake of the Woods	16	10	Watonwan	455	439
Le Sueur	417	380	Wilkin	53	47
Lincoln	76	70	Winona	638	488
Lyon	589	537	Wright	1,397	1,271
Mahnomen	39	35	Yellow Medicine	120	93
Marshall	46	38	Unknown/missing	192	160

## Cumulative Case Rate by County of Residence

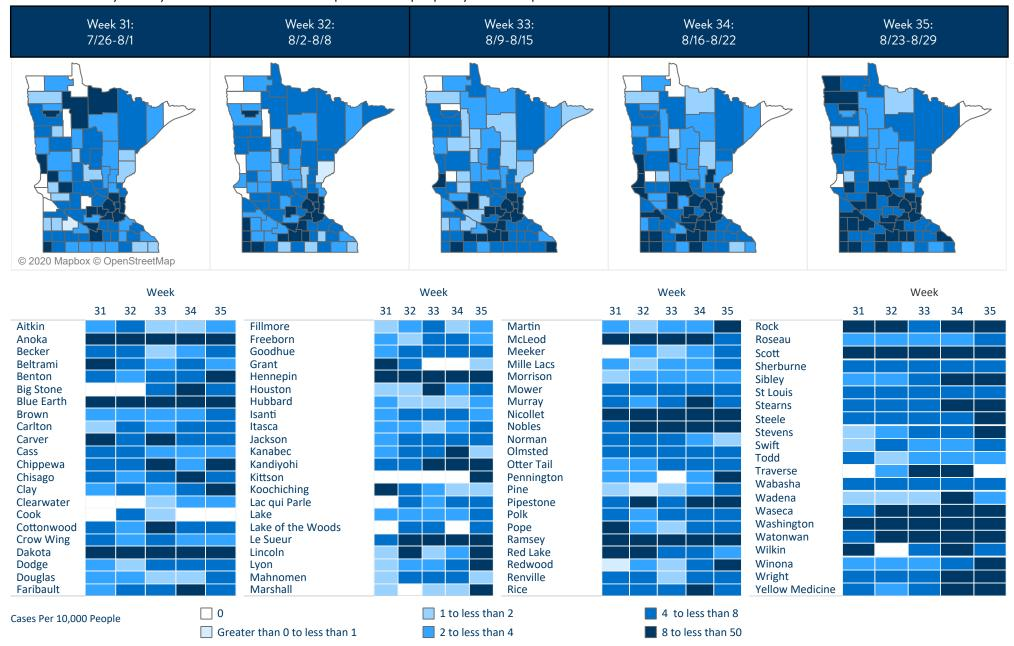
Cumulative number of cases by county of residence per 10,000 people.



		per 10,000 people	
County	Cumulative Rate	County	Cumulative Rate
Aitkin	40	Martin	127
Anoka	149	McLeod	112
Becker	63	Meeker	58
Beltrami	74	Mille Lacs	47
Benton	110	Morrison	46
Big Stone	86	Mower	308
Blue Earth	221	Murray	178
Brown	55	Nicollet	139
Carlton	59	Nobles	870
Carver	122	Norman	73
Cass	38	Olmsted	140
Chippewa	137	Otter Tail	56
Chisago	69	Pennington	72
Clay	166	Pine	59
Clearwater	24	Pipestone	216
Cook	11	Polk	72
Cottonwood	183	Pope	66
Crow Wing	57	Ramsey	181
Dakota	159	Red Lake	87
Dodge	83	Redwood	51
Douglas	52	Renville	67
Faribault	86	Rice	189
Fillmore	43	Rock	126
Freeborn	144	Roseau	60
Goodhue	61	Scott	155
Grant	94	Sherburne	106
Hennepin	197	Sibley	101
Houston	49	St. Louis	54
Hubbard	25	Stearns	222
Isanti	53	Steele	133
Itasca	50	Stevens	80
Jackson	100	Swift	79
Kanabec	47	Todd	189
Kandiyohi	203	Traverse	81
Kittson	28	Wabasha	65
Koochiching	75	Wadena	42
Lac qui Parle	38	Waseca	188
Lake	42	Washington	131
Lake of the Woods	42	Watonwan	415
Le Sueur	149	Wilkin	84
Lincoln	133	Winona	125
Lyon	228	Wright	105
Mahnomen	71	Yellow Medicine	122
Marshall	49		

## Weekly Case Rate by County of Residence

Number of cases by county of residence in Minnesota per 10,000 people by week of specimen collection.

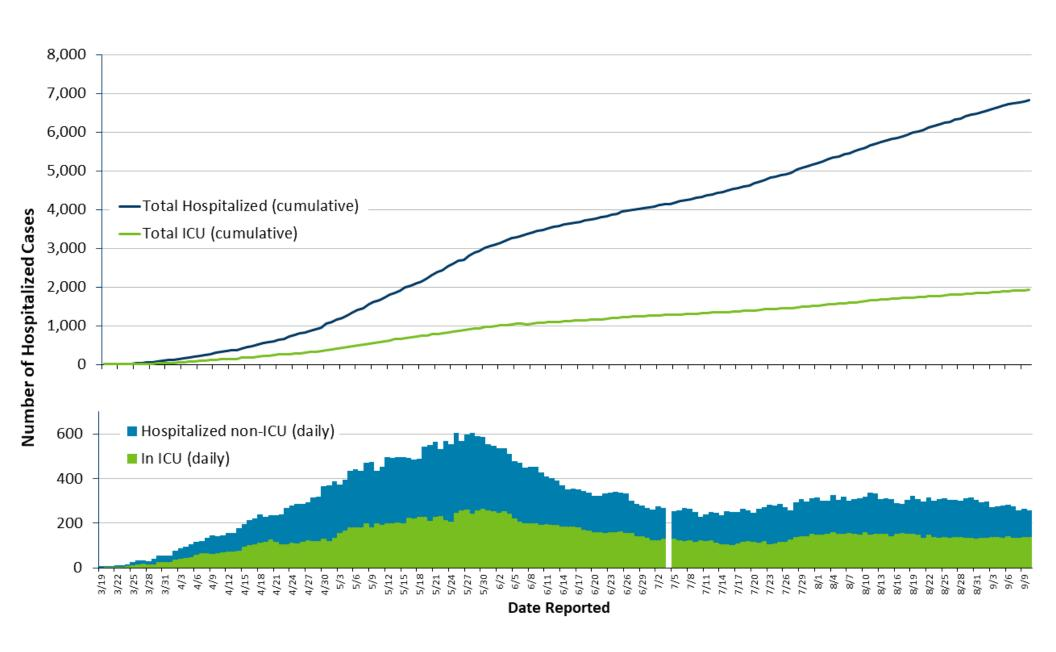


Downloadable CSV file of current data for these maps is provided at: Minnesota COVID-19 Weekly Report (https://www.health.state.mn.us/diseases/coronavirus/stats/index.html)

# Hospitalizations, ICU Hospitalizations

6,830
Total Hospitalizations (cumulative)

1,927
Total ICU Hospitalizations (cumulative)

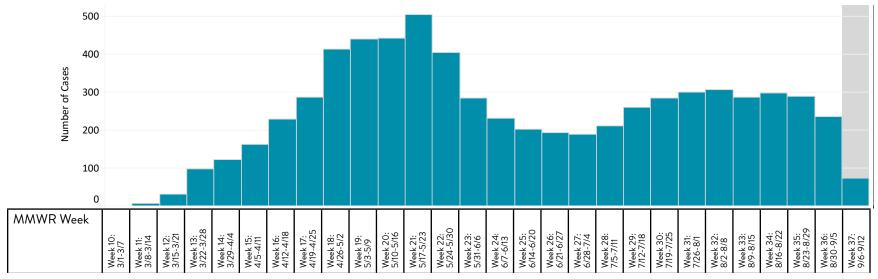


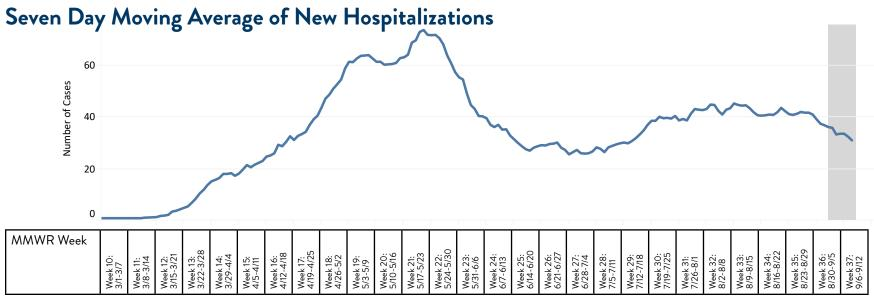
<sup>■</sup> Tables of current data: Minnesota Situation Update for Coronavirus Disease 2019 (COVID-19) (https://www.health.state.mn.us/diseases/coronavirus/situation.html)

# Hospitalizations by Week, 7-Day Average

Laboratory confirmed cases by week of initial hospitalization, and 7-day moving average of new hospitalizations.

#### New Hospitalization by Week First Hospital Admission

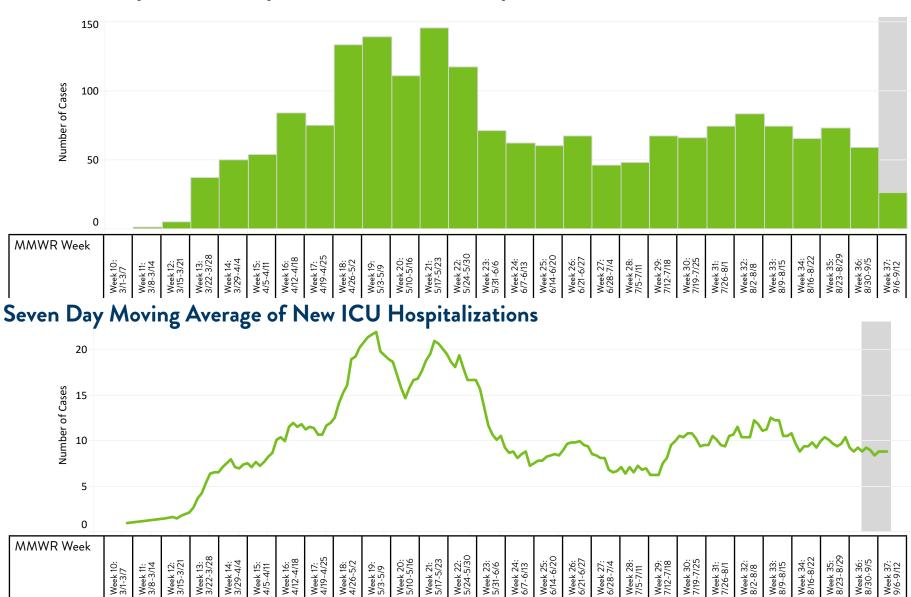




## ICU Hospitalizations by Week, 7-Day Average

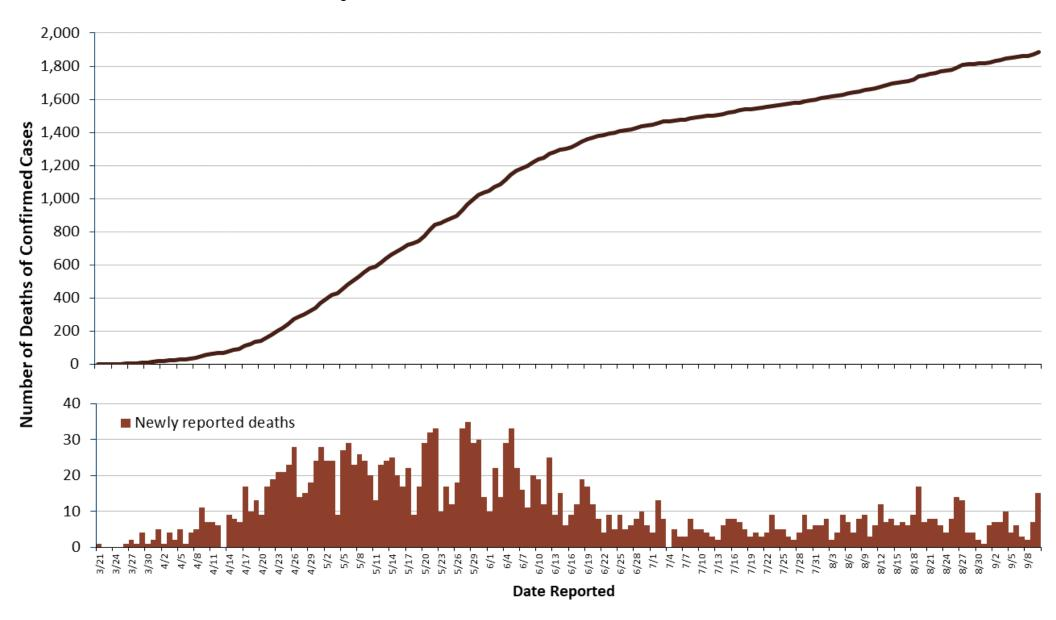
Laboratory confirmed cases by week of ICU hospital admission, and 7-day moving average of new ICU hospitalizations.

#### New ICU Hospitalizations by Week of First ICU Hospital Admission



#### **Deaths**

Deaths are confirmed deaths due to COVID-19, and have a positive laboratory-confirmed PCR test for SARS-CoV-2, and either COVID-19 is listed on the death certificate, or clinical history/autopsy findings that provide evidence that the death is related to COVID-19 without an alternative cause (i.e. drowning, homicide, trauma, etc.).

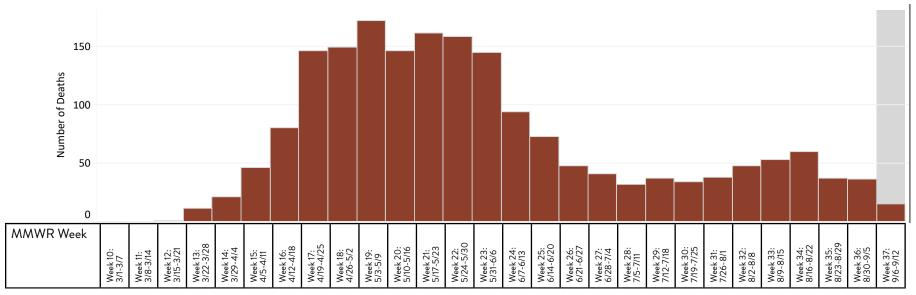


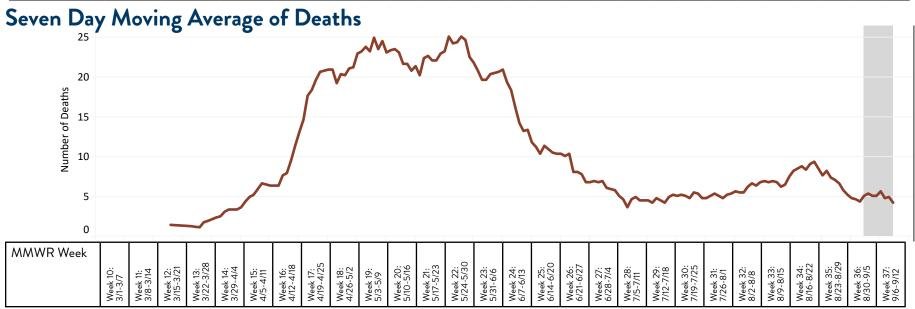
■ Tables of current data: Minnesota Situation Update for Coronavirus Disease 2019 (COVID-19) (https://www.health.state.mn.us/diseases/coronavirus/situation.html)

## Deaths by Week, 7-Day Average

Laboratory confirmed cases by week of death, and 7-day moving average of deaths.

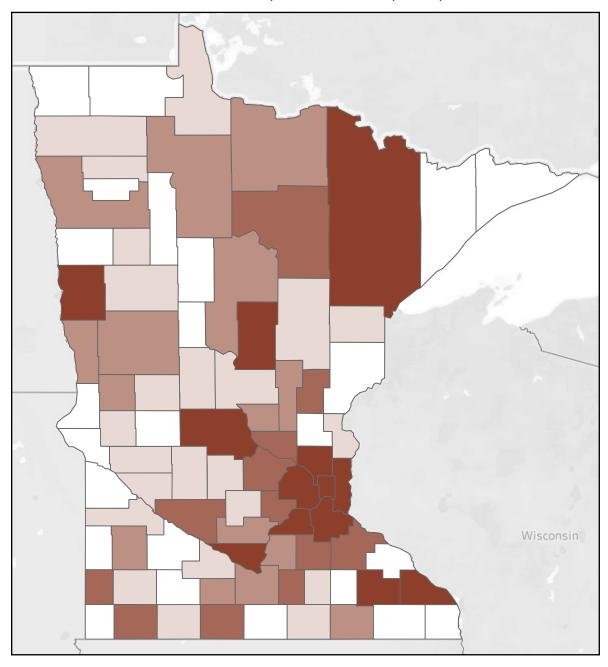






# Deaths by County of Residence

Cumulative number of deaths in laboratory confirmed cases by county of residence.



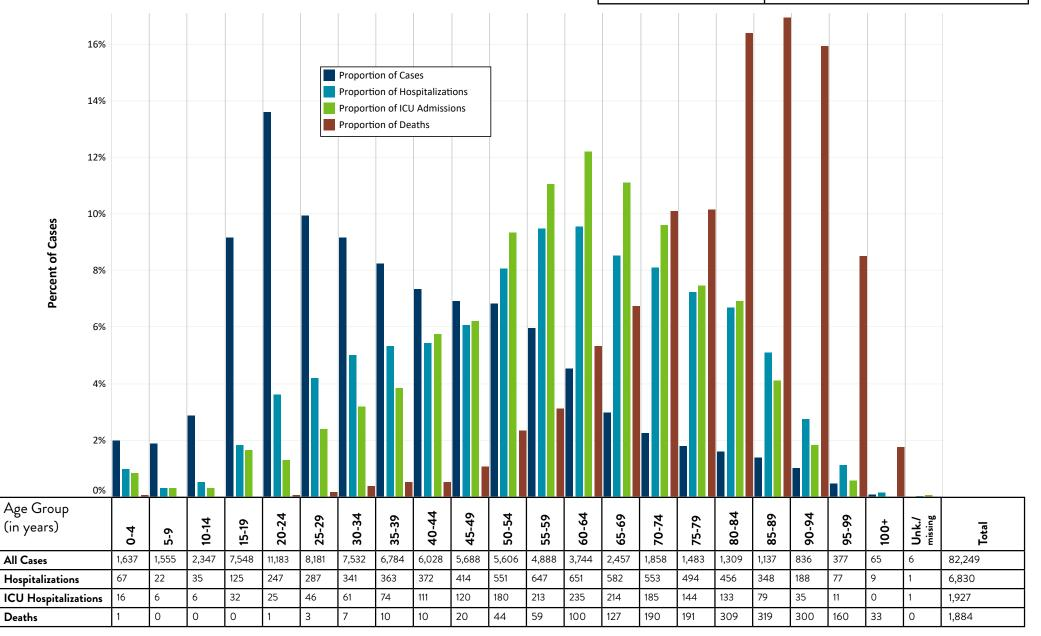
 Up to date data for this chart is provided in the Minnesota Situation Update for Coronavirus Disease 2019 (COVID-19) (https://www.health.state.mn.us/diseases/coronavirus/situation.html)

	Total Deaths (cumulative)		
County	Deaths	County	Deaths
Aitkin	1	Martin	9
Anoka	125	McLeod	1
Becker	2	Meeker	2
Beltrami	3	Mille Lacs	3
Benton	3	Morrison	1
Big Stone	0	Mower	3
Blue Earth	5	Murray	2
Brown	2	Nicollet	16
Carlton	1	Nobles	13
Carver	7	Norman	0
Cass	3	Olmsted	26
Chippewa	1	Otter Tail	4
Chisago	1	Pennington	1
Clay	40	Pine	0
Clearwater	0	Pipestone	9
Cook	0	Polk	4
Cottonwood	0	Pope	0
Crow Wing	18	Ramsey	305
Dakota	120	Red Lake	0
Dodge	0	Redwood	0
Douglas	1	Renville	6
Faribault	0	Rice	8
Fillmore	0	Rock	0
Freeborn	1	Roseau	0
Goodhue	9	Scott	32
Grant	4	Sherburne	13
Hennepin	896	Sibley	3
Houston	0	St. Louis	25
Hubbard	0	Stearns	23
Isanti	0	Steele	2
Itasca	13	Stevens	1
Jackson	1	Swift	1
Kanabec	7	Todd	2
Kandiyohi	1	Traverse	0
Kittson	0	Wabasha	0
Koochiching	3	Wadena	0
Lac qui Parle	0	Waseca	6
Lake	0	Washington	55
Lake of the Woods	1	Watonwan	4
Le Sueur	3	Wilkin	3
Lincoln	0	Winona	17
Lyon	3	Wright	6
Mahnomen	1	Yellow Medicine	1
Marshall	1	Unknown/missing	0
. 1 *	<u> </u>	Suscinimanila	D 21

# Demographics: Age

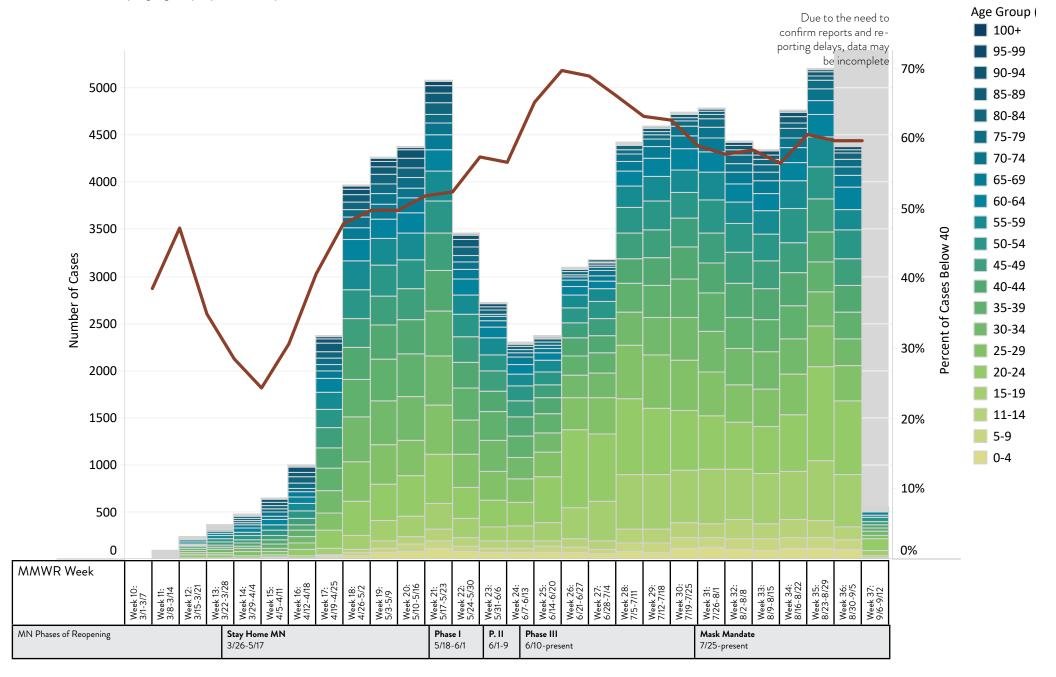
Age groups, median age, and range for confirmed cases.

	Median Age (Range) in Years
All Cases	35 (<1 month – 109)
Non-Hospitalized Cases	34 (<1 month - 109)
Hospitalizations	59 (<1 month - 105)
ICU Hospitalizations	61 (<1 month - 99)
Deaths	83 (<1 - 109)



# Number of Cases by Age Group and Specimen Collection Date

Confirmed cases by age group by date of specimen collection in Minnesota.



Downloadable CSV file of current data for this graph is provided at: Minnesota COVID-19 Weekly Report (https://www.health.state.mn.us/diseases/coronavirus/stats/index.html)

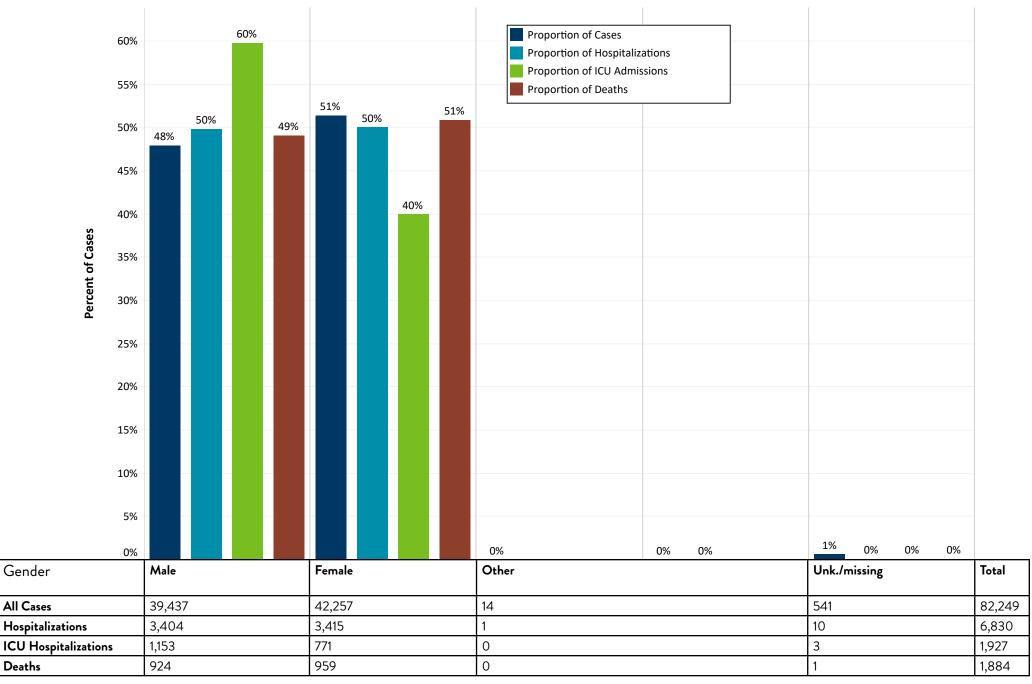
# Demographics: Gender

Gender

**All Cases** 

Deaths

Gender for confirmed cases. Gender is collected during case interview and is self-reported.



# Demographics: Race & Ethnicity

Race and ethnicity is reported during case interview. Individuals who report more than one race are categorized into the multiple race category.

1,454

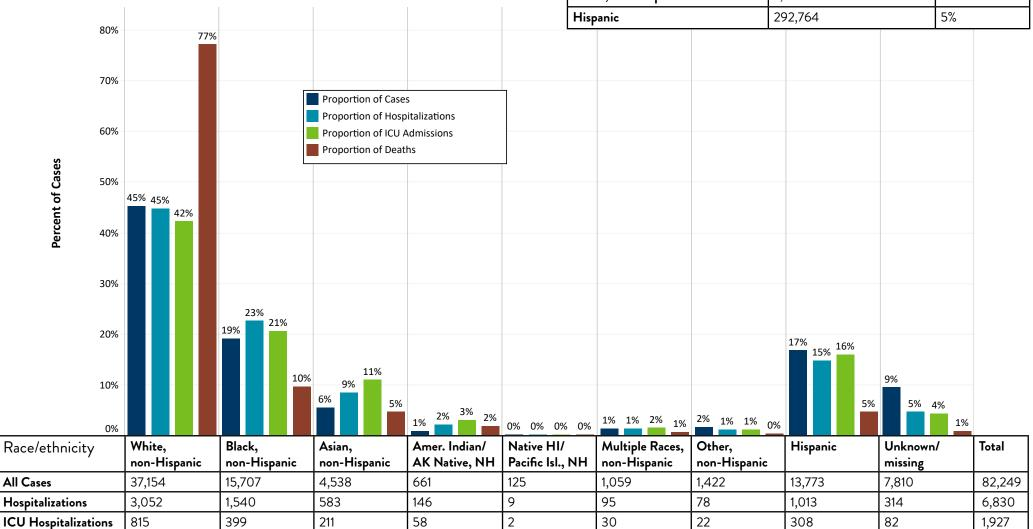
Deaths

183

Race/Ethnicity	Minnesota Population (2018)	% of Population
White, non-Hispanic	4,438,071	80%
Black, non-Hispanic	336,505	6%
Asian, non-Hispanic	260,797	5%
American Indian/Alaska Native, non-Hispanic	53,168	1%
Native Hawaiian/Pacific Islander, non-Hispanic	1,799	<1%
Multiple Races, non-Hispanic	137,233	2%
Other, non-Hispanic	7,021	<1%
Hispanic	292,764	5%

87

15



13

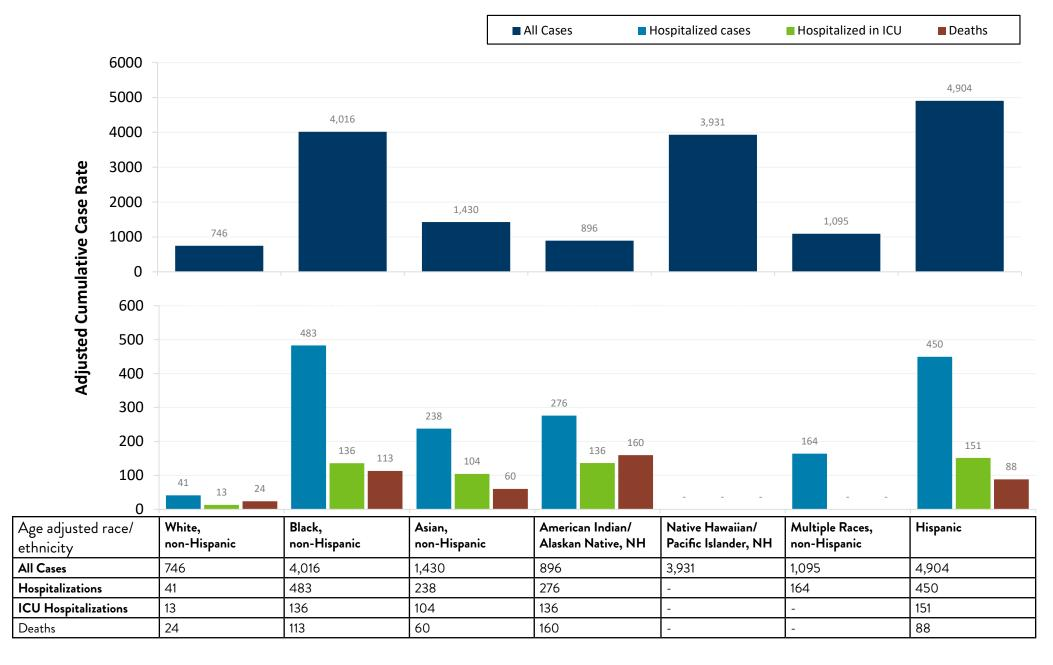
88

35

1,884

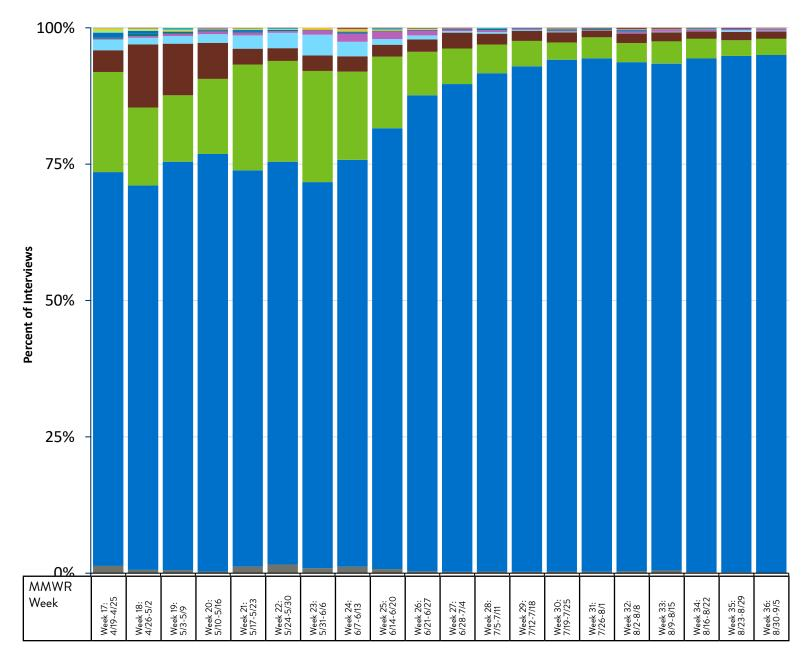
# Age-Adjusted Race & Ethnicity Rates

Age-adjusted rates allow us to compare rates for racial and ethnic groups that have very different age distributions in Minnesota; they essentially allow us to look at what the rates would be if the underlying population age distribution was the same for all races. Rates have been suppressed when total cases are less than 25. Cumulative case rate is the number of cases by race or ethnicity per 100,000 people in Minnesota.



# Demographics: Interview Language

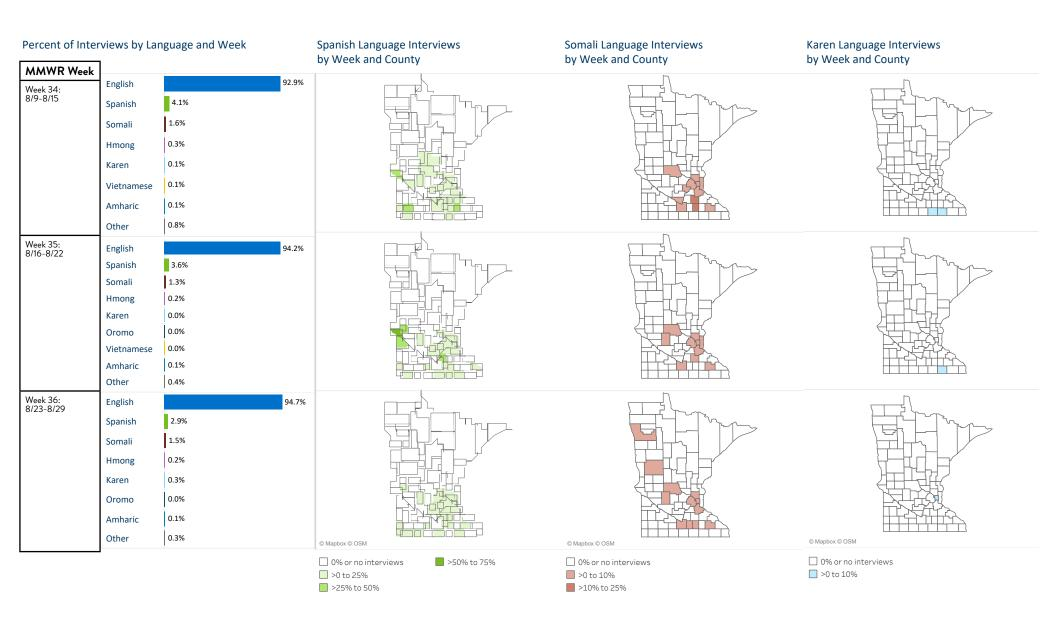
Language needs for cases interviewed by specimen collection date week. It is assumed that any interview recorded as not needing an interpreter was conducted in English.



Language	Total % of
	Interviews
Mandarin	<1%
Cantonese	<1%
Russian	<1%
Arabic	<1%
Vietnamese	<1%
Laotian	<1%
<ul><li>Amharic</li></ul>	<1%
Oromo	<1%
<ul><li>Hmong</li></ul>	<1%
Karen	1%
Somali	4%
Spanish	11%
<ul><li>English</li></ul>	83%
Other	1%

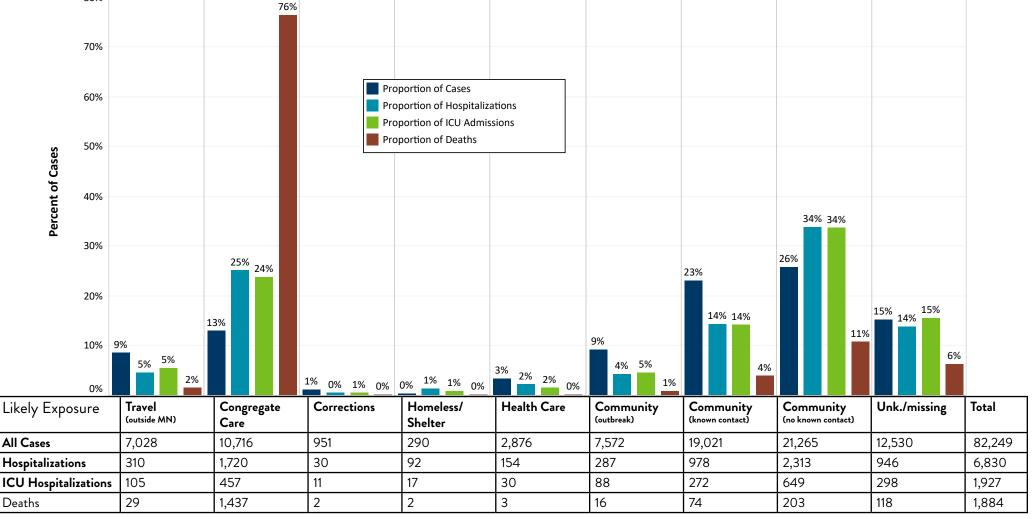
# Interview Language by County of Residence

Percent of interviews by language and week of specimen collection by county of residence.



# Likely Exposure

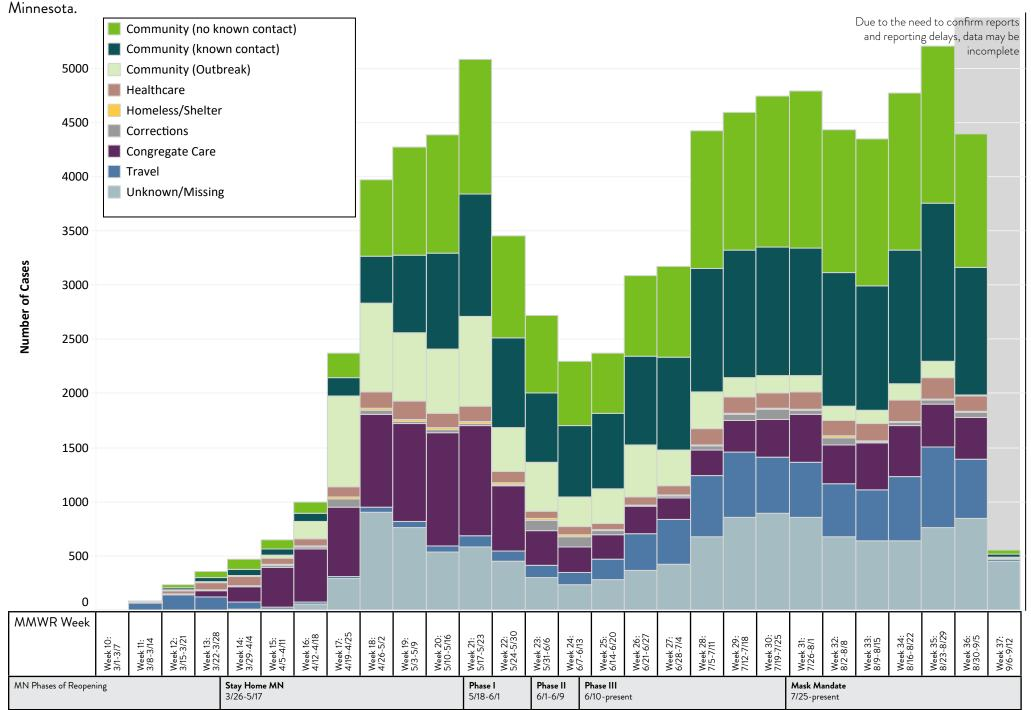
Exposure data is collected at case interview. Cases are categorized according to a hierarchy following the order of exposure type: outbreak, travel, LTC staff and residents, corrections, homeless shelter, acute health care, community-exposure with known contact, community-no known exposure.



- Community (outbreak): Case was exposed to a known outbreak setting in Minnesota that is not also a congregate living setting (e.g., long-term care, corrections, shelter) or health care setting. This includes restaurant/bars, sports, worksites that are not living settings, etc.
- Travel: Case traveled outside of Minnesota in the 2 weeks before illness.
- Congregate Care Setting: Residents, and staff who are not part of a non-congregate care setting outbreak and did not have an exposure to a positive household member. Congregate care settings include long-term care facilities (LTCF), assisted living facilities, group homes, or residential behavioral health (RBH) facilities.
- Corrections: Inmates who were exposed while incarcerated, and staff of a jail/prison setting who are not part of a non-corrections outbreak and did not have an exposure to a positive household member.
- Homeless/Shelter: Residents/guests, and staff who are not part of a non-shelter outbreak and did not have an exposure to a positive household member.
- Health Care: Patients who were part of nosocomial outbreaks, and staff who are not part of a non-acute health care setting outbreak and did not have an exposure to a positive household member.
- Community (known contact with confirmed case): Case has a known exposure to a positive case and does not fit into any of the previous categories.
- Community (unknown contact with confirmed case): Case has no known exposure to a positive case and does not fit into any of the previous categories.

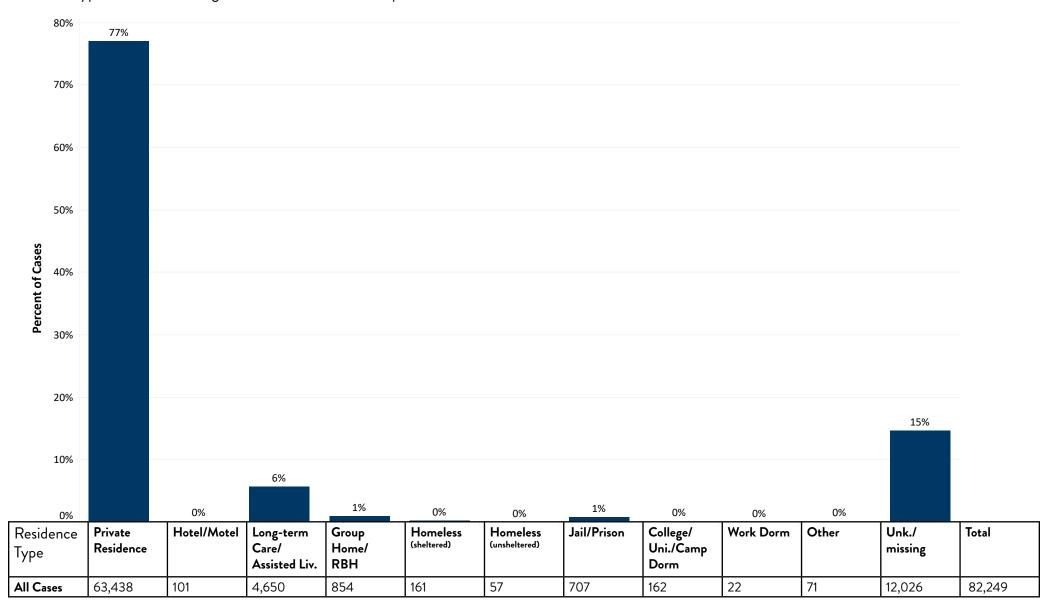
# Cases by Likely Exposure and Specimen Collection Date

Confirmed cases by likely exposure by specimen collection date. This chart shows how exposure to COVID-19 has changed over time during the pandemic in

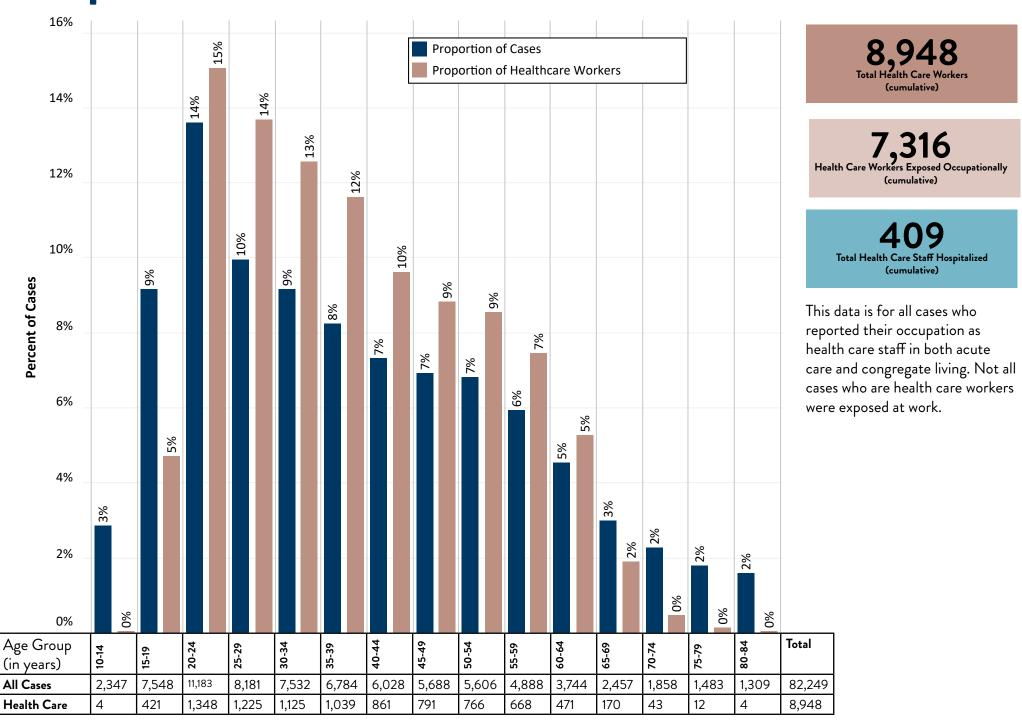


# Residence Type

Residence type is collected during case interview and is self-reported.



# Occupational Related Cases: Health Care

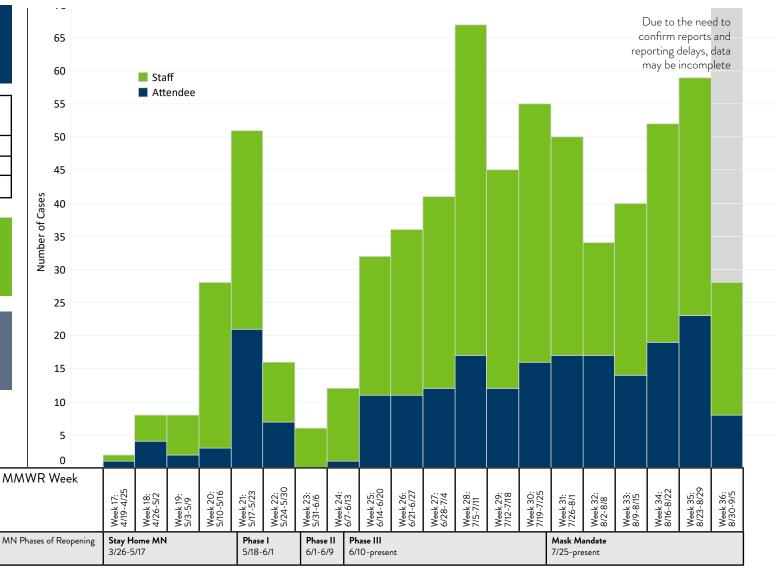


# Potential Exposure in Child Care Settings

Lab confirmed cases of COVID-19 with potential exposure in child care settings by specimen collection date. Confirmed cases include children and staff that attended a child care program while infectious, or who test positive and attended a child care program that reported a confirmed case in the past 28 days. Child care programs included: licensed child care centers, certified centers, summer day camps, and school-age care during peacetime emergency. Does not include in-home child cares.



Total Child Care Attendees (cumulative)

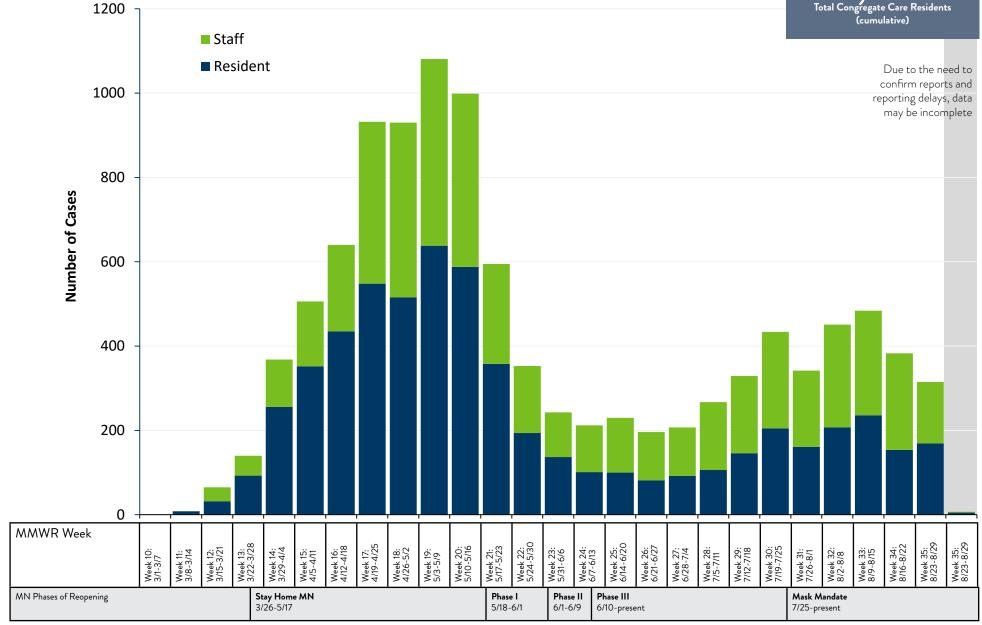


# Cases Associated with Congregate Care Settings

Lab-confirmed cases of COVID-19 associated with staff and residents living in congregate settings by specimen collection date. Congregate care settings include nursing homes, assisted living-type facilities, group homes, and other communal-living settings with a healthcare component.

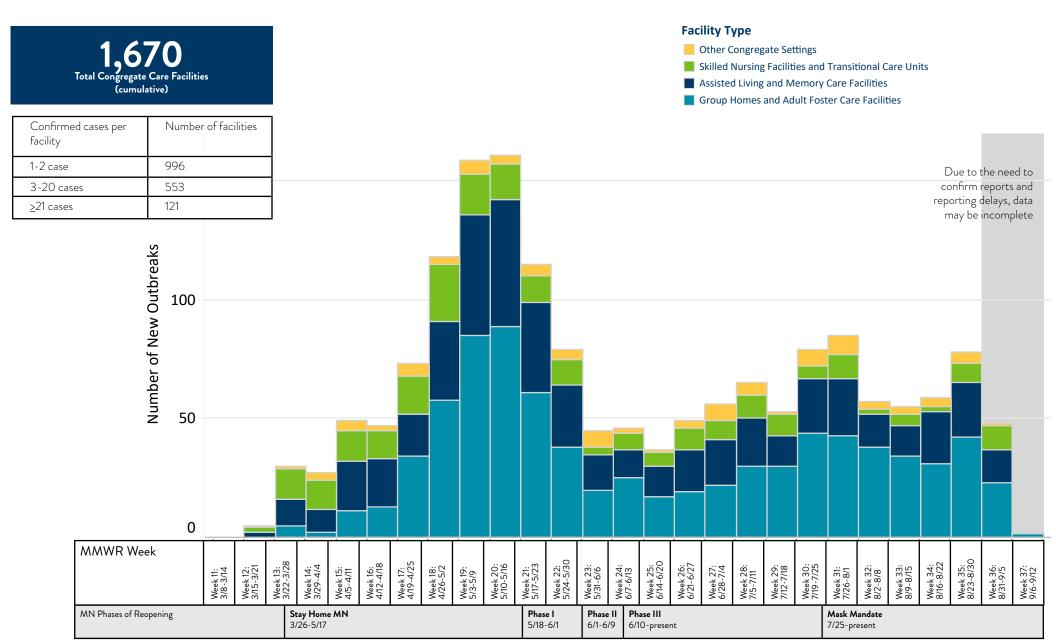
4,799
Total Congregate Care Staff (cumulative)

5,920
Total Congregate Care Residents
(cumulative)



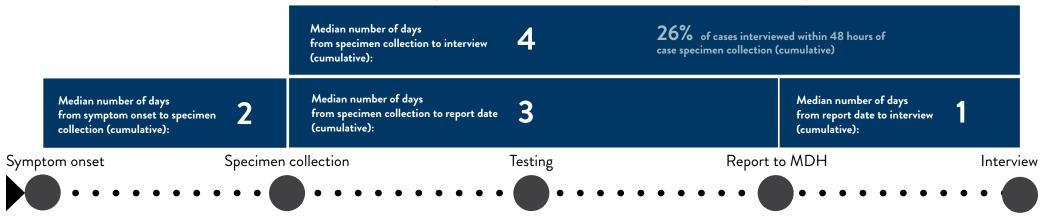
# Congregate Care Facility Outbreaks

Congregate care facilities with confirmed cases in residents, staff, and visiting providers by specimen date. Congregate care settings include nursing homes, assisted living-type facilities, group homes, and other communal-living settings with a healthcare component.

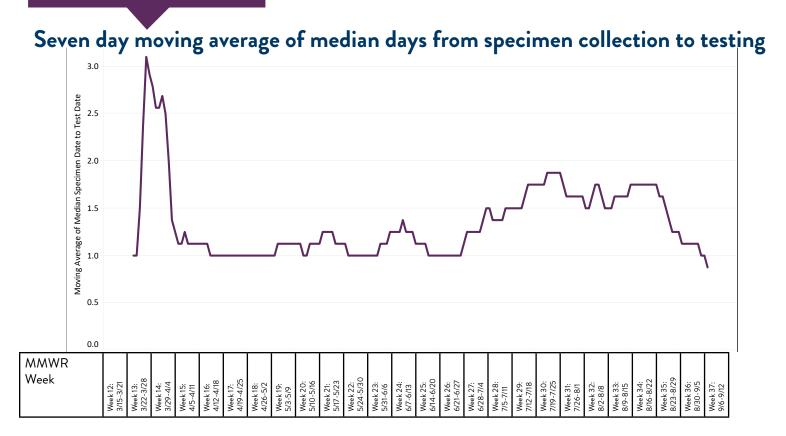


<sup>■</sup> A list of Congregate Care Facilities reporting an exposure in the last 28 days from a case of COVID-19 in a resident, staff person, or visiting provider by county is available in the Minnesota Situation Update for Coronavirus Disease 2019 (https://www.health.state.mn.us/diseases/coronavirus/situation.html)

# Response Metrics: Testing and Interview Timing



Median number of days from specimen collection to testing (cumulative):



# Syndromic Surveillance

These syndromic surveillance data come from the Encounter Alert Service (EAS), which is utilizing an existing service to support and leverage the development of this activity. These data provide situational awareness to help inform public health decision making, resource allocation, and other actions.

Syndromic surveillance is a type of public health surveillance that uses near real-time data to help identify unusual activity that might need further investigation. These data help public health officials detect, monitor, and respond quickly to local public health threats and events of public health importance. The Minnesota Department of Health is currently using data on COVID-19-related symptoms and chief complaints reported during emergency department and inpatient hospital visits to identify trends. This data can provide an early signal that something is happening in a community with the outbreak even if case counts are not increasing at that time.

Data include emergency-department and inpatient hospital visits for COVID-like illness through September 6, 2020. Categories are based upon discharge diagnosis codes.

Through September 6, 2020, these data represent all patients from about 124 hospitals in Minnesota, covering approximately 88% of the hospital beds statewide. Efforts are underway to expand hospitals to more fully represent the state.

