

This MDH Weekly COVID-19 Report presents data in an easy to interpret way and enhances the information provided in the daily Situation Update for COVID-19 web page with trends and situational insights as well as trends over time.

- <u>Minnesota Situation Update for Coronavirus Disease 2019 (COVID-19) (https://www.health.state.mn.us/diseases/coronavirus/situation.html)</u> updated daily at 11 a.m.
- Coronavirus Disease 2019 (COVID-19) (https://www.cdc.gov/coronavirus/2019-nCoV/)
- Neighboring states' COVID-19 information:
  - Wisconsin: COVID-19 (Coronavirus Disease) (https://www.dhs.wisconsin.gov/covid-19/)
  - <u>Iowa: Novel Coronavirus (COVID-19) (https://idph.iowa.gov/Emerging-Health-Issues/Novel-Coronavirus)</u>
  - North Dakota: Coronavirus (https://www.health.nd.gov/diseases-conditions/coronavirus/)
  - South Dakota: Novel Coronavirus Updates and Information (https://doh.sd.gov/news/Coronavirus.aspx)

#### Contents

| About Minnesota COVID-19 Data2  |
|---|
| COVID-19 Overview Summary3  |
| Laboratory Tests for COVID-19   |
| Positive COVID-19 Cases   |
| Cases by County of Residence  |
| Hospitalizations, ICU Hospitalizations  |
| COVID-19 Deaths19Deaths by Week, 7-Day Average20Deaths by County of Residence21 |
| Demographics: Age   |
| Demographics: Gender24  |
| Demographics: Race & Ethnicity  |
| Demographics: Interview Language  |

| Likely ExposureCases by Likely Exposure and Specimen Collection Date                     |    |
|--|----|
| Residence Type   | 32 |
| Cases among Health Care Workers<br>High Risk Exposures in Health Care Workers            |    |
| Potential Exposure in Child Care Settings  | 35 |
| Cases Associated with Pk-12 School Buildings<br>PreK-12 School Buildings Reporting Cases |    |
| Cases that have an Affiliation with Institutes of Higher Education (IHE)                 |    |
| Cases Associated with Congregate Care Settings<br>Congregate Care Facility Outbreaks     |    |
| Response Metrics: Testing and Interview Timing   | 42 |
| Syndromic Surveillance   | 43 |
|  |    |

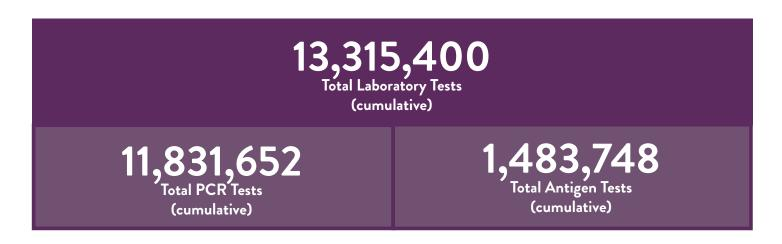
# About Minnesota COVID-19 Data

- Data is for cases that were tested and returned positive. Many people with COVID-19 are not tested, so the cases in this report represent only a fraction of the total number of people in Minnesota who have had COVID-19.
  - The COVID-19 case definition now includes both polymerase chain reaction (PCR) testing and antigen testing. Positive PCR test results are considered confirmed cases. Positive antigen test results are considered probable cases.
- All data is preliminary and may change as cases are investigated.
  - Many data points are collected during case interviews. Data presented below is for all cases, regardless of interview status. Data for cases pending interview may be listed as "unknown/missing".
- Weekly data is reported by MMWR week, which is the week of the year assigned by the National Notifiable Diseases Surveillance System for the purposes of disease reporting and publishing.
- Numbers listed as cumulative total are cumulative since Jan. 20, 2020 for confirmed (PCR) tests and cases, and since Sept. 1, 2020 for probable (antigen) tests and cases.



health.mn.gov/coronavirus

### **COVID-19 Overview Summary**





40,362
Total Hospitalizations
(cumulative)

8,187
Total ICU Hospitalizations
(cumulative)

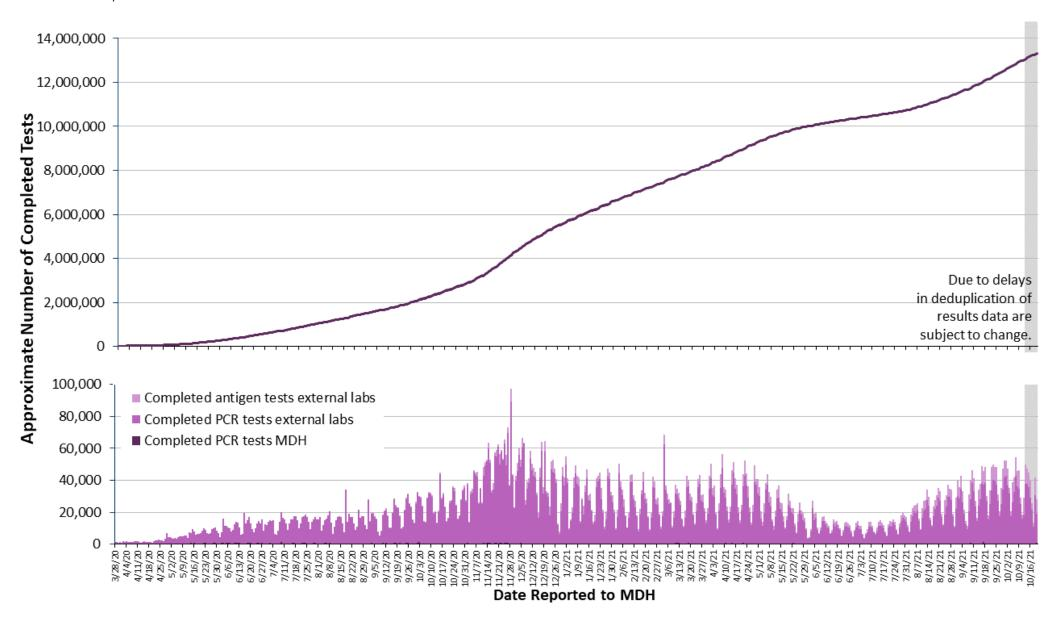
8,515
Total Deaths
(cumulative)

740,705
Total No Longer Needing Isolation (cumulative)

#### **Laboratory Tests for COVID-19**

13,315,400
Total Laboratory Tests
(cumulative)

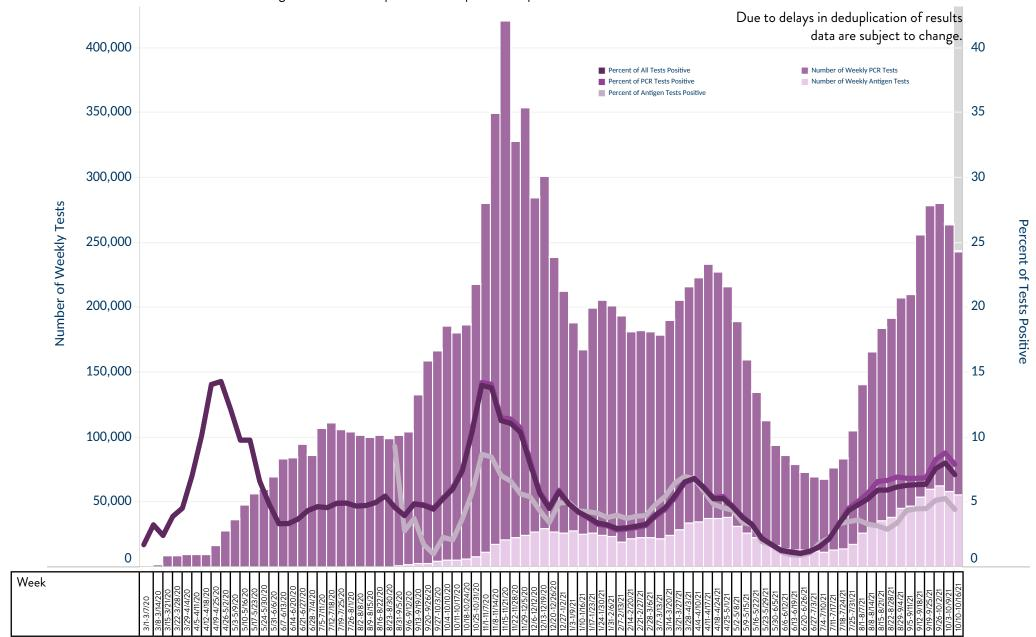
Testing numbers show how many total tests have been done for people who live in Minnesota. Some people get tested more than once. Tests are reported per test to account for changes in testing capacity and for individuals who are tested more than once over the course of the pandemic. Total laboratory tests includes both PCR and antigen tests. Tests are reported by the date the test was run in the laboratory.



■ Current data: Minnesota Situation Update for Coronavirus Disease 2019 (COVID-19) (https://www.health.state.mn.us/diseases/coronavirus/situation.html)

#### Number of Tests and Percent Positive by Week

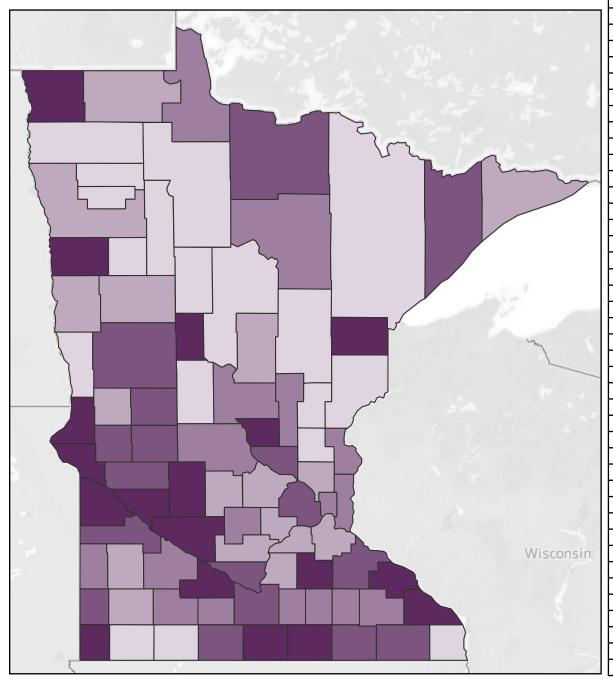
Number of tests and percentage positive by date of laboratory testing. Only tests reported by laboratories reporting both positive and negative results are included in positivity calculations. Numbers include both PCR and antigen tests. Percent positive is the percent of positive tests from the total number of tests.



#### Laboratory Test Rates by County of Residence

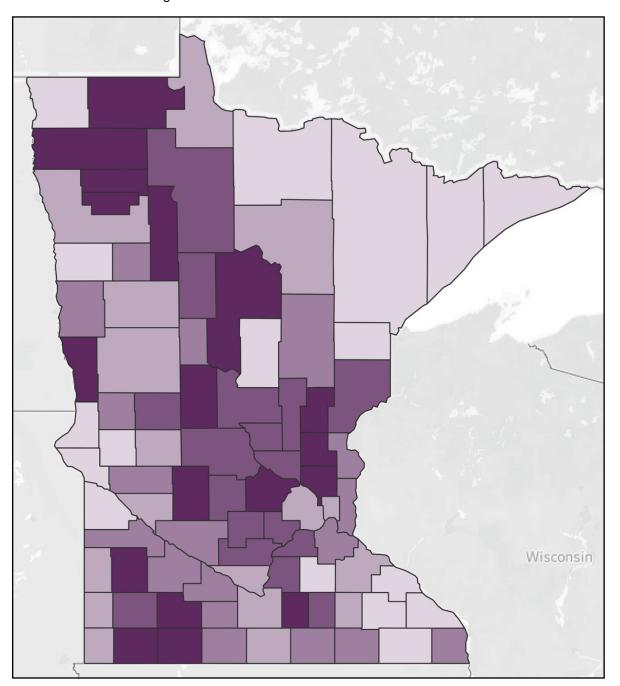
23,608 tests per 10,000 people statewide

Cumulative rate of tests by county of residence per 10,000 people. Only tests reported by laboratories reporting both positive and negative results are included. Numbers include both PCR and antigen tests.



| County         Number of Tests         Countlative Rate         County         Number of Test         Cumulative Rate           Arikin         27,553         17,401         Martin         49,297         24,693           Ancha         709,594         20,424         McLeod         80,802         22,555           Becker         73,378         21,727         Meeker         49,502         21,449           Beltrami         85,852         18,616         Mile Lacs         58,094         22,580           Benton         102,060         25,657         Morrison         77,778         23,243           Blue Earth         16,9303         25,226         Murray         18,098         21,666           Brown         69,376         27,518         Nicollet         80,979         23,970           Carton         100,764         28,352         Nobles         37,978         17,300           Carver         197,910         19,709         Norman         18,017         27,469           Cas         44,024         15,169         Ontest         354,161         23,138           Chisage         124,268         22,707         Pennington         20,114         14,181           Clay  | <i>x</i>          |                 |                 | tests per 10,000 people statewide |                 |                 |  |
|---|-------------------|-----------------|-----------------|-----------------------------------|-----------------|-----------------|--|
| Anolas         709,594         20,424         McLeod         80,802         22,555           Becker         73,378         21,727         Meeker         49,502         21,449           Beltrami         85,852         18,616         Mille Lacs         58,094         22,580           Big Stone         16,984         33,860         Moore         98,874         24,967           Blue Earth         167,303         25,226         Murray         18,098         21,666           Brown         69,376         27,518         Nicellet         80,979         23,970           Carlton         100,764         28,352         Nobles         37,978         17,390           Carlor         197,90         19,709         Norman         18,017         22,469           Cass         44,024         15,169         Olmsted         354,161         23,338           Chisage         124,268         22,707         Pennington         20,114         14,181           Chisage         124,268         22,707         Pennington         20,114         14,181           Chisage         124,268         22,707         Pennington         20,114         14,181           Chisa         11,199 <th>County</th> <th>Number of Tests</th> <th>Cumulative Rate</th> <th>County</th> <th>Number of Tests</th> <th>Cumulative Rate</th>   | County            | Number of Tests | Cumulative Rate | County                            | Number of Tests | Cumulative Rate |  |
| Belter         73,378         21,727         Meeker         49,502         21,449           Beltrami         88,852         18,616         Mille Lacs         88,094         22,580           Benton         102,060         25,657         Morrison         77,178         22,423           Big Stone         116,984         33,860         Mower         198,874         24,967           Bis Earth         167,303         25,226         Muray         18,098         21,666           Brown         69,376         27,518         Nicollist         80,979         23,970           Carlon         100,764         28,352         Nobles         37,978         17,390           Carver         197,910         19,709         Norman         18,017         27,469           Cass         44,024         15,169         Olimsted         354,161         23,138           Chisage         124,268         22,707         Pennington         20,114         14,181           Clay         127,939         20,322         Pine         49,501         17,025           Clawater         13,431         15,242         Pyestone         22,395         14,382           Clay         127,599  | Aitkin            | 27,553          | 17,401          | Martin                            | 49,297          | 24,693          |  |
| Beltrami         85,852         18,616         Mille Lacs         58,094         22,580           Benton         102,000         25,657         Morrison         77,178         23,423           Big Stone         16,984         33,860         Mower         98,874         24,967           Blue Earth         167,303         25,226         Murray         18,098         21,666           Brom         69,376         27,518         Nicellet         80,979         23,970           Carton         110,764         28,352         Nobles         37,978         17,390           Carver         197,910         19,709         Norman         18,017         22,469           Cars         44,024         15,169         Olmsted         354,161         23,338           Chispera         124,268         22,707         Pennigton         20,114         14,418           Chisge         124,268         22,707         Pennigton         20,114         14,418           Clay         127,939         20,322         Pinen         49,591         17,025           Clearwater         13,431         15,242         Pipestone         22,395         24,382           Chock         11,199   | Anoka             | 709,594         | 20,424          | McLeod                            | 80,802          | 22,555          |  |
| Benton         102,060         25,657         Morrison         77,178         23,423           Big Stone         16,984         33,860         Mower         98,874         24,967           Blue Earth         167,303         25,226         Murray         18,098         21,666           Brown         69,376         27,518         Nicollet         80,979         23,797           Carlen         100,764         28,352         Nobles         37,978         17,390           Carver         197,910         19,709         Norman         18,017         27,469           Cass         44,024         15,169         Olmsted         354,161         23,318           Chippewa         33,505         27,898         Otter Tail         141,765         24,446           Chiago         124,268         22,707         Pennington         20,114         14,181           Clay         127,939         20,372         Pine         49,591         17,025           Clearwater         13,431         15,242         Pipestone         22,395         24,382           Coto         11,999         21,086         Polk         60,156         19,042           Crow Wing         120,726  | Becker            | 73,378          | 21,727          | Meeker                            | 49,502          | 21,449          |  |
| Big Stone         16,984         33,860         Mower         98,874         24,967           Blue Earth         167,303         25,226         Murray         18,098         21,666           Brown         69,376         27,518         Nicollet         80,979         23,970           Carlton         100,764         28,352         Nobles         37,978         17,390           Carror         197,910         197,090         Norman         18,1017         27,469           Cass         44,024         15,169         Olmsted         354,161         23,338           Chisage         124,268         22,707         Pennington         20,114         14,181           Clay         127,939         20,327         Pine         49,591         17,025           Clarwater         13,431         15,242         Pipestone         22,2955         24,382           Cook         11,199         21,086         Polk         60,156         19,042           Cottonwood         24,893         21,890         Pape         27,016         24,605           Cow Wing         120,256         18,906         Ransey         1,255,104         23,179           Dadge         48,518   | Beltrami          | 85,852          | 18,616          | Mille Lacs                        | 58,094          | 22,580          |  |
| Blue Earth   167,303   25,226   Murray   18,098   21,666   Brown   69,376   27,518   Nicollet   80,979   23,970   Carlton   100,764   28,332   Nobles   37,978   17,390   Carver   197,910   19,709   Norman   18,017   27,469   Cass   44,024   15,169   Olmsted   354,161   23,138   Chippewa   33,505   27,888   Otter fail   141,765   24,446   Chisago   124,268   22,707   Pennington   20,114   14,181   Clay   127,939   20,372   Pine   49,591   17,025   Clearwater   13,431   15,242   Pipestone   22,395   24,382   Cook   11,199   21,066   Polik   60,156   19,042   Cottonwood   24,893   21,890   Pope   27,016   24,605   24,605   Cottonwood   24,893   21,890   Pope   27,016   24,605   24,605   Policy   24,605   Policy | Benton            | 102,060         | 25,657          | Morrison                          | 77,178          | 23,423          |  |
| Brown         69,376         27,518         Nicellet         80,979         23,970           Carlton         100,764         28,352         Nobles         37,978         17,390           Carver         197,910         19,709         Norman         18,077         27,469           Cass         44,024         15,169         Olter full         114,765         24,469           Chipperma         33,505         27,898         Otter full         114,765         24,446           Chipperma         124,268         22,707         Pennington         20,114         14,181           Clay         127,939         20,372         Pine         49,591         17,025           Clearwater         13,431         15,242         Pipestone         22,395         24,382           Cook         11,199         21,066         Polk         60,156         19,042           Cottonwood         24,893         21,890         Pope         27,016         22,605           Corwing         120,726         18,906         Remsey         1,255,104         23,795           Dakota         902,500         21,518         Red Lake         5,409         13,496           Douglas         88,794 <td>Big Stone</td> <td>16,984</td> <td>33,860</td> <td>Mower</td> <td>98,874</td> <td>24,967</td>  | Big Stone         | 16,984          | 33,860          | Mower                             | 98,874          | 24,967          |  |
| Curiton         100,764         28,352         Nobles         37,978         17,390           Carver         197,910         19,709         Norman         18,017         27,469           Cass         44,024         15,169         Olinsted         354,161         23,38           Chippewa         33,505         27,898         Otter Tail         141,765         24,446           Chisago         124,268         22,707         Pennington         20,114         14,181           Clay         127,939         20,372         Pine         49,591         170,252           Clearwater         13,431         15,242         Pipestone         22,395         24,382           Cook         11,199         21,086         Polik         60,156         19,042           Cotk         11,199         21,086         Polik         60,156         19,042           Cotk         11,199         21,086         Rolk         60,156         19,042           Cotk         11,199         21,086         Rolk         60,156         19,042           Cotk         11,199         21,086         Rolk         60,156         19,042           Cotk         12,266         Rolk   | Blue Earth        | 167,303         | 25,226          | Murray                            | 18,098          | 21,666          |  |
| Carver         197,910         19,709         Norman         18,017         27,469           Cass         44,024         15,69         Olmsted         354,161         23,138           Chippewa         33,505         27,898         Otter Tail         141,765         24,446           Chisage         124,268         22,707         Pennington         20,114         14,181           Clay         127,939         20,372         Pine         49,591         17,025           Cook         11,199         21,066         Polk         60,156         19,042           Cottonwood         24,893         21,890         Pope         27,016         24,605           Crow Wing         120,726         18,906         Remsey         1,255,104         23,179           Daketa         902,500         21,581         Red Lake         5,409         13,496           Dodge         48,518         23,573         Redwood         34,781         22,687           Douglas         88,794         23,867         Reviville         38,310         26,045           Filmore         52,672         25,216         Rock         24,516         26,045           Freeborn         82,239         <   | Brown             | 69,376          | 27,518          | Nicollet                          | 80,979          | 23,970          |  |
| Cass         44,024         15,169         Olmsted         354,161         23,138           Chippewa         33,505         27,898         Otter Tail         141,765         24,446           Chisago         124,268         22,707         Pennington         20,114         14,181           Clay         127,939         20,372         Pine         49,591         17,025           Clearwater         13,431         15,242         Pipestone         22,395         24,382           Cook         11,199         21,086         Polk         60,156         19,042           Cottonnood         24,893         21,890         Pope         27,016         24,605           Crow Wing         120,726         18,906         Ransey         1,255,104         23,179           Dakota         902,500         21,581         Red Lake         5,409         13,496           Dodge         48,518         23,573         Redwood         34,781         22,687           Faribault         39,120         28,152         Rice         228,828         34,795           Fillmore         52,672         25,216         Rock         24,516         26,045           Freeborn         82,239   | Carlton           | 100,764         | 28,352          | Nobles                            | 37,978          | 17,390          |  |
| Chippewa         33,505         27,898         Otter Tail         141,765         24,446           Chisago         124,268         22,707         Pennington         20,114         14,181           Clay         127,939         20,372         Pine         49,591         17,025           Clearwater         13,431         15,242         Pipestone         22,395         24,382           Cook         11,199         21,066         Polk         60,156         19,042           Cottonwood         24,893         21,890         Pope         27,016         24,605           Crow Wing         120,726         18,906         Ramsey         1,255,104         23,179           Dodge         48,518         23,573         Red Lake         5,409         13,496           Douglas         88,794         23,867         Rewille         38,310         26,024           Fribault         39,120         28,152         Rice         228,828         34,795           Fillmore         52,672         25,216         Rock         24,516         26,045           Freeborn         82,239         26,941         Roseau         29,956         19,374           Goodhue         109,191  | Carver            | 197,910         | 19,709          | Norman                            | 18,017          | 27,469          |  |
| Chisago         124,268         22,707         Pennington         20,114         14,81           Clay         127,939         20,372         Pine         49,591         17,025           Clearwater         13,431         15,242         Pipestone         22,395         24,382           Cook         11,199         21,086         Polk         60,156         19,042           Cottonwood         24,893         21,890         Pope         27,016         24,605           Crow Wing         120,726         18,906         Ramsey         1,255,104         23,179           Dakota         902,500         21,581         Red Lake         5,409         13,496           Dodge         48,518         23,573         Redwood         34,781         22,687           Douglas         88,794         23,567         Reeville         38,310         26,024           Faribault         39,120         28,152         Rice         228,828         34,795           Fillmore         52,672         25,216         Rock         24,516         26,045           Freeborn         82,239         26,941         Roseau         29,952         24,588           Hennepin         2,945,126   | Cass              | 44,024          | 15,169          | Olmsted                           | 354,161         | 23,138          |  |
| Clay         127,939         20,372         Pine         49,591         17,025           Clearwater         13,431         15,242         Pipestone         22,395         24,382           Cook         11,199         21,086         Polk         60,156         19,042           Cottonwood         24,893         21,890         Pope         27,016         24,605           Crow Wing         120,726         18,906         Ramsey         1,255,104         23,179           Dakota         902,500         21,581         Red Lake         5,409         13,496           Dodge         48,518         23,573         Redwood         34,781         22,687           Douglas         88,794         23,867         Renville         38,310         26,024           Faribault         39,120         28,152         Rice         228,828         34,795           Fillmore         52,672         25,216         Rock         24,516         26,045           Freeborn         82,239         26,941         Roseau         29,956         19,374           Goodhue         109,191         23,626         Scott         292,371         20,392           Grant         12,666  | Chippewa          | 33,505          | 27,898          | Otter Tail                        | 141,765         | 24,446          |  |
| Clearwater         13,431         15,242         Pipestone         22,395         24,382           Cook         11,199         21,086         Polk         60,156         19,042           Cottonwood         24,893         21,890         Pope         27,016         24,605           Crow Wing         120,726         18,906         Ramsey         1,255,104         23,179           Dakota         902,500         21,581         Red Lake         5,409         13,496           Dodge         48,518         23,573         Redwood         34,781         22,687           Douglas         88,794         23,867         Revville         38,310         26,024           Faribault         39,120         28,152         Rice         228,828         34,795           Fillmore         52,672         25,216         Rock         24,516         26,045           Freeborn         82,239         26,941         Roseau         29,956         19,374           Goodhue         109,191         23,626         Scott         292,371         20,392           Grant         12,466         20,949         Sherburne         229,892         24,658           Hennepin         2,945,126  | Chisago           | 124,268         | 22,707          | Pennington                        | 20,114          | 14,181          |  |
| Cook         11,199         21,086         Polk         60,156         19,042           Cottonwood         24,893         21,890         Pope         27,016         24,605           Crow Wing         120,726         18,906         Ramsey         1,255,104         23,179           Dakota         902,500         21,581         Red Lake         5,409         13,496           Dodge         48,518         23,573         Redwood         34,781         22,687           Douglas         88,794         23,867         Renville         38,310         26,024           Faribault         39,120         28,152         Rice         228,828         34,795           Fillmore         52,672         25,216         Rock         24,516         26,045           Freeborn         82,239         26,941         Roseau         29,956         19,374           Goodhue         109,191         23,626         Scott         292,371         20,392           Grant         12,466         20,994         Sherburne         229,892         24,658           Hennepin         2,945,126         23,838         Sibley         30,163         20,227           Houston         26,470  | Clay              | 127,939         | 20,372          | Pine                              | 49,591          | 17,025          |  |
| Cottonwood         24,893         21,890         Pope         27,016         24,605           Crow Wing         120,726         18,906         Ramsey         1,255,104         23,179           Dakota         902,500         21,581         Red Lake         5,409         13,496           Dodge         48,518         23,573         Redwood         34,781         22,687           Douglas         88,794         23,867         Renville         38,310         26,024           Faribault         39,120         28,152         Rice         228,828         34,795           Fillmore         52,672         25,216         Rock         24,516         26,045           Freeborn         82,239         26,941         Roseau         29,956         19,374           Goodhue         109,191         23,626         Scott         292,371         20,392           Grant         12,466         20,994         Sherburne         229,892         24,658           Hennepin         2,945,126         23,838         Sibley         30,163         20,227           Houston         26,470         14,183         St. Louis         482,267         24,104           Hubbard         27,230 <td>Clearwater</td> <td>13,431</td> <td>15,242</td> <td>Pipestone</td> <td>22,395</td> <td>24,382</td>  | Clearwater        | 13,431          | 15,242          | Pipestone                         | 22,395          | 24,382          |  |
| Crow Wing         120,726         18,906         Ramsey         1,255,104         23,179           Dakota         902,500         21,581         Red Lake         5,409         13,496           Dodge         48,518         23,573         Redwood         34,781         22,687           Douglas         88,794         23,867         Renville         38,310         26,024           Faribault         39,120         28,152         Rice         228,828         34,795           Fillmore         52,672         25,216         Rock         24,516         26,045           Freeborn         82,239         26,941         Roseau         29,956         19,374           Goodhue         109,191         23,626         Scott         292,371         20,392           Grant         12,466         20,994         Sherburne         229,892         24,658           Hennepin         2,945,126         23,838         Sibley         30,163         20,227           Houston         26,470         14,183         St. Louis         482,267         24,104           Hubbard         27,230         13,052         Stearns         364,994         23,275           Isanti         72,316 <td>Cook</td> <td>11,199</td> <td>21,086</td> <td>Polk</td> <td>60,156</td> <td>19,042</td>   | Cook              | 11,199          | 21,086          | Polk                              | 60,156          | 19,042          |  |
| Dakota         902,500         21,581         Red Lake         5,409         13,496           Dodge         48,518         23,573         Redwood         34,781         22,687           Douglas         88,794         23,867         Renville         38,310         26,024           Faribault         39,120         28,152         Rice         228,828         34,795           Fillmore         52,672         25,216         Rock         24,516         26,045           Freeborn         82,239         26,941         Roseau         29,956         19,374           Goodhue         109,191         23,626         Scott         292,371         20,392           Grant         12,466         20,994         Sherburne         229,892         24,658           Hennepin         2,945,126         23,838         Sibley         30,163         20,227           Houston         26,470         14,183         St. Louis         482,267         24,104           Hubbard         27,230         13,052         Stearns         364,994         23,275           Isanti         72,316         18,555         Steele         84,488         23,036           Itasca         102,133   | Cottonwood        | 24,893          | 21,890          | Pope                              | 27,016          | 24,605          |  |
| Dodge         48,518         23,573         Redwood         34,781         22,687           Douglas         88,794         23,867         Renville         38,310         26,024           Faribault         39,120         28,152         Rice         228,828         34,795           Fillmore         52,672         25,216         Rock         24,516         26,045           Freeborn         82,239         26,941         Roseau         29,956         19,374           Goodhue         109,191         23,626         Scott         292,371         20,392           Grant         12,466         20,994         Sherburne         229,892         24,658           Hennepin         2,945,126         23,838         Sibley         30,163         20,227           Houston         26,470         14,183         St. Louis         482,267         24,104           Hubbard         27,230         13,052         Stearns         364,994         23,275           Isanti         72,316         18,555         Steele         84,488         23,036           Itasca         102,133         22,594         Stevens         24,591         25,134           Jackson         16,773   | Crow Wing         | 120,726         | 18,906          | Ramsey                            | 1,255,104       | 23,179          |  |
| Douglas         88,794         23,867         Renville         38,310         26,024           Faribault         39,120         28,152         Rice         228,828         34,795           Fillmore         52,672         25,216         Rock         24,516         26,045           Freeborn         82,239         26,941         Roseau         29,956         19,374           Goodhue         109,191         23,626         Scott         292,371         20,392           Grant         12,466         20,994         Sherburne         229,892         24,658           Hennepin         2,945,126         23,838         Sibley         30,163         20,227           Houston         26,470         14,183         St. Louis         482,267         24,104           Hubbard         27,230         13,052         Stearns         364,994         23,275           Isanti         72,316         18,555         Steele         84,488         23,036           Itasca         102,133         22,594         Stevens         24,591         25,134           Jackson         16,773         16,695         Swift         22,836         24,265           Kanabee         24,259   | Dakota            | 902,500         | 21,581          | Red Lake                          | 5,409           | 13,496          |  |
| Faribault         39,120         28,152         Rice         228,828         34,795           Fillmore         52,672         25,216         Rock         24,516         26,045           Freeborn         82,239         26,941         Roseau         29,956         19,374           Goodhue         109,191         23,626         Scott         292,371         20,392           Grant         12,466         20,994         Sherburne         229,892         24,658           Hennepin         2,945,126         23,838         Sibley         30,163         20,227           Houston         26,470         14,183         St. Louis         482,267         24,104           Hubbard         27,230         13,052         Stearns         364,994         23,275           Isanti         72,316         18,555         Steele         84,488         23,036           Itasca         102,133         22,594         Stevens         24,591         25,134           Jackson         16,773         16,695         Swift         22,836         24,265           Kanabec         24,259         15,158         Todd         41,878         17,135           Kandiyohi         108,529  | Dodge             | 48,518          | 23,573          | Redwood                           | 34,781          | 22,687          |  |
| Fillmore         52,672         25,216         Rock         24,516         26,045           Freeborn         82,239         26,941         Roseau         29,956         19,374           Goodhue         109,191         23,626         Scott         292,371         20,392           Grant         12,466         20,994         Sherburne         229,892         24,658           Hennepin         2,945,126         23,838         Sibley         30,163         20,227           Houston         26,470         14,183         St. Louis         482,267         24,104           Hubbard         27,230         13,052         Stearns         364,994         23,275           Isanti         72,316         18,555         Steele         84,488         23,036           Itasca         102,133         22,594         Stevens         24,591         25,134           Jackson         16,773         16,695         Swift         22,836         24,265           Kanabec         24,259         15,158         Todd         41,878         17,135           Kandiyohi         108,529         25,442         Traverse         8,619         25,829           Kittson         11,399  | Douglas           | 88,794          | 23,867          | Renville                          | 38,310          | 26,024          |  |
| Freeborn         82,239         26,941         Roseau         29,956         19,374           Goodhue         109,191         23,626         Scott         292,371         20,392           Grant         12,466         20,994         Sherburne         229,892         24,658           Hennepin         2,945,126         23,838         Sibley         30,163         20,227           Houston         26,470         14,183         St. Louis         482,267         24,104           Hubbard         27,230         13,052         Stearns         364,994         23,275           Isanti         72,316         18,555         Steele         84,488         23,036           Itasca         102,133         22,594         Stevens         24,591         25,134           Jackson         16,773         16,695         Swift         22,836         24,265           Kanabec         24,259         15,158         Todd         41,878         17,135           Kandiyohi         108,529         25,442         Traverse         8,619         25,829           Kittson         11,399         26,283         Wabasha         58,135         27,040           Koochiching         30,225 <td>Faribault</td> <td>39,120</td> <td>28,152</td> <td>Rice</td> <td>228,828</td> <td>34,795</td>  | Faribault         | 39,120          | 28,152          | Rice                              | 228,828         | 34,795          |  |
| Goodhue         109,191         23,626         Scott         292,371         20,392           Grant         12,466         20,994         Sherburne         229,892         24,658           Hennepin         2,945,126         23,838         Sibley         30,163         20,227           Houston         26,470         14,183         St. Louis         482,267         24,104           Hubbard         27,230         13,052         Stearns         364,994         23,275           Isanti         72,316         18,555         Steele         84,488         23,036           Itasca         102,133         22,594         Stevens         24,591         25,134           Jackson         16,773         16,695         Swift         22,836         24,265           Kanabec         24,259         15,158         Todd         41,878         17,135           Kandiyohi         108,529         25,442         Traverse         8,619         25,829           Kittson         11,399         26,283         Wabasha         58,135         27,040           Kocchiching         30,225         23,905         Wadena         41,281         30,251           Lake         24,876  | Fillmore          | 52,672          | 25,216          | Rock                              | 24,516          | 26,045          |  |
| Grant         12,466         20,994         Sherburne         229,892         24,658           Hennepin         2,945,126         23,838         Sibley         30,163         20,227           Houston         26,470         14,183         St. Louis         482,267         24,104           Hubbard         27,230         13,052         Stearns         364,994         23,275           Isanti         72,316         18,555         Steele         84,488         23,036           Itasca         102,133         22,594         Stevens         24,591         25,134           Jackson         16,773         16,695         Swift         22,836         24,265           Kanabec         24,259         15,158         Todd         41,878         17,135           Kandiyohi         108,529         25,442         Traverse         8,619         25,829           Kittson         11,399         26,283         Wabasha         58,135         27,040           Koochiching         30,225         23,905         Wadena         41,281         30,251           Lac qui Parle         18,605         27,469         Waseca         43,313         23,028           Lake         24,876 <td>Freeborn</td> <td>82,239</td> <td>26,941</td> <td>Roseau</td> <td>29,956</td> <td>19,374</td>   | Freeborn          | 82,239          | 26,941          | Roseau                            | 29,956          | 19,374          |  |
| Hennepin         2,945,126         23,838         Sibley         30,163         20,227           Houston         26,470         14,183         St. Louis         482,267         24,104           Hubbard         27,230         13,052         Stearns         364,994         23,275           Isanti         72,316         18,555         Steele         84,488         23,036           Itasca         102,133         22,594         Stevens         24,591         25,134           Jackson         16,773         16,695         Swift         22,836         24,265           Kanabec         24,259         15,158         Todd         41,878         17,135           Kandiyohi         108,529         25,442         Traverse         8,619         25,829           Kittson         11,399         26,283         Wabasha         58,135         27,040           Koochiching         30,225         23,905         Wadena         41,281         30,251           Lac qui Parle         18,605         27,469         Waseca         43,313         23,028           Lake         24,876         23,537         Watonwan         24,758         22,563           Le Sueur         53,198 </td <td>Goodhue</td> <td>109,191</td> <td>23,626</td> <td>Scott</td> <td>292,371</td> <td>20,392</td>   | Goodhue           | 109,191         | 23,626          | Scott                             | 292,371         | 20,392          |  |
| Houston         26,470         14,183         St. Louis         482,267         24,104           Hubbard         27,230         13,052         Stearns         364,994         23,275           Isanti         72,316         18,555         Steele         84,488         23,036           Itasca         102,133         22,594         Stevens         24,591         25,134           Jackson         16,773         16,695         Swift         22,836         24,265           Kanabec         24,259         15,158         Todd         41,878         17,135           Kandiyohi         108,529         25,442         Traverse         8,619         25,829           Kittson         11,399         26,283         Wabasha         58,135         27,040           Koochiching         30,225         23,905         Wadena         41,281         30,251           Lac qui Parle         18,605         27,469         Waseca         43,313         23,028           Lake         24,876         23,537         Washington         581,603         22,959           Lake of the Woods         8,672         22,767         Watonwan         24,758         22,563           Le Sueur <t< td=""><td>Grant</td><td>12,466</td><td>20,994</td><td>Sherburne</td><td>229,892</td><td>24,658</td></t<>  | Grant             | 12,466          | 20,994          | Sherburne                         | 229,892         | 24,658          |  |
| Hubbard         27,230         13,052         Stearns         364,994         23,275           Isanti         72,316         18,555         Steele         84,488         23,036           Itasca         102,133         22,594         Stevens         24,591         25,134           Jackson         16,773         16,695         Swift         22,836         24,265           Kanabec         24,259         15,158         Todd         41,878         17,135           Kandiyohi         108,529         25,442         Traverse         8,619         25,829           Kittson         11,399         26,283         Wabasha         58,135         27,040           Koochiching         30,225         23,905         Wadena         41,281         30,251           Lac qui Parle         18,605         27,469         Waseca         43,313         23,028           Lake         24,876         23,537         Washington         581,603         22,959           Lake of the Woods         8,672         22,767         Watonwan         24,758         22,563           Le Sueur         53,198         19,011         Wilkin         10,229         16,126           Lincoln         13  | Hennepin          | 2,945,126       | 23,838          | Sibley                            | 30,163          | 20,227          |  |
| Isanti         72,316         18,555         Steele         84,488         23,036           Itasca         102,133         22,594         Stevens         24,591         25,134           Jackson         16,773         16,695         Swift         22,836         24,265           Kanabec         24,259         15,158         Todd         41,878         17,135           Kandiyohi         108,529         25,442         Traverse         8,619         25,829           Kittson         11,399         26,283         Wabasha         58,135         27,040           Koochiching         30,225         23,905         Wadena         41,281         30,251           Lac qui Parle         18,605         27,469         Waseca         43,313         23,028           Lake         24,876         23,537         Washington         581,603         22,959           Lake of the Woods         8,672         22,767         Watonwan         24,758         22,563           Le Sueur         53,198         19,011         Wilkin         10,229         16,126           Lincoln         13,233         23,187         Winona         131,213         25,805           Lyon         55,719  | Houston           | 26,470          | 14,183          | St. Louis                         | 482,267         | 24,104          |  |
| Itasca         102,133         22,594         Stevens         24,591         25,134           Jackson         16,773         16,695         Swift         22,836         24,265           Kanabec         24,259         15,158         Todd         41,878         17,135           Kandiyohi         108,529         25,442         Traverse         8,619         25,829           Kittson         11,399         26,283         Wabasha         58,135         27,040           Koochiching         30,225         23,905         Wadena         41,281         30,251           Lac qui Parle         18,605         27,469         Waseca         43,313         23,028           Lake         24,876         23,537         Washington         581,603         22,959           Lake of the Woods         8,672         22,767         Watonwan         24,758         22,563           Le Sueur         53,198         19,011         Wilkin         10,229         16,126           Lincoln         13,233         23,187         Winona         131,213         25,805           Lyon         55,719         21,564         Wright         253,437         19,092           Mahnomen         9,1  | Hubbard           | 27,230          | 13,052          | Stearns                           | 364,994         | 23,275          |  |
| Jackson         16,773         16,695         Swift         22,836         24,265           Kanabec         24,259         15,158         Todd         41,878         17,135           Kandiyohi         108,529         25,442         Traverse         8,619         25,829           Kittson         11,399         26,283         Wabasha         58,135         27,040           Koochiching         30,225         23,905         Wadena         41,281         30,251           Lac qui Parle         18,605         27,469         Waseca         43,313         23,028           Lake         24,876         23,537         Washington         581,603         22,959           Lake of the Woods         8,672         22,767         Watonwan         24,758         22,563           Le Sueur         53,198         19,011         Wilkin         10,229         16,126           Lincoln         13,233         23,187         Winona         131,213         25,805           Lyon         55,719         21,564         Wright         253,437         19,092           Mahnomen         9,115         16,555         Yellow Medicine         23,994         24,315           Marshall  | Isanti            | 72,316          | 18,555          | Steele                            | 84,488          | 23,036          |  |
| Kanabec         24,259         15,158         Todd         41,878         17,135           Kandiyohi         108,529         25,442         Traverse         8,619         25,829           Kittson         11,399         26,283         Wabasha         58,135         27,040           Koochiching         30,225         23,905         Wadena         41,281         30,251           Lac qui Parle         18,605         27,469         Waseca         43,313         23,028           Lake         24,876         23,537         Washington         581,603         22,959           Lake of the Woods         8,672         22,767         Watonwan         24,758         22,563           Le Sueur         53,198         19,011         Wilkin         10,229         16,126           Lincoln         13,233         23,187         Winona         131,213         25,805           Lyon         55,719         21,564         Wright         253,437         19,092           Mahnomen         9,115         16,555         Yellow Medicine         23,994         24,315           Marshall         13,114         13,963         Unknown/missing         490,876  | Itasca            | 102,133         | 22,594          | Stevens                           | 24,591          | 25,134          |  |
| Kandiyohi         108,529         25,442         Traverse         8,619         25,829           Kittson         11,399         26,283         Wabasha         58,135         27,040           Koochiching         30,225         23,905         Wadena         41,281         30,251           Lac qui Parle         18,605         27,469         Waseca         43,313         23,028           Lake         24,876         23,537         Washington         581,603         22,959           Lake of the Woods         8,672         22,767         Watonwan         24,758         22,563           Le Sueur         53,198         19,011         Wilkin         10,229         16,126           Lincoln         13,233         23,187         Winona         131,213         25,805           Lyon         55,719         21,564         Wright         253,437         19,092           Mahnomen         9,115         16,555         Yellow Medicine         23,994         24,315           Marshall         13,114         13,963         Unknown/missing         490,876   | Jackson           | 16,773          | 16,695          | Swift                             | 22,836          | 24,265          |  |
| Kittson         11,399         26,283         Wabasha         58,135         27,040           Koochiching         30,225         23,905         Wadena         41,281         30,251           Lac qui Parle         18,605         27,469         Waseca         43,313         23,028           Lake         24,876         23,537         Washington         581,603         22,959           Lake of the Woods         8,672         22,767         Watonwan         24,758         22,563           Le Sueur         53,198         19,011         Wilkin         10,229         16,126           Lincoln         13,233         23,187         Winona         131,213         25,805           Lyon         55,719         21,564         Wright         253,437         19,092           Mahnomen         9,115         16,555         Yellow Medicine         23,994         24,315           Marshall         13,114         13,963         Unknown/missing         490,876  | Kanabec           | 24,259          | 15,158          | Todd                              | 41,878          | 17,135          |  |
| Koochiching         30,225         23,905         Wadena         41,281         30,251           Lac qui Parle         18,605         27,469         Waseca         43,313         23,028           Lake         24,876         23,537         Washington         581,603         22,959           Lake of the Woods         8,672         22,767         Watonwan         24,758         22,563           Le Sueur         53,198         19,011         Wilkin         10,229         16,126           Lincoln         13,233         23,187         Winona         131,213         25,805           Lyon         55,719         21,564         Wright         253,437         19,092           Mahnomen         9,115         16,555         Yellow Medicine         23,994         24,315           Marshall         13,114         13,963         Unknown/missing         490,876  | Kandiyohi         | 108,529         | 25,442          | Traverse                          | 8,619           | 25,829          |  |
| Lac qui Parle         18,605         27,469         Waseca         43,313         23,028           Lake         24,876         23,537         Washington         581,603         22,959           Lake of the Woods         8,672         22,767         Watonwan         24,758         22,563           Le Sueur         53,198         19,011         Wilkin         10,229         16,126           Lincoln         13,233         23,187         Winona         131,213         25,805           Lyon         55,719         21,564         Wright         253,437         19,092           Mahnomen         9,115         16,555         Yellow Medicine         23,994         24,315           Marshall         13,114         13,963         Unknown/missing         490,876   | Kittson           | 11,399          | 26,283          | Wabasha                           | 58,135          | 27,040          |  |
| Lake         24,876         23,537         Washington         581,603         22,959           Lake of the Woods         8,672         22,767         Watonwan         24,758         22,563           Le Sueur         53,198         19,011         Wilkin         10,229         16,126           Lincoln         13,233         23,187         Winona         131,213         25,805           Lyon         55,719         21,564         Wright         253,437         19,092           Mahnomen         9,115         16,555         Yellow Medicine         23,994         24,315           Marshall         13,114         13,963         Unknown/missing         490,876  | Koochiching       | 30,225          | 23,905          | Wadena                            | 41,281          | 30,251          |  |
| Lake of the Woods         8,672         22,767         Watonwan         24,758         22,563           Le Sueur         53,198         19,011         Wilkin         10,229         16,126           Lincoln         13,233         23,187         Winona         131,213         25,805           Lyon         55,719         21,564         Wright         253,437         19,092           Mahnomen         9,115         16,555         Yellow Medicine         23,994         24,315           Marshall         13,114         13,963         Unknown/missing         490,876   | Lac qui Parle     | 18,605          | 27,469          | Waseca                            | 43,313          | 23,028          |  |
| Le Sueur         53,198         19,011         Wilkin         10,229         16,126           Lincoln         13,233         23,187         Winona         131,213         25,805           Lyon         55,719         21,564         Wright         253,437         19,092           Mahnomen         9,115         16,555         Yellow Medicine         23,994         24,315           Marshall         13,114         13,963         Unknown/missing         490,876   | Lake              | 24,876          | 23,537          | Washington                        | 581,603         | 22,959          |  |
| Lincoln         13,233         23,187         Winona         131,213         25,805           Lyon         55,719         21,564         Wright         253,437         19,092           Mahnomen         9,115         16,555         Yellow Medicine         23,994         24,315           Marshall         13,114         13,963         Unknown/missing         490,876   | Lake of the Woods | 8,672           | 22,767          | Watonwan                          | 24,758          | 22,563          |  |
| Lyon         55,719         21,564         Wright         253,437         19,092           Mahnomen         9,115         16,555         Yellow Medicine         23,994         24,315           Marshall         13,114         13,963         Unknown/missing         490,876   | Le Sueur          | 53,198          | 19,011          | Wilkin                            | 10,229          | 16,126          |  |
| Mahnomen         9,115         16,555         Yellow Medicine         23,994         24,315           Marshall         13,114         13,963         Unknown/missing         490,876  | Lincoln           | 13,233          | 23,187          | Winona                            | 131,213         | 25,805          |  |
| Marshall 13,114 13,963 Unknown/missing 490,876  | Lyon              | 55,719          | 21,564          | Wright                            | 253,437         | 19,092          |  |
| ° I · · · I   | Mahnomen          | 9,115           | 16,555          | Yellow Medicine                   | 23,994          | 24,315          |  |
| . (4 .1 . 1   |                   | 13,114          | 13,963          | Unknown/missing                   | 490,876         |                 |  |

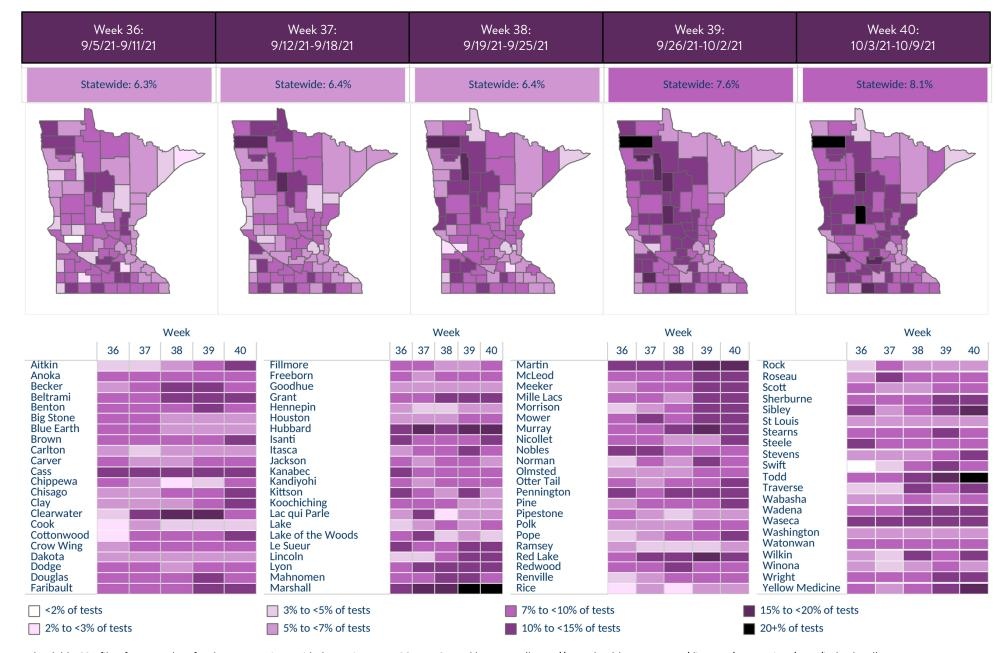
Positive number of tests and positivity calculations include only tests reported by labs that report both positive and negative results. Percent positive is the percent of positive tests from the total number of tests by county of residence. Numbers include both PCR and antigen tests.



|                   |            | % positive statewide (cumulative) |            |  |  |
|-------------------|------------|-----------------------------------|------------|--|--|
| County            | % Positive | County                            | % Positive |  |  |
| Aitkin            | 6.3%       | Martin                            | 6.5%       |  |  |
| Anoka             | 7.9%       | McLeod                            | 7.5%       |  |  |
| Becker            | 5.3%       | Meeker                            | 7.2%       |  |  |
| Beltrami          | 7.3%       | Mille Lacs                        | 7.5%       |  |  |
| Benton            | 7.2%       | Morrison                          | 7.0%       |  |  |
| Big Stone         | 4.3%       | Mower                             | 6.5%       |  |  |
| Blue Earth        | 5.7%       | Murray                            | 7.4%       |  |  |
| Brown             | 6.1%       | Nicollet                          | 5.6%       |  |  |
| Carlton           | 4.2%       | Nobles                            | 12.4%      |  |  |
| Carver            | 6.9%       | Norman                            | 3.9%       |  |  |
| Cass              | 7.7%       | Olmsted                           | 5.1%       |  |  |
| Chippewa          | 5.7%       | Otter Tail                        | 5.3%       |  |  |
| Chisago           | 6.7%       | Pennington                        | 8.6%       |  |  |
| Clay              | 6.3%       | Pine                              | 7.6%       |  |  |
| Clearwater        | 9.1%       | Pipestone                         | 5.8%       |  |  |
| Cook              | 2.4%       | Polk                              | 5.5%       |  |  |
| Cottonwood        | 7.7%       | Pope                              | 5.7%       |  |  |
| Crow Wing         | 5.3%       | Ramsey                            | 5.6%       |  |  |
| Dakota            | 6.7%       | Red Lake                          | 8.7%       |  |  |
| Dodge             | 5.5%       | Redwood                           | 6.8%       |  |  |
| Douglas           | 7.1%       | Renville                          | 6.0%       |  |  |
| Faribault         | 5.7%       | Rice                              | 4.4%       |  |  |
| Fillmore          | 4.6%       | Rock                              | 5.7%       |  |  |
| Freeborn          | 6.1%       | Roseau                            | 8.9%       |  |  |
| Goodhue           | 5.7%       | Scott                             | 7.3%       |  |  |
| Grant             | 6.1%       | Sherburne                         | 7.4%       |  |  |
| Hennepin          | 5.6%       | Sibley                            | 6.9%       |  |  |
| Houston           | 6.0%       | St. Louis                         | 4.6%       |  |  |
| Hubbard           | 7.6%       | Stearns                           | 7.7%       |  |  |
| Isanti            | 7.8%       | Steele                            | 7.0%       |  |  |
| Itasca            | 5.6%       | Stevens                           | 4.8%       |  |  |
| Jackson           | 8.5%       | Swift                             | 6.1%       |  |  |
| Kanabec           | 8.1%       | Todd                              | 8.8%       |  |  |
| Kandiyohi         | 7.7%       | Traverse                          | 5.3%       |  |  |
| Kittson           | 5.3%       | Wabasha                           | 5.1%       |  |  |
| Koochiching       | 4.5%       | Wadena                            | 6.2%       |  |  |
| Lac qui Parle     | 5.0%       | Waseca                            | 7.7%       |  |  |
| Lake              | 4.5%       | Washington                        | 6.3%       |  |  |
| Lake of the Woods | 5.5%       | Watonwan                          | 6.5%       |  |  |
| Le Sueur          | 7.0%       | Wilkin                            | 7.9%       |  |  |
| Lincoln           | 5.5%       | Winona                            | 4.6%       |  |  |
| Lyon              | 8.3%       | Wright                            | 8.0%       |  |  |
| Mahnomen          | 6.3%       | Yellow Medicine                   | 6.1%       |  |  |
| Marshall          | 9.9%       | Unknown/missing                   | 3.2%       |  |  |
| · I.              |            |                                   | D 7        |  |  |

#### Weekly Percent of Tests Positive by County of Residence

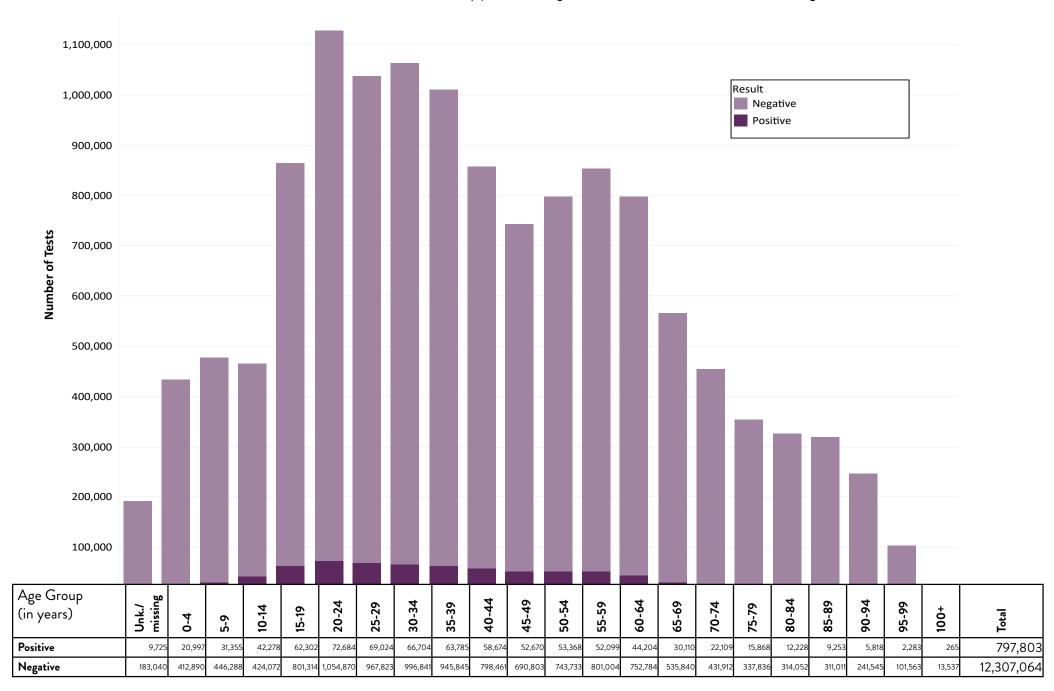
Percent of positive tests by county of residence in Minnesota by week of specimen collection. Only tests reported by laboratories reporting both positive and negative results are included in positivity calculations. Percent positive is the percent of positive tests from the total number of tests by county of residence. Numbers include both PCR and antigen tests.



Downloadable CSV file of current data for these maps is provided at: Minnesota COVID-19 Weekly Report (https://www.health.state.mn.us/diseases/coronavirus/stats/index.html)

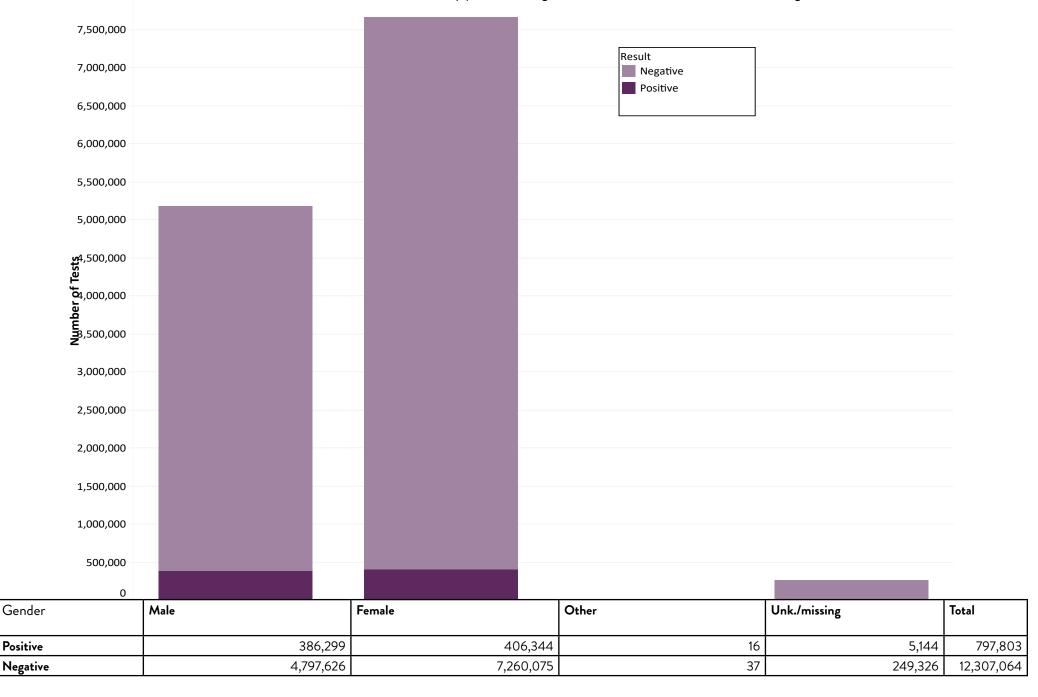
#### Testing Demographics: Age

Number of positive and negative tests by age group. Only tests reported by laboratories reporting both positive and negative results are included in positivity calculations, inconclusive test results are not included (inconclusive test results are those that are not clearly positive or negative). Numbers include both PCR and antigen tests.



#### Testing Demographics: Gender

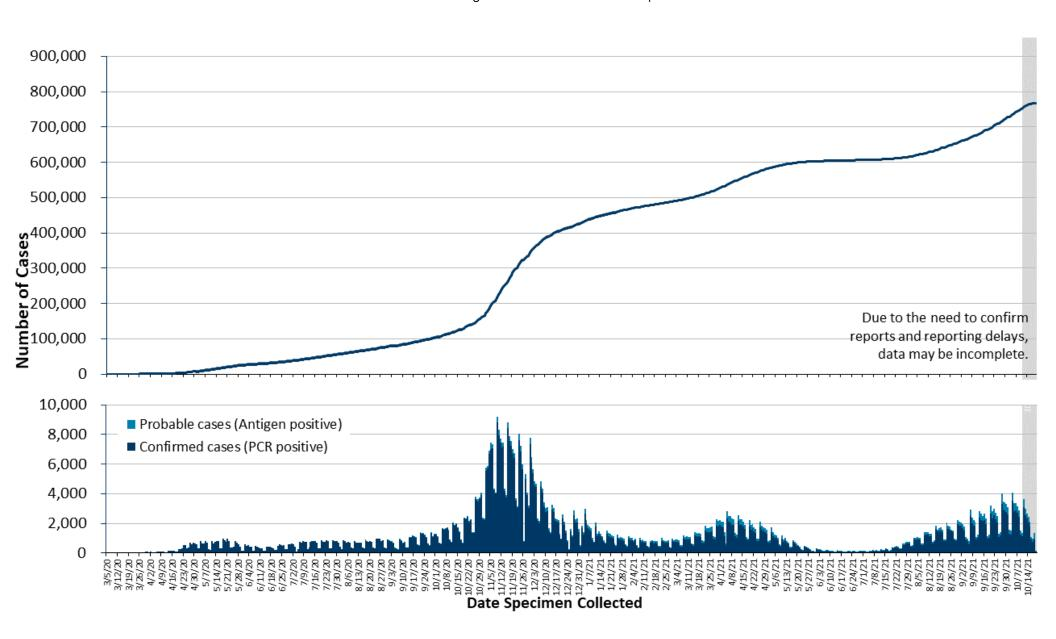
Number of positive and negative tests by gender. Only tests reported by laboratories reporting both positive and negative results are included in positivity calculations, inconclusive test results are not included (inconclusive test results are those that are not clearly positive or negative). Numbers include both PCR and antigen tests.



#### Positive COVID-19 Cases

768,112
Total Positive Cases
(cumulative)

Cases are individual people who live in Minnesota that tested positive for COVID-19. Cases are represented by the initial date of positive specimen collection. Positive PCR test results are considered confirmed cases. Positive antigen test results are considered probable cases.



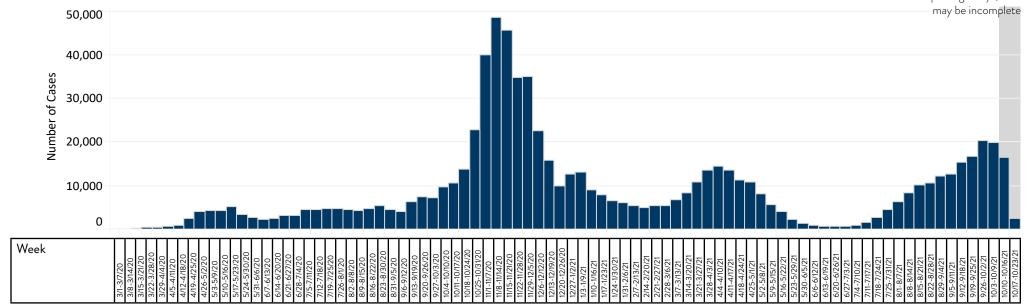
■ Tables of current data: Minnesota Situation Update for Coronavirus Disease 2019 (COVID-19) (https://www.health.state.mn.us/diseases/coronavirus/situation.html)

#### New Cases by Week, 7-Day Average

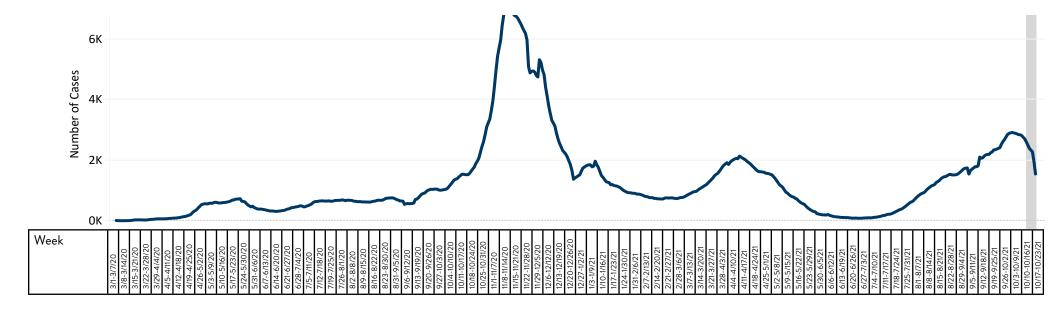
Cases by week of specimen collection date, and 7-day moving average of new cases. Numbers include confirmed and probable cases.



Due to the need to confirm reports and reporting delays, data

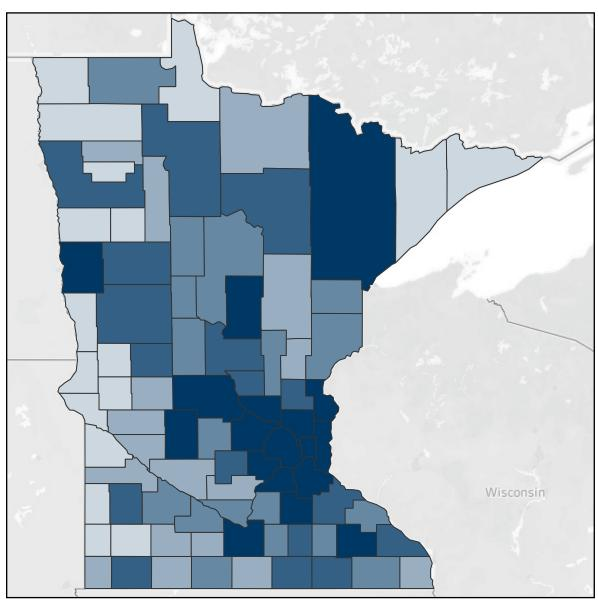


#### Seven Day Moving Average of New Cases



# Cases by County of Residence Cumulative number of positive cases by county of residence, patients no longer needing isolation.

Cumulative number of positive cases by county of residence, patients no longer needing isolation. Patients no longer needing isolation represents individuals with COVID-19 who no longer need to self-isolate. MDH does not track cases over time to determine whether they have fully recovered. Numbers include confirmed and probable cases.



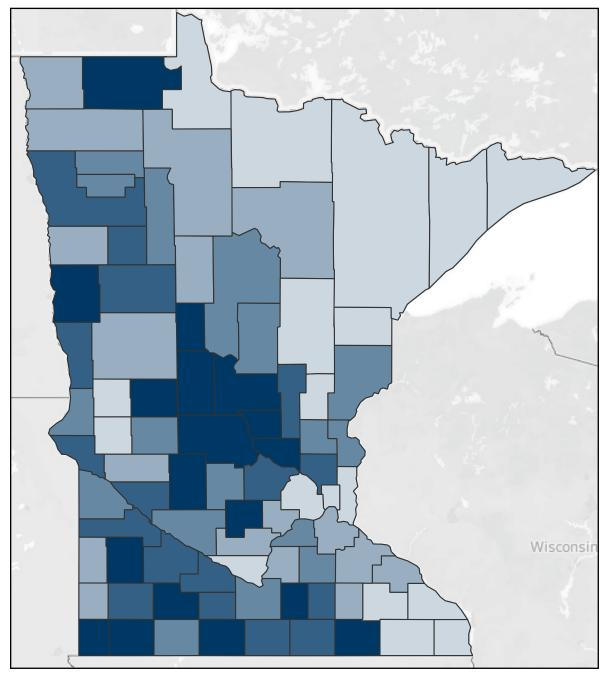
- Up to date data for this chart is provided in the Minnesota Situation Update for Coronavirus Disease 2019 (COVID-19) (https://www.health.state.mn.us/diseases/coronavirus/situation.html)
- Confirmed cases by USPS zip code of residence is available as a downloadable CSV file at: Minnesota COVID-19
  Weekly Report (https://www.health.state.mn.us/diseases/coronavirus/stats/index.html)

#### 768,112 Total Positive Cases (cumulative)

740,705
No Longer Needing Isolation (cumulative)

| County            | Cases   | Cases no longer needing isolation | County          | Cases  | Cases no longer needing isolation |
|-------------------|---------|-----------------------------------|-----------------|--------|-----------------------------------|
| Aitkin            | 1,825   | 1,713                             | Martin          | 3,262  | 3,080                             |
| Anoka             | 53,854  | 52,109                            | McLeod          | 5,937  | 5,660                             |
| Becker            | 5,327   | 5,060                             | Meeker          | 3,562  | 3,416                             |
| Beltrami          | 6,528   | 6,129                             | Mille Lacs      | 4,153  | 3,925                             |
| Benton            | 7,472   | 7,172                             | Morrison        | 5,560  | 5,292                             |
| Big Stone         | 797     | 770                               | Mower           | 6,454  | 6,219                             |
| Blue Earth        | 9,645   | 9,371                             | Murray          | 1,343  | 1,278                             |
| Brown             | 4,099   | 3,890                             | Nicollet        | 4,333  | 4,148                             |
| Carlton           | 4,455   | 4,275                             | Nobles          | 4,808  | 4,682                             |
| Carver            | 13,612  | 13,203                            | Norman          | 872    | 821                               |
| Cass              | 4,231   | 4,012                             | Olmsted         | 18,125 | 17,500                            |
| Chippewa          | 1,902   | 1,797                             | Otter Tail      | 8,020  | 7,605                             |
| Chisago           | 8,335   | 8,015                             | Pennington      | 2,165  | 2,084                             |
| Clay              | 10,235  | 9,865                             | Pine            | 4,270  | 4,123                             |
| Clearwater        | 1,360   | 1,299                             | Pipestone       | 1,333  | 1,286                             |
| Cook              | 246     | 237                               | Polk            | 5,107  | 4,897                             |
| Cottonwood        | 1,966   | 1,883                             | Pope            | 1,612  | 1,509                             |
| Crow Wing         | 9,467   | 9,030                             | Ramsey          | 63,323 | 61,327                            |
| Dakota            | 56,954  | 55,265                            | Red Lake        | 589    | 562                               |
| Dodge             | 2,733   | 2,640                             | Redwood         | 2,396  | 2,265                             |
| Douglas           | 6,275   | 5,981                             | Renville        | 2,273  | 2,170                             |
| Faribault         | 2,202   | 2,091                             | Rice            | 9,966  | 9,679                             |
| Fillmore          | 2,432   | 2,273                             | Rock            | 1,550  | 1,508                             |
| Freeborn          | 4,876   | 4,726                             | Roseau          | 2,638  | 2,544                             |
| Goodhue           | 6,194   | 5,870                             | Scott           | 21,603 | 21,040                            |
| Grant             | 781     | 748                               | Sherburne       | 15,480 | 14,974                            |
| Hennepin          | 153,348 | 148,576                           | Sibley          | 2,106  | 2,008                             |
| Houston           | 2,310   | 2,259                             | St. Louis       | 23,627 | 22,606                            |
| Hubbard           | 2,899   | 2,755                             | Stearns         | 28,397 | 27,430                            |
| Isanti            | 5,692   | 5,440                             | Steele          | 5,852  | 5,639                             |
| Itasca            | 6,153   | 5,832                             | Stevens         | 1,245  | 1,185                             |
| Jackson           | 1,465   | 1,414                             | Swift           | 1,345  | 1,298                             |
| Kanabec           | 1,913   | 1,812                             | Todd            | 3,988  | 3,765                             |
| Kandiyohi         | 8,343   | 8,033                             | Traverse        | 512    | 489                               |
| Kittson           | 608     | 565                               | Wabasha         | 2,951  | 2,792                             |
| Koochiching       | 1,383   | 1,348                             | Wadena          | 2,366  | 2,232                             |
| Lac qui Parle     | 983     | 919                               | Waseca          | 3,272  | 3,173                             |
| Lake              | 1,091   | 1,037                             | Washington      | 33,598 | 32,635                            |
| Lake of the Woods | 471     | 442                               | Watonwan        | 1,708  | 1,666                             |
| Le Sueur          | 3,853   | 3,729                             | Wilkin          | 1,022  | 974                               |
| Lincoln           | 782     | 740                               | Winona          | 6,112  | 5,942                             |
| Lyon              | 4,548   | 4,340                             | Wright          | 21,301 | 20,536                            |
| Mahnomen          | 893     | 823                               | Yellow Medicine | 1,566  | 1,472                             |
| Marshall          | 1,343   | 1,264                             | Unknown/missing | 529    | 517                               |
|                   | ,       | , , , ,                           | ъ 6             |        |                                   |

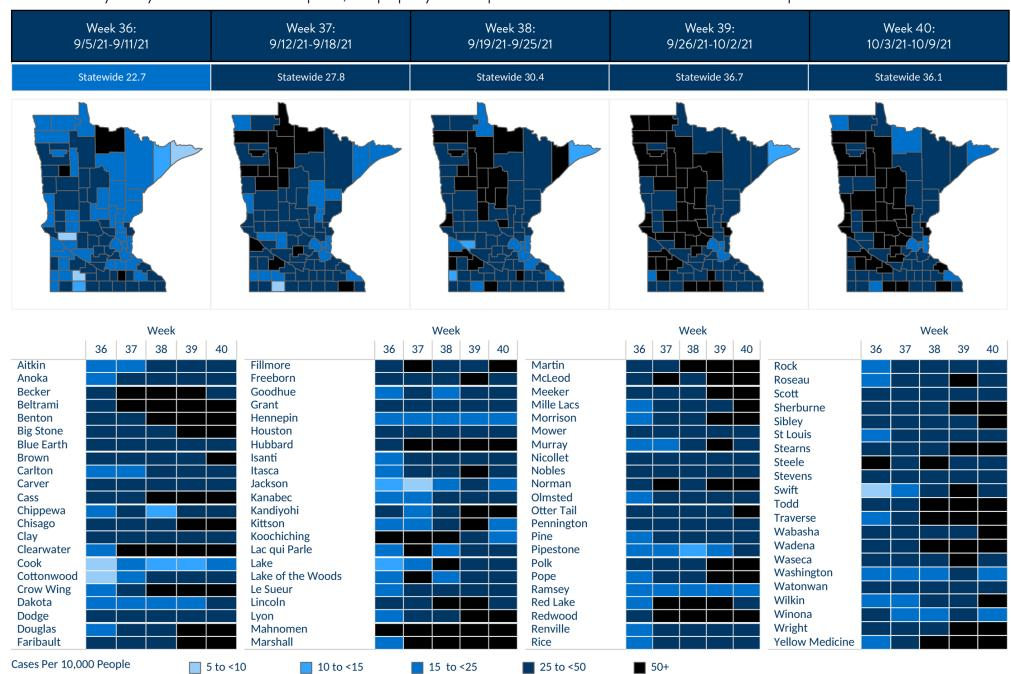
Cumulative number of cases by county of residence per 10,000 people. Numbers include confirmed and probable cases.



|                   |                 | cases per 10,000 people |                 |  |
|-------------------|-----------------|-------------------------|-----------------|--|
| County            | Cumulative Rate | County                  | Cumulative Rate |  |
| Aitkin            | 1,153           | Martin                  | 1,634           |  |
| Anoka             | 1,550           | McLeod                  | 1,657           |  |
| Becker            | 1,577           | Meeker                  | 1,543           |  |
| Beltrami          | 1,416           | Mille Lacs              | 1,614           |  |
| Benton            | 1,878           | Morrison                | 1,687           |  |
| Big Stone         | 1,589           | Mower                   | 1,630           |  |
| Blue Earth        | 1,454           | Murray                  | 1,608           |  |
| Brown             | 1,626           | Nicollet                | 1,283           |  |
| Carlton           | 1,254           | Nobles                  | 2,202           |  |
| Carver            | 1,356           | Norman                  | 1,329           |  |
| Cass              | 1,458           | Olmsted                 | 1,184           |  |
| Chippewa          | 1,584           | Otter Tail              | 1,383           |  |
| Chisago           | 1,523           | Pennington              | 1,526           |  |
| Clay              | 1,630           | Pine                    | 1,466           |  |
| Clearwater        | 1,543           | Pipestone               | 1,451           |  |
| Cook              | 463             | Polk                    | 1,617           |  |
| Cottonwood        | 1,729           | Pope                    | 1,468           |  |
| Crow Wing         | 1,483           | Ramsey                  | 1,169           |  |
| Dakota            | 1,362           | Red Lake                | 1,470           |  |
| Dodge             | 1,328           | Redwood                 | 1,563           |  |
| Douglas           | 1,687           | Renville                | 1,544           |  |
| Faribault         | 1,585           | Rice                    | 1,515           |  |
| Fillmore          | 1,164           | Rock                    | 1,647           |  |
| Freeborn          | 1,597           | Roseau                  | 1,706           |  |
| Goodhue           | 1,340           | Scott                   | 1,507           |  |
| Grant             | 1,315           | Sherburne               | 1,660           |  |
| Hennepin          | 1,241           | Sibley                  | 1,412           |  |
| Houston           | 1,238           | St. Louis               | 1,181           |  |
| Hubbard           | 1,390           | Stearns                 | 1,811           |  |
| Isanti            | 1,460           | Steele                  | 1,596           |  |
| Itasca            | 1,361           | Stevens                 | 1,272           |  |
| Jackson           | 1,458           | Swift                   | 1,429           |  |
| Kanabec           | 1,195           | Todd                    | 1,632           |  |
| Kandiyohi         | 1,956           | Traverse                | 1,534           |  |
| Kittson           | 1,402           | Wabasha                 | 1,373           |  |
| Koochiching       | 1,094           | Wadena                  | 1,734           |  |
| Lac qui Parle     | 1,451           | Waseca                  | 1,740           |  |
| Lake              | 1,032           | Washington              | 1,326           |  |
| Lake of the Woods | 1,237           | Watonwan                | 1,557           |  |
| Le Sueur          | 1,377           | Wilkin                  | 1,611           |  |
| Lincoln           | 1,370           | Winona                  | 1,202           |  |
| Lyon              | 1,760           | Wright                  | 1,605           |  |
| Mahnomen          | 1,622           | Yellow Medicine         | 1,587           |  |
| Marshall          | 1,430           |                         |                 |  |
| <u> </u>          |                 |                         | D 1/            |  |

#### Weekly Case Rate by County of Residence

Number of cases by county of residence in Minnesota per 10,000 people by week of specimen collection. Numbers include confirmed and probable cases.



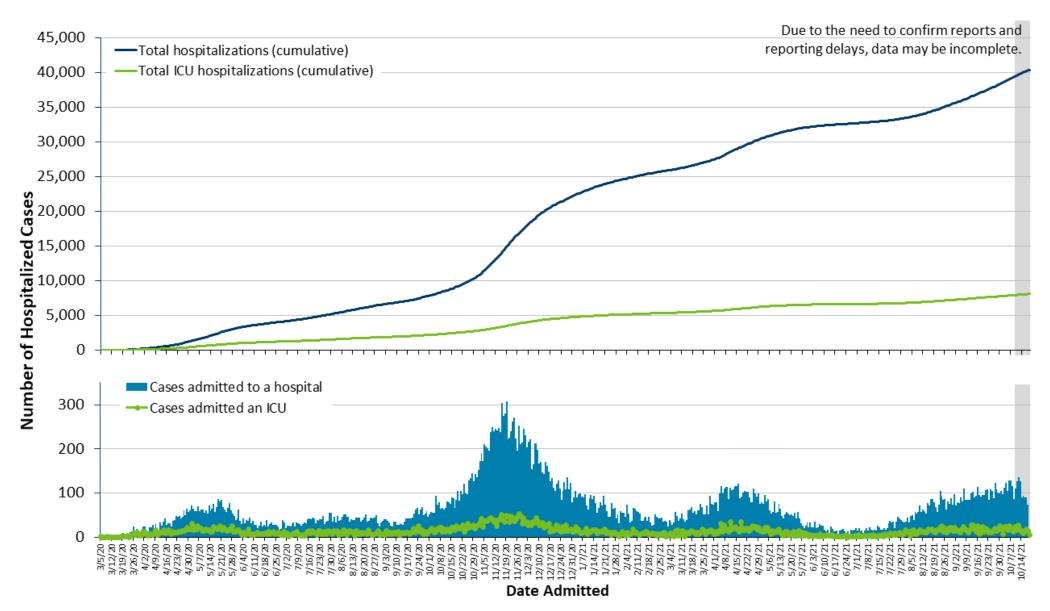
Downloadable CSV file of current data for these maps is provided at: Minnesota COVID-19 Weekly Report (https://www.health.state.mn.us/diseases/coronavirus/stats/index.html)

## Hospitalizations, ICU Hospitalizations

40,362
Total Hospitalizations
(cumulative)

8,187
Total ICU Hospitalizations
(cumulative)

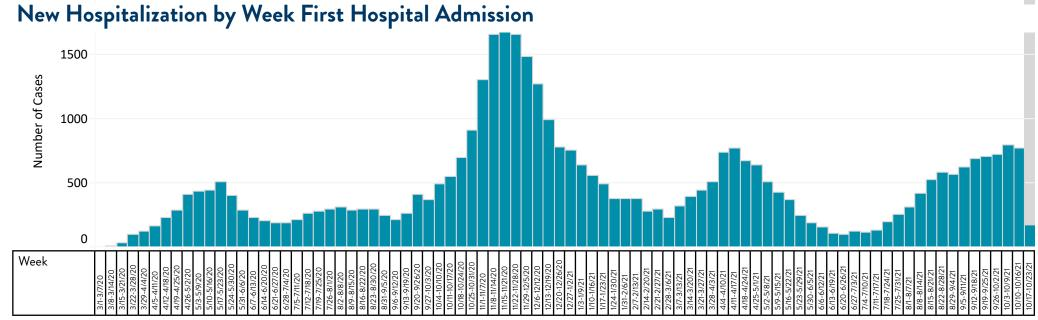
Hospitalization data show how many people required admission to a hospital and ICU. Admissions include all Minnesota cases regardless of location of hospitalization. Cases in residents of other states hospitalized in Minnesota are not included. Numbers include confirmed and probable cases.



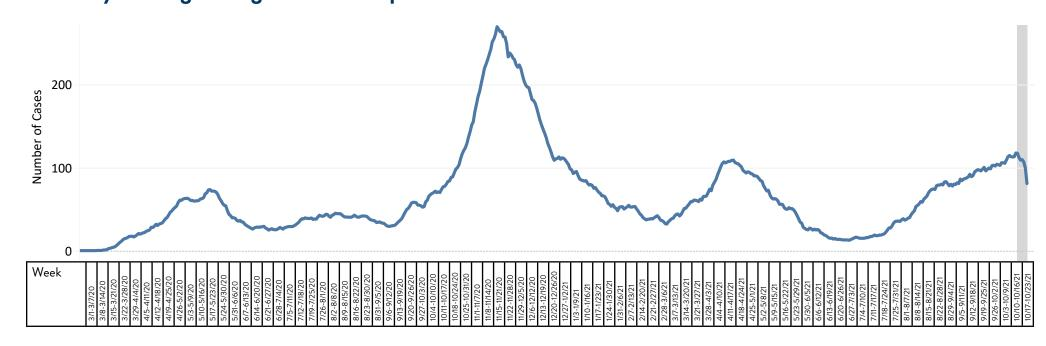
<sup>■</sup> Tables of current data: Minnesota Situation Update for Coronavirus Disease 2019 (COVID-19) (https://www.health.state.mn.us/diseases/coronavirus/situation.html)

#### Hospitalizations by Week, 7-Day Average

Cases by week of initial hospitalization, and 7-day moving average of new hospitalizations. Numbers include confirmed and probable cases.



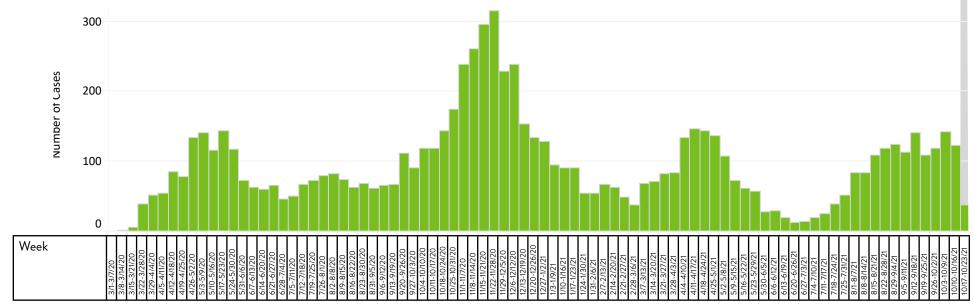
#### Seven Day Moving Average of New Hospitalizations



#### ICU Hospitalizations by Week, 7-Day Average

Cases by week of ICU hospital admission, and 7-day moving average of new ICU hospitalizations. Numbers include confirmed and probable cases.

#### New ICU Hospitalizations by Week of First ICU Hospital Admission

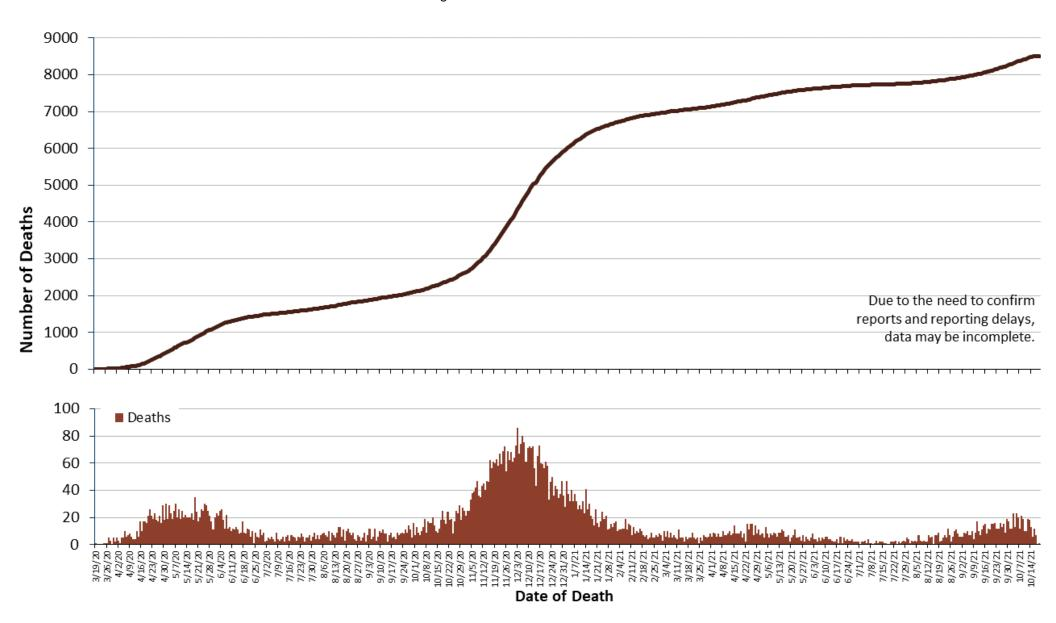




#### **COVID-19 Deaths**

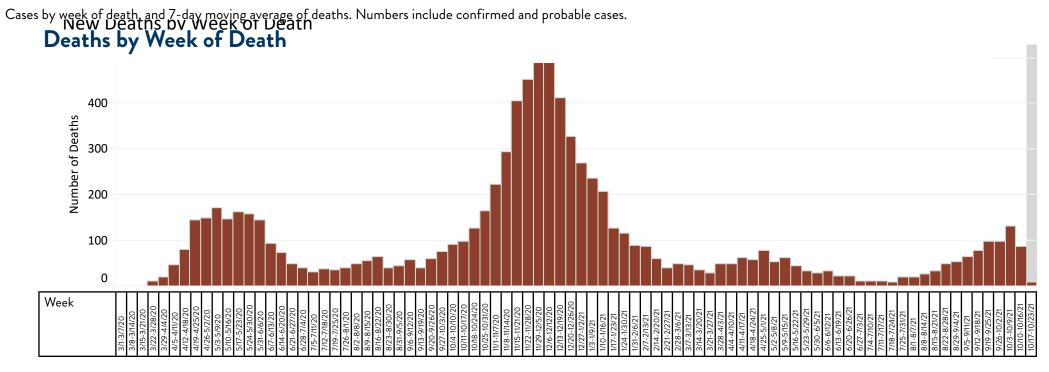
8,515
Total Deaths
(cumulative)

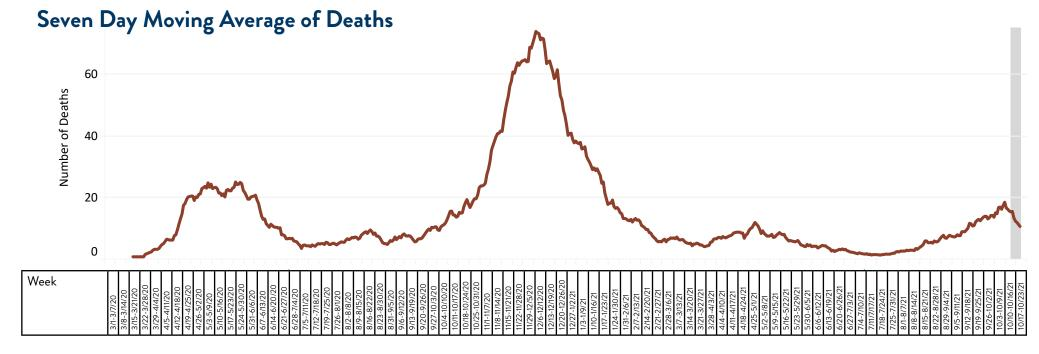
Total deaths (also known as total deaths with laboratory testing) are deaths due to COVID-19 with a positive PCR test (confirmed case) or antigen test (probable case) for SARS-CoV-2, and either COVID-19 is listed on the death certificate or clinical history/autopsy findings that provide evidence that the death is related to COVID-19 without an alternative cause (i.e. drowning, homicide, trauma, etc.).



<sup>■</sup> Tables of current data and more information about total deaths (also known as total deaths with laboratory testing) and non-laboratory-confirmed deaths: Minnesota Situation Update for Coronavirus Disease 2019 (COVID-19) (https://www.health.state.mn.us/diseases/coronavirus/situation.html)

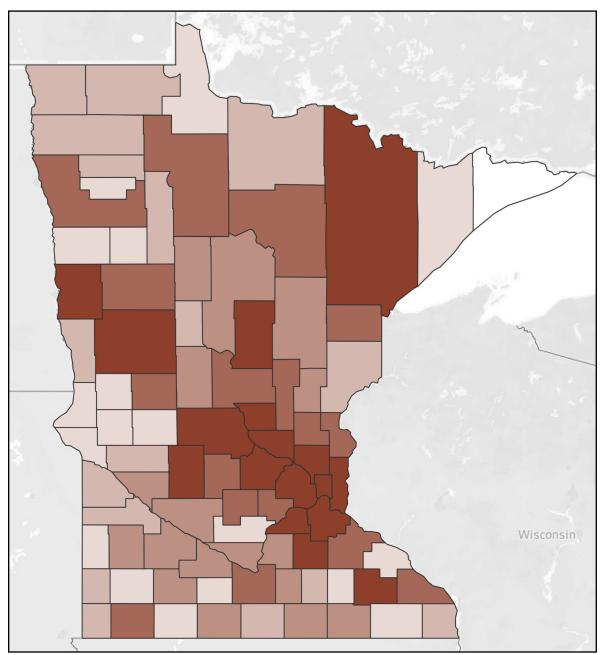
#### Deaths by Week, 7-Day Average





#### Deaths by County of Residence

Cumulative number of deaths by county of residence. Numbers include confirmed and probable cases.

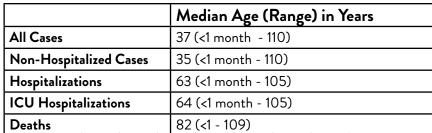


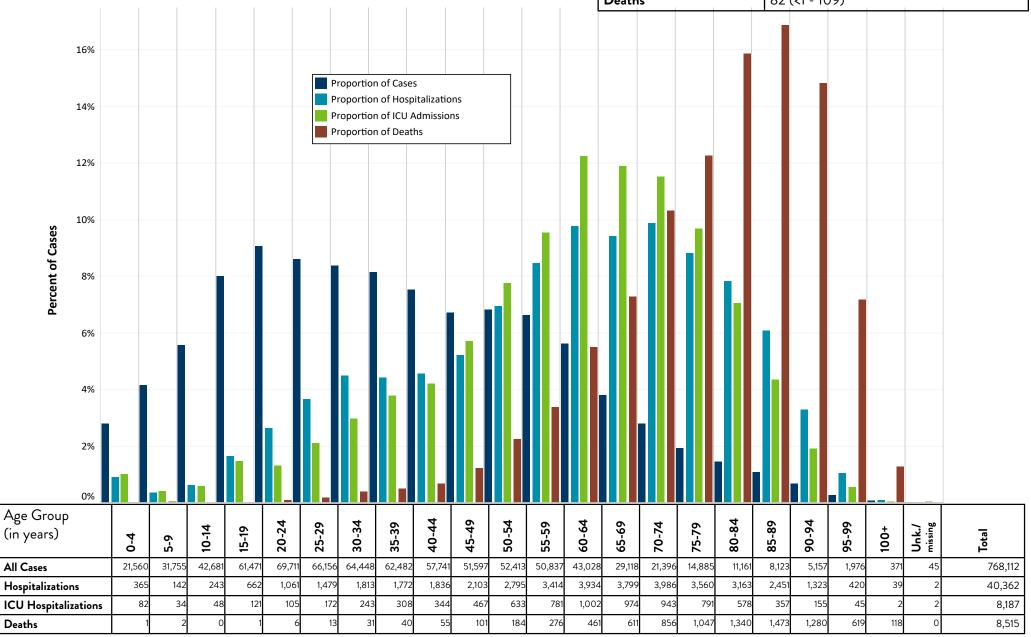
■ Up to date data for this chart is provided in the <u>Minnesota Situation Update for Coronavirus Disease 2019 (COVID-19) (https://www.health.state.mn.us/diseases/coronavirus/situation.html)</u>

|                   |        | Total [         | Total Deaths (cumulative) |  |  |
|-------------------|--------|-----------------|---------------------------|--|--|
| County            | Deaths | County          | Deaths                    |  |  |
| Aitkin            | 43     | Martin          | 36                        |  |  |
| Anoka             | 520    | McLeod          | 70                        |  |  |
| Becker            | 62     | Meeker          | 53                        |  |  |
| Beltrami          | 79     | Mille Lacs      | 67                        |  |  |
| Benton            | 111    | Morrison        | 66                        |  |  |
| Big Stone         | 4      | Mower           | 40                        |  |  |
| Blue Earth        | 59     | Murray          | 11                        |  |  |
| Brown             | 47     | Nicollet        | 52                        |  |  |
| Carlton           | 66     | Nobles          | 52                        |  |  |
| Carver            | 55     | Norman          | 9                         |  |  |
| Cass              | 44     | Olmsted         | 120                       |  |  |
| Chippewa          | 40     | Otter Tail      | 105                       |  |  |
| Chisago           | 63     | Pennington      | 27                        |  |  |
| Clay              | 99     | Pine            | 31                        |  |  |
| Clearwater        | 18     | Pipestone       | 27                        |  |  |
| Cook              | 0      | Polk            | 78                        |  |  |
| Cottonwood        | 28     | Pope            | 8                         |  |  |
| Crow Wing         | 109    | Ramsey          | 978                       |  |  |
| Dakota            | 525    | Red Lake        | 9                         |  |  |
| Dodge             | 10     | Redwood         | 43                        |  |  |
| Douglas           | 90     | Renville        | 49                        |  |  |
| Faribault         | 30     | Rice            | 131                       |  |  |
| Fillmore          | 12     | Rock            | 19                        |  |  |
| Freeborn          | 42     | Roseau          | 27                        |  |  |
| Goodhue           | 85     | Scott           | 160                       |  |  |
| Grant             | 9      | Sherburne       | 115                       |  |  |
| Hennepin          | 1,923  | Sibley          | 12                        |  |  |
| Houston           | 17     | St. Louis       | 358                       |  |  |
| Hubbard           | 44     | Stearns         | 253                       |  |  |
| Isanti            | 74     | Steele          | 25                        |  |  |
| Itasca            | 82     | Stevens         | 11                        |  |  |
| Jackson           | 14     | Swift           | 19                        |  |  |
| Kanabec           | 30     | Todd            | 36                        |  |  |
| Kandiyohi         | 97     | Traverse        | 5                         |  |  |
| Kittson           | 22     | Wabasha         | 6                         |  |  |
| Koochiching       | 19     | Wadena          | 29                        |  |  |
| Lac qui Parle     | 24     | Waseca          | 31                        |  |  |
| Lake              | 21     | Washington      | 331                       |  |  |
| Lake of the Woods | 4      | Watonwan        | 11                        |  |  |
| Le Sueur          | 32     | Wilkin          | 14                        |  |  |
| Lincoln           | 5      | Winona          | 54                        |  |  |
| Lyon              | 56     | Wright          | 171                       |  |  |
| Mahnomen          | 12     | Yellow Medicine | 20                        |  |  |
| Marshall          | 20     | Unknown/missing | 0                         |  |  |
| .1 .              | 1      |                 | Da = 21                   |  |  |

# Demographics: Age

Age groups, median age, and range for confirmed and probable cases.

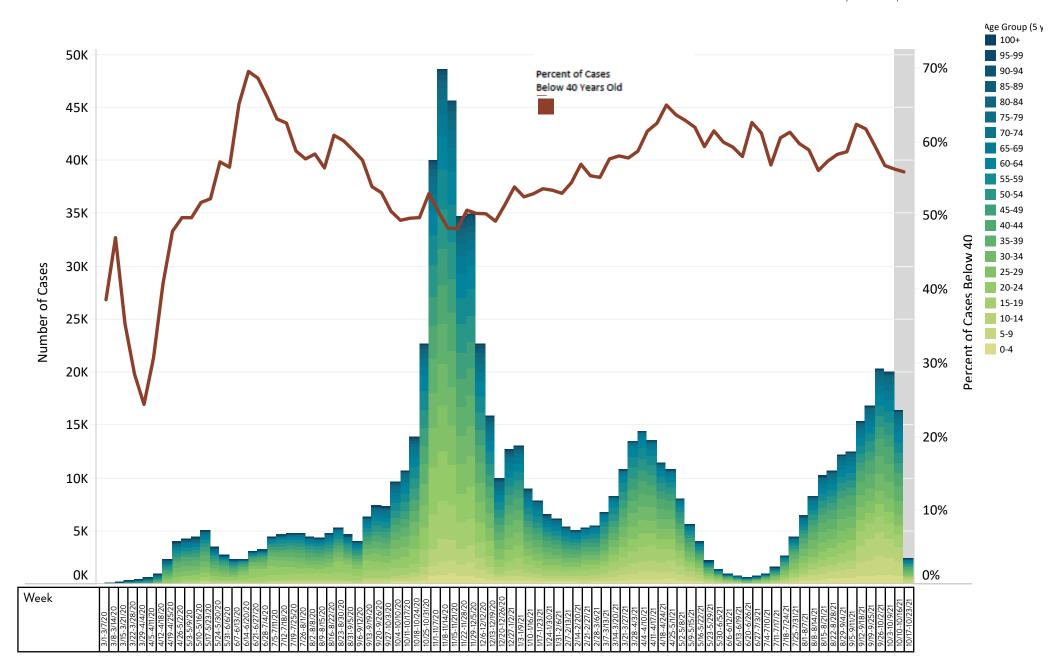




#### Cases by Age Group and Specimen Collection Date

Cases by age group by date of specimen collection in Minnesota. Numbers include confirmed and probable cases.

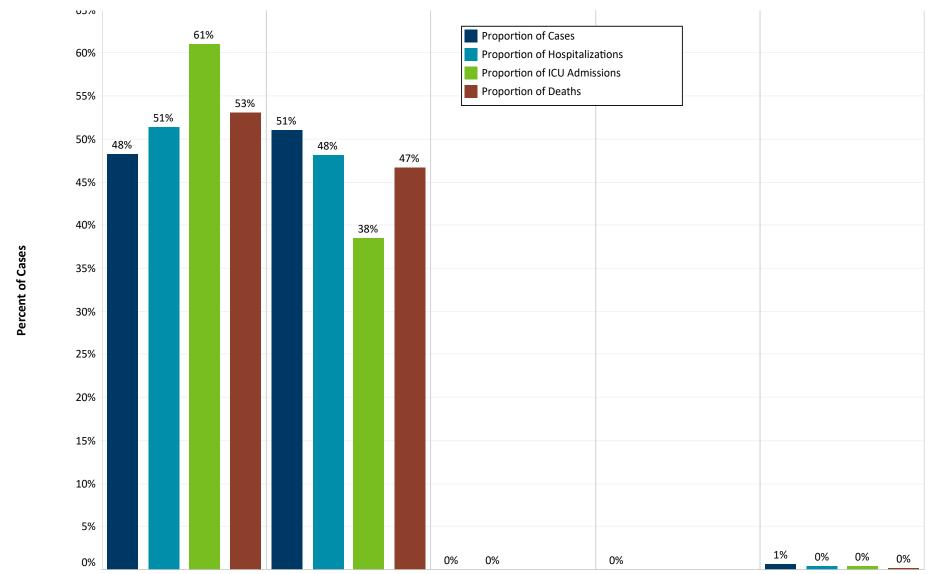
Due to the need to confirm reports and reporting delays, data may be incomplete



Downloadable CSV file of current data for this graph is provided at: Minnesota COVID-19 Weekly Report (https://www.health.state.mn.us/diseases/coronavirus/stats/index.html)

## Demographics: Gender

Gender for confirmed and probable cases. Gender is collected during case interview and is self-reported.

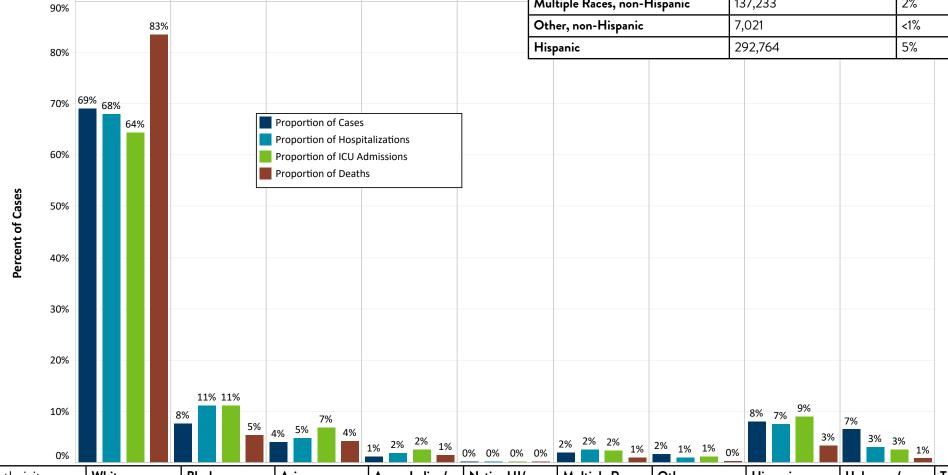


| Gender               | Male    | Female  | Other | Unk./missing | Total   |
|----------------------|---------|---------|-------|--------------|---------|
| All Cases            | 370,836 | 392,102 | 103   | 5,071        | 768,112 |
| Hospitalizations     | 20,754  | 19,448  | 1     | 159          | 40,362  |
| ICU Hospitalizations | 4,999   | 3,151   | 0     | 37           | 8,187   |
| Deaths               | 4,517   | 3,975   | 0     | 23           | 8,515   |

## Demographics: Race & Ethnicity

Race and ethnicity for confirmed and probable cases. Race and ethnicity is reported during case interview. Individuals who report more than one race are categorized into the multiple race category.

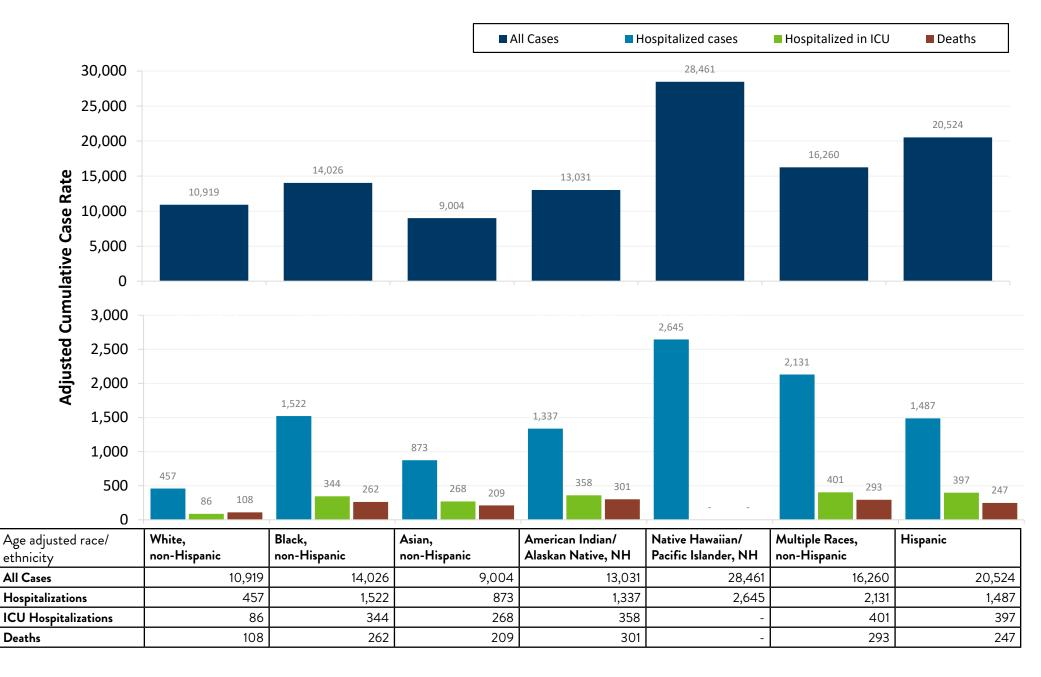
| Race/Ethnicity                                    | Minnesota Population (2018) | % of Population |
|---|-----------------------------|-----------------|
| White, non-Hispanic                               | 4,438,071                   | 80%             |
| Black, non-Hispanic                               | 336,505                     | 6%              |
| Asian, non-Hispanic                               | 260,797                     | 5%              |
| American Indian/Alaska Native,<br>non-Hispanic    | 53,168                      | 1%              |
| Native Hawaiian/Pacific Islander,<br>non-Hispanic | 1,799                       | <1%             |
| Multiple Races, non-Hispanic                      | 137,233                     | 2%              |
| Other, non-Hispanic                               | 7,021                       | <1%             |
| Hispanic  | 292,764                     | 5%              |



| Race  | e/ethnicity      | White,       | Black,       | Asian,       | Amer. Indian/ | Native HI/       |              | ,            | Hispanic | Unknown/ | Total   |
|-------|------------------|--------------|--------------|--------------|---------------|------------------|--------------|--------------|----------|----------|---------|
|       |                  | non-Hispanic | non-Hispanic | non-Hispanic | AK Native, NH | Pacific Isl., NH | non-Hispanic | non-Hispanic |          | missing  |         |
| All C | ases             | 530,787      | 58,962       | 30,050       | 8,878         | 926              | 15,051       | 12,174       | 60,931   | 50,353   | 768,112 |
| Hosp  | oitalizations    | 27,488       | 4,466        | 1,971        | 746           | 64               | 995          | 408          | 3,027    | 1,197    | 40,362  |
| ICU   | Hospitalizations | 5,276        | 910          | 561          | 201           | 13               | 191          | 89           | 736      | 210      | 8,187   |
| Deat  | hs               | 7,147        | 437          | 336          | 125           | 11               | 90           | 24           | 271      | 74       | 8,515   |

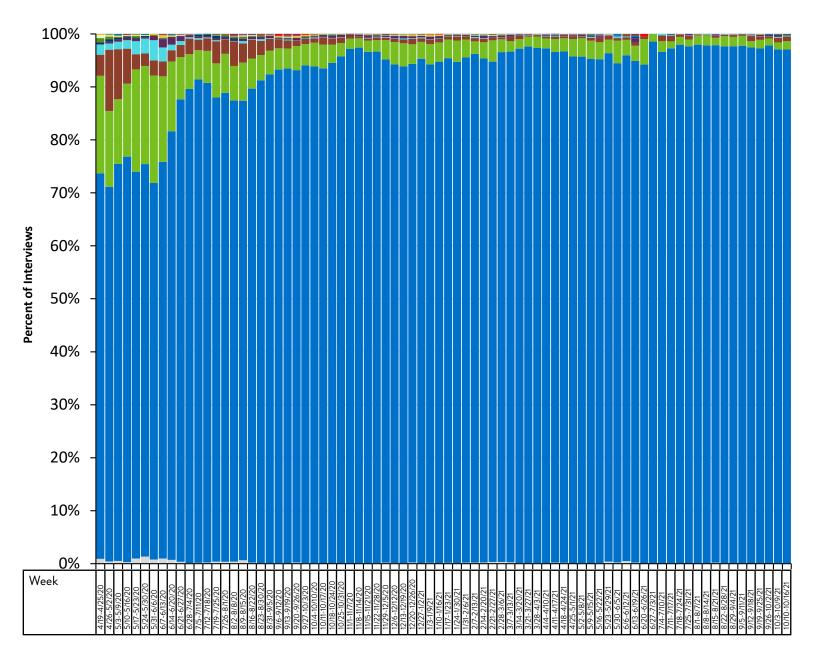
#### Age-Adjusted Race & Ethnicity Rates

Age-adjusted rates allow us to compare rates for racial and ethnic groups that have very different age distributions in Minnesota; they essentially allow us to look at what the rates would be if the underlying population age distribution was the same for all races. Rates have been suppressed when total cases are less than 25. Cumulative case rate is the number of cases by race or ethnicity per 100,000 people in Minnesota. Numbers include confirmed and probable cases.



# Demographics: Interview Language

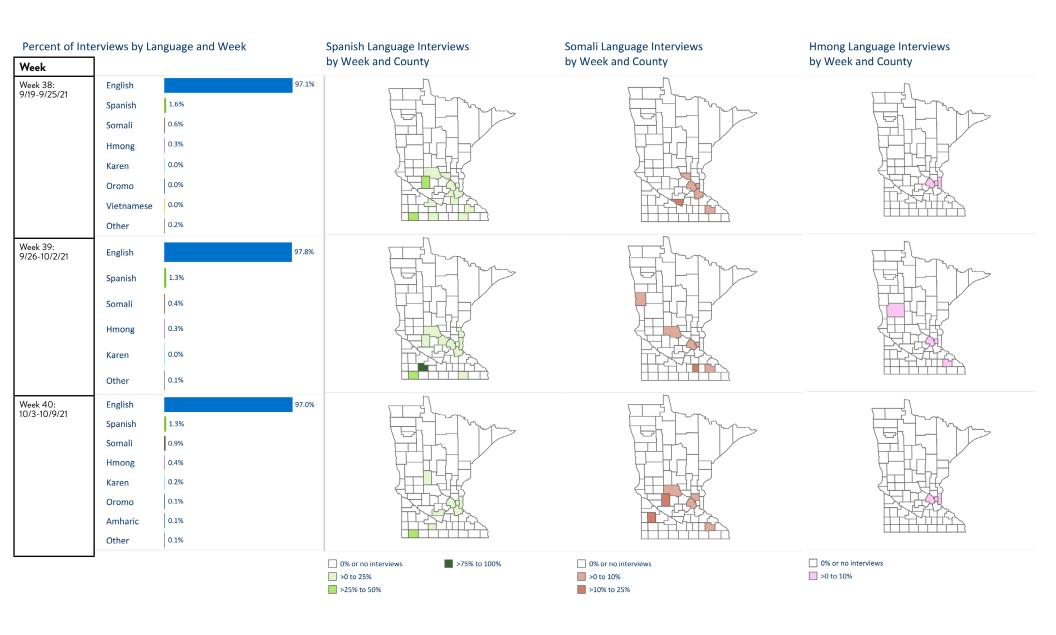
Language needs for cases interviewed by specimen collection date week. It is assumed that any interview recorded as not needing an interpreter was conducted in English.



| Language                  | Total % of<br>Interviews |
|---------------------------|--------------------------|
| Mandarin                  | <1%                      |
| Cantonese                 | <1%                      |
| Russian                   | <1%                      |
| Arabic                    | <1%                      |
| Vietnamese                | <1%                      |
| Laotian                   | <1%                      |
| Amharic                   | <1%                      |
| ■ Oromo                   | <1%                      |
| ■ Hmong                   | <1%                      |
| Karen                     | <1%                      |
| ■ Somali                  | 1%                       |
| Spanish                   | 4%                       |
| <ul><li>English</li></ul> | 94%                      |
| ■ Other                   | <1%                      |

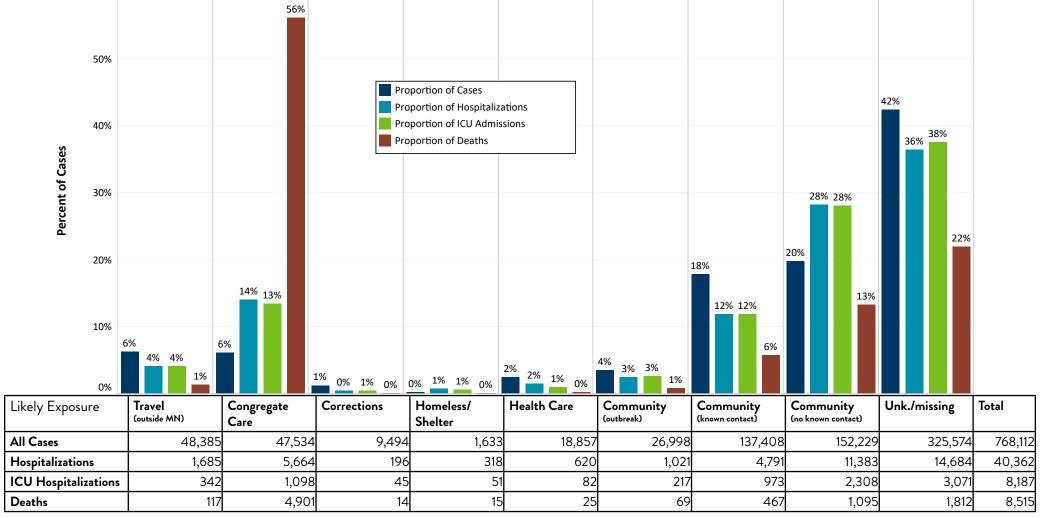
#### Interview Language by County of Residence

Percent of interviews by language and week of specimen collection by county of residence.



#### Likely Exposure

Likely exposure for confirmed and probable cases. Exposure data is collected at case interview. Cases are categorized according to a hierarchy following the order of exposure type: outbreak, travel, LTC staff and residents, corrections, homeless shelter, acute health care, community-exposure with known contact, community-no known exposure.

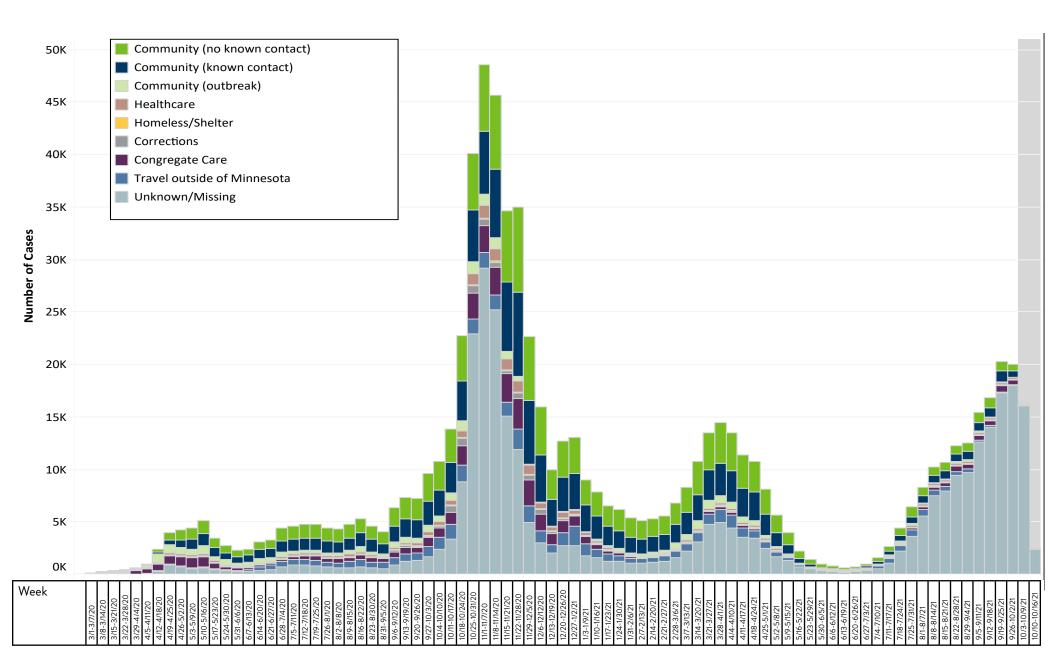


- Community (outbreak): Case was exposed to a known outbreak setting in Minnesota that is not also a congregate living setting (e.g., long-term care, corrections, shelter) or health care setting. This includes restaurant/bars, sports, worksites that are not living settings, etc.
- Travel: Case traveled outside of Minnesota in the 2 weeks before illness.
- Congregate Care Setting: Residents, and staff who are not part of a non-congregate care setting outbreak and did not have an exposure to a positive household member. Congregate care settings include long-term care facilities (LTCF), assisted living facilities, group homes, or residential behavioral health (RBH) facilities.
- Corrections: Inmates who were exposed while incarcerated, and staff of a jail/prison setting who are not part of a non-corrections outbreak and did not have an exposure to a positive household member.
- Homeless/Shelter: Residents/guests, and staff who are not part of a non-shelter outbreak and did not have an exposure to a positive household member.
- Health Care: Patients who were part of nosocomial outbreaks, and staff who are not part of a non-acute health care setting outbreak and did not have an exposure to a positive household member.
- Community (known contact with confirmed case): Case has a known exposure to a positive case and does not fit into any of the previous categories.
- Community (unknown contact with confirmed case): Case has no known exposure to a positive case and does not fit into any of the previous categories.

#### Cases by Likely Exposure and Specimen Collection Date

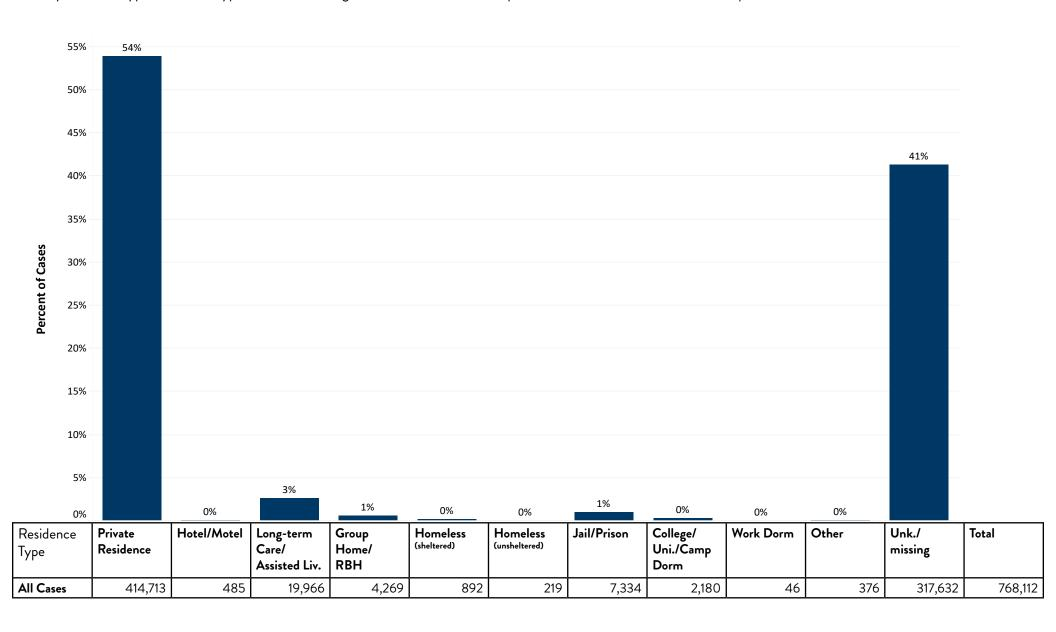
Cases by likely exposure by specimen collection date. This chart shows how exposure to COVID-19 has changed over time during the pandemic in Minnesota. Numbers include confirmed and probable cases.

Due to the need to confirm reports and reporting delays, data may be incomplete



### Residence Type

Cases by residence type. Residence type is collected during case interview and is self-reported. Numbers include confirmed and probable cases.



# Cases among Health Care Workers

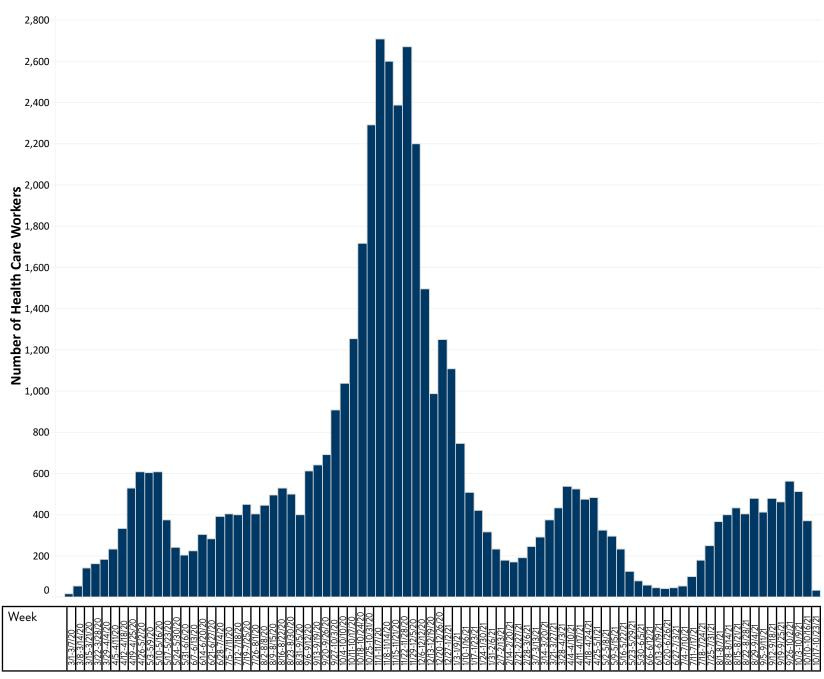
This data is for all cases who reported their occupation as health care staff in acute care or congregate care facilities. Not all cases who are health care workers were exposed at work. Numbers include confirmed and probable cases.

48,946
Total Health Care Workers
(cumulative)

1,247
Total Health Care Staff Hospitalized
(cumulative)

207
Total Health Care Staff Hospitalized in ICU
(cumulative)

Total Health Care Staff Deaths (cumulative)



#### High Risk Exposures in Health Care Workers

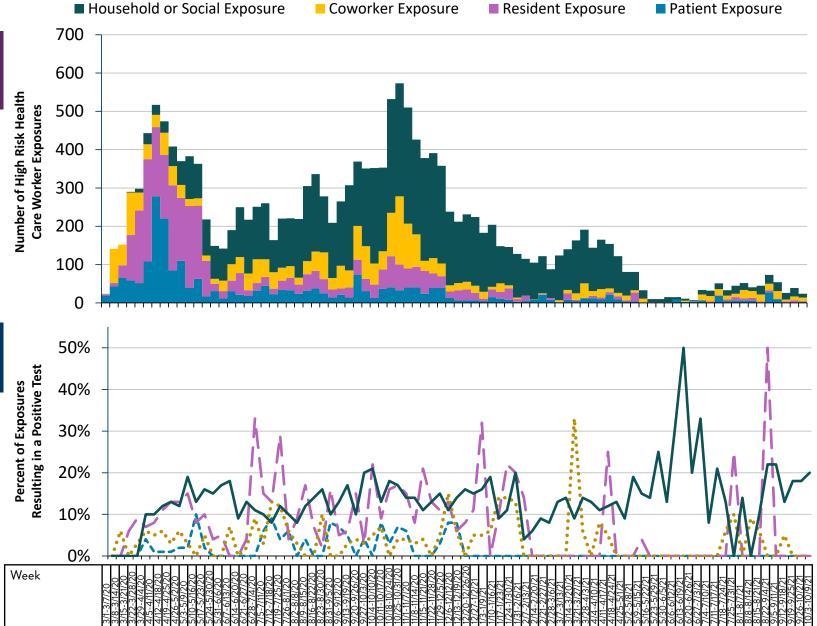
MDH works with health care facilities to monitor health care workers who have had high-risk exposures with known positive patients/residents, co-workers, or social contacts. This data shows high-risk exposures experienced by health care workers in Minnesota who have been in contact with individuals with confirmed COVID-19 and the percent of exposures that lead to a positive test within 14 days of high-risk exposure (coworker, household/social, patient or resident). This data does not capture the exposures of all health care workers who become COVID-19 cases.

16,816

Total High Risk Health Care Worker Exposures
(cumulative)

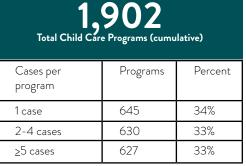
Total High Risk Health Care Worker Exposures

Reulting in a Positive Test (cumulative)

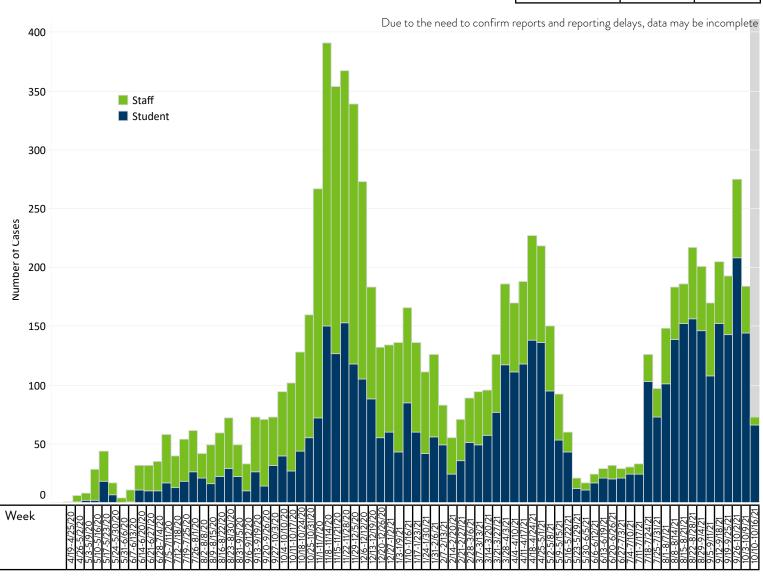


## Potential Exposure in Child Care Settings

Cases of COVID-19 with potential exposure in child care settings by specimen collection date. Cases include children and staff that attended a child care program while infectious, or who test positive and attended a child care program that reported a confirmed case in the past 28 days. Child care programs included: licensed child care centers, certified centers, summer day camps, and school-age care during peacetime emergency. Does not include in-home child cares. Cases by week are by specimen collection date. Numbers include confirmed and probable cases.



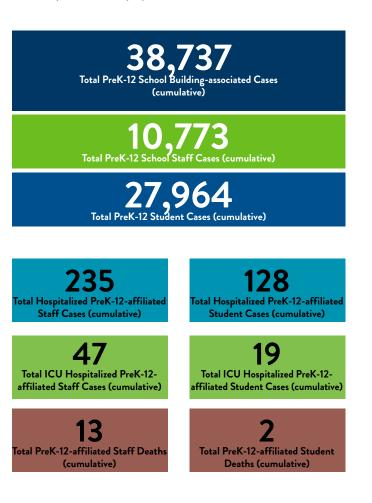


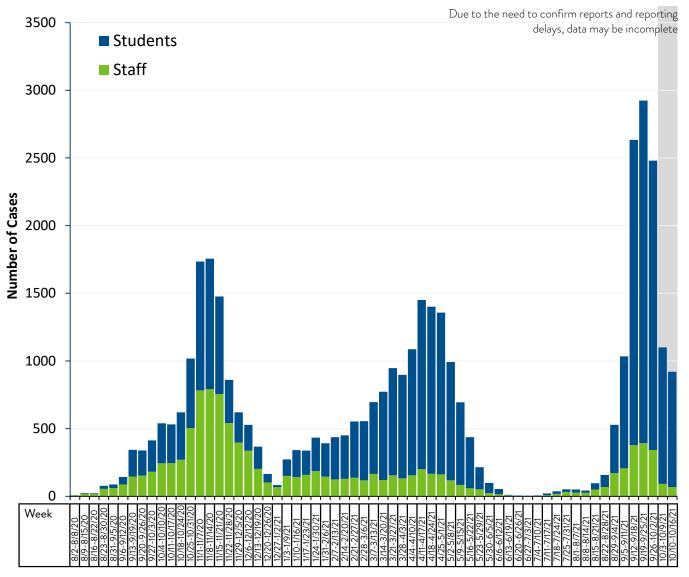


# Cases Associated with Pre-K through Grade 12 School Buildings

Cases of COVID-19 associated with school staff and students working or attending school at a prekindergarten through grade 12 building while they were able to spread COVID-19. These numbers include cases exposed in a school setting, cases exposed in other settings, and cases where the exposure setting was not confirmed. All Minnesota schools are represented including public, nonpublic, and tribal schools. Numbers include confirmed and probable cases.

Cases by week are by specimen collection date. Numbers listed as cumulative total are cumulative since Aug. 1, 2020.

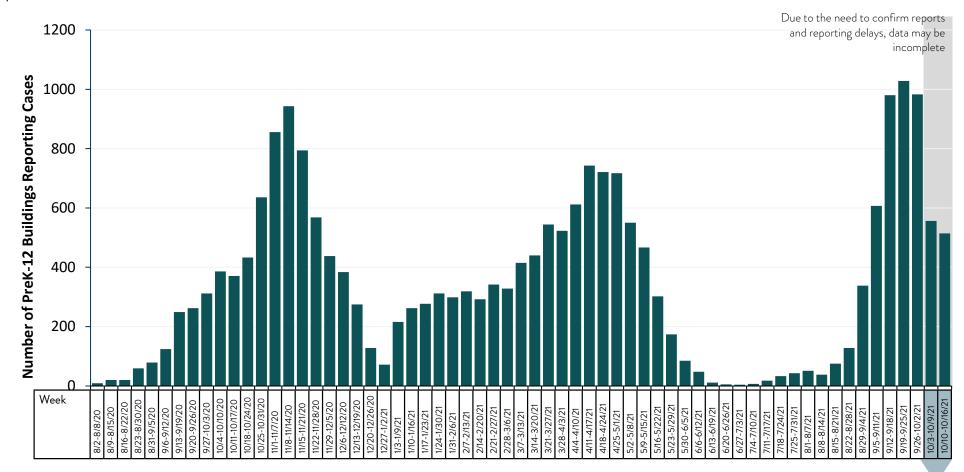




## PreK-12 School Buildings Reporting Cases

2,560
Total PreK-12 School Buildings Reporting Cases (cumulative)

Schools included are public, non-public, and tribal schools. Number of school buildings reporting cases by week are by specimen collection date. Numbers listed as cumulative total are cumulative since Aug. 1, 2020. Numbers include confirmed and probable cases.



| Cases per building | Number of buildings reporting cases<br>10/3-10/16/21 |
|--------------------|--|
| 1 case             | 405  |
| 2-4 cases          | 324  |
| ≥5 cases           | 99   |
| Total              | 828  |

A list of School buildings reporting 5 or more cases of COVID-19 in students who were in the building while infectious during a two-week reporting period by county is available in the Minnesota Situation Update for Coronavirus Disease 2019 (https://www.health.state.mn.us/diseases/coronavirus/situation.html)

# Cases that have an Affiliation with Institutes of Higher Education (IHE)

Cases of COVID-19 affiliated with faculty, staff, and students working or enrolled at a Minnesota Institute of Higher Education (IHE) while they were potentially exposed to or able to spread COVID-19. IHE include colleges, universities, and private career schools. Numbers include confirmed and probable cases.

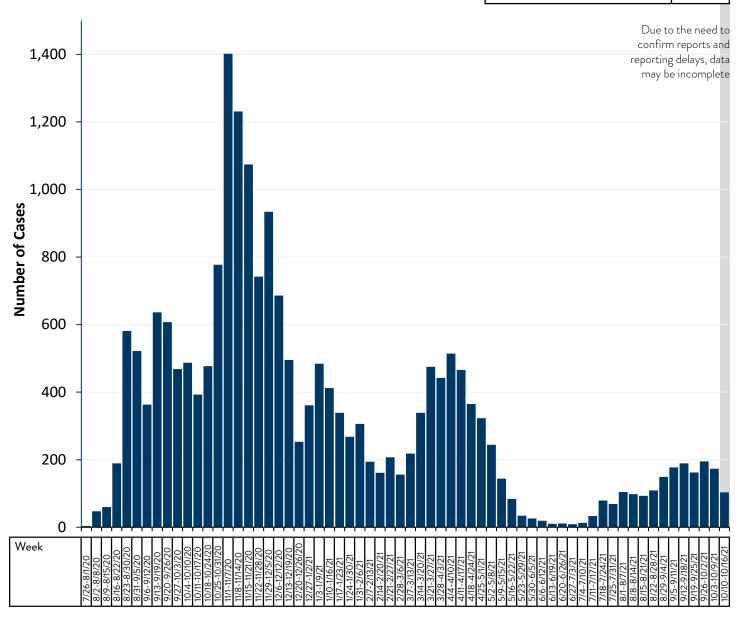
Cases by week are by specimen collection date. Numbers listed as cumulative total are cumulative since Aug. 1, 2020.

183
Total Hospitalized IHE-affiliated Cases
(cumulative)

Total ICU Hospitalized IHE-affiliated Case (cumulative)

Total IHE-affiliated Deaths
(cumulative)

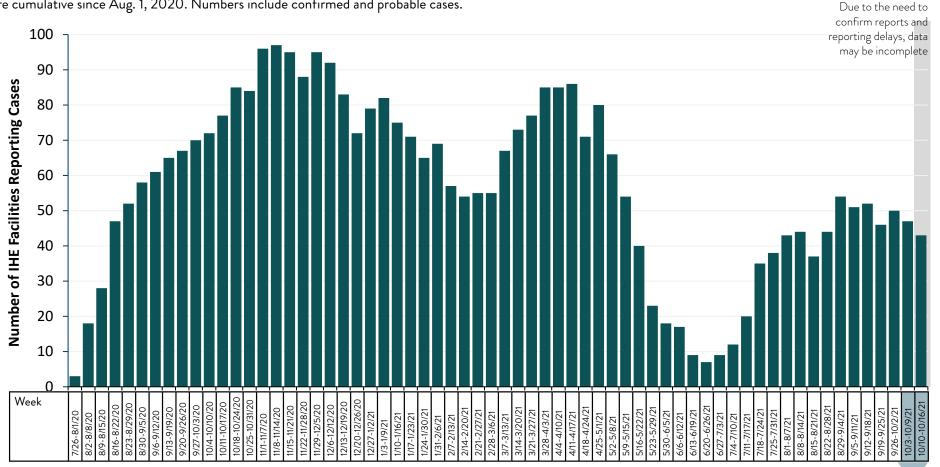




#### Minnesota IHE Facilities Reporting Cases

153
Total IHE Facilities that have Reported at Least One Case (cumulative)

Number of facilities that have had cases of COVID-19 in faculty, staff, and students working or enrolled at a Minnesota IHE while they were potentially exposed to or able to spread COVID-19. IHE include colleges, universities, and private career schools. Number of IHE Facilities reporting cases by week are by specimen collection date. Numbers listed as cumulative total are cumulative since Aug. 1, 2020. Numbers include confirmed and probable cases.



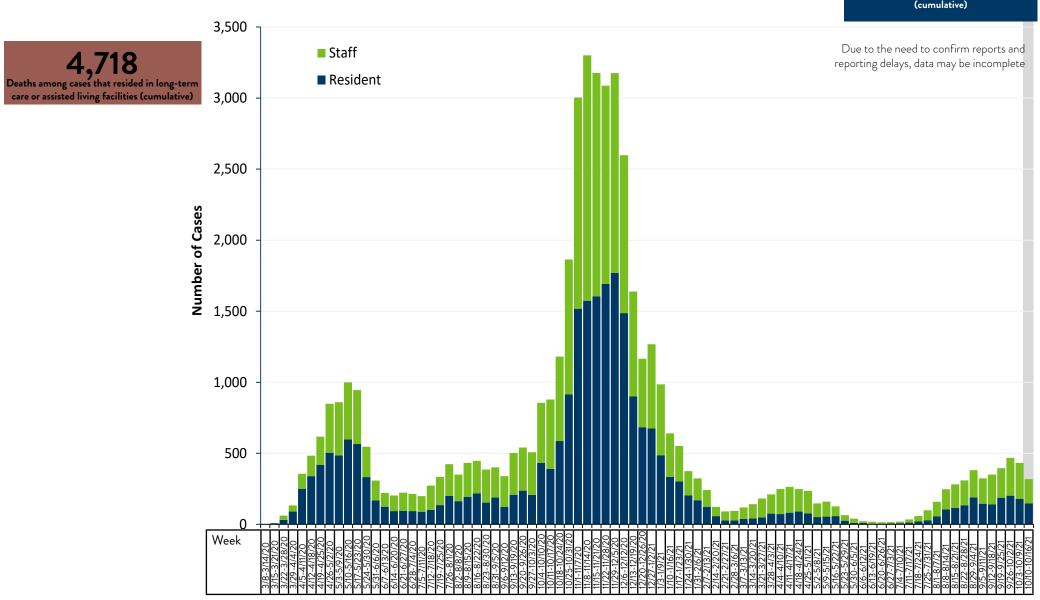
| Cases per IHE facility | Number of IHEs reporting cases<br>10/3-10/16/21 |
|------------------------|---|
| 1-10 cases             | 56  |
| 11-30 cases            | 5   |
| 31-99 cases            | 0   |
| ≥100 cases             | 0   |
| Total                  | 61  |

## Cases Associated with Congregate Care Settings

Cases of COVID-19 associated with staff and residents living in congregate settings by specimen collection date. Congregate care settings include nursing homes, assisted living-type facilities, group homes, and other communal-living settings with a healthcare component. Numbers include confirmed and probable cases.

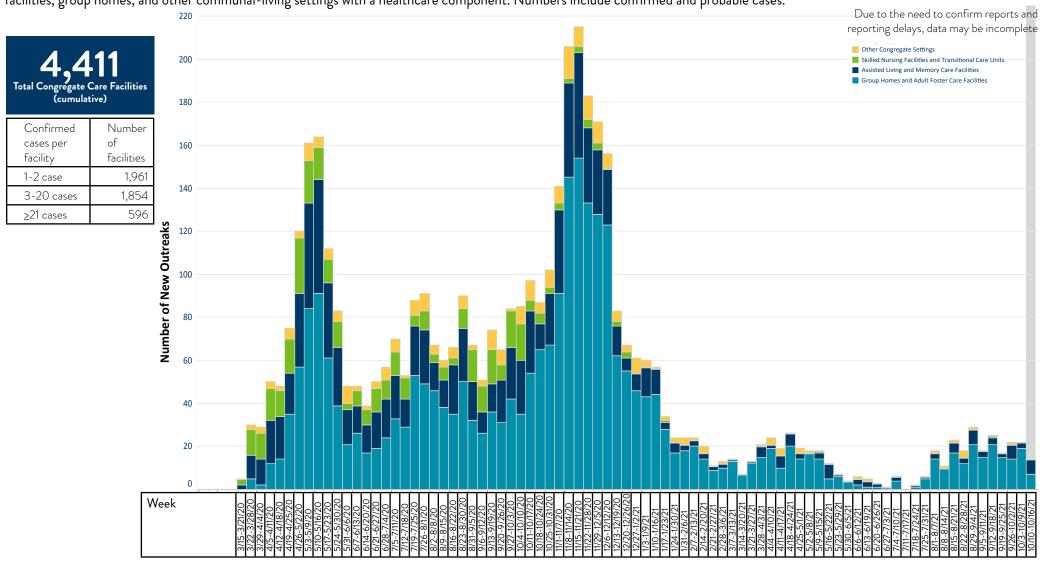
24,127
Total Congregate Care Staff
(cumulative)

24,813
Total Congregate Care Residents
(cumulative)



#### Congregate Care Facility Outbreaks

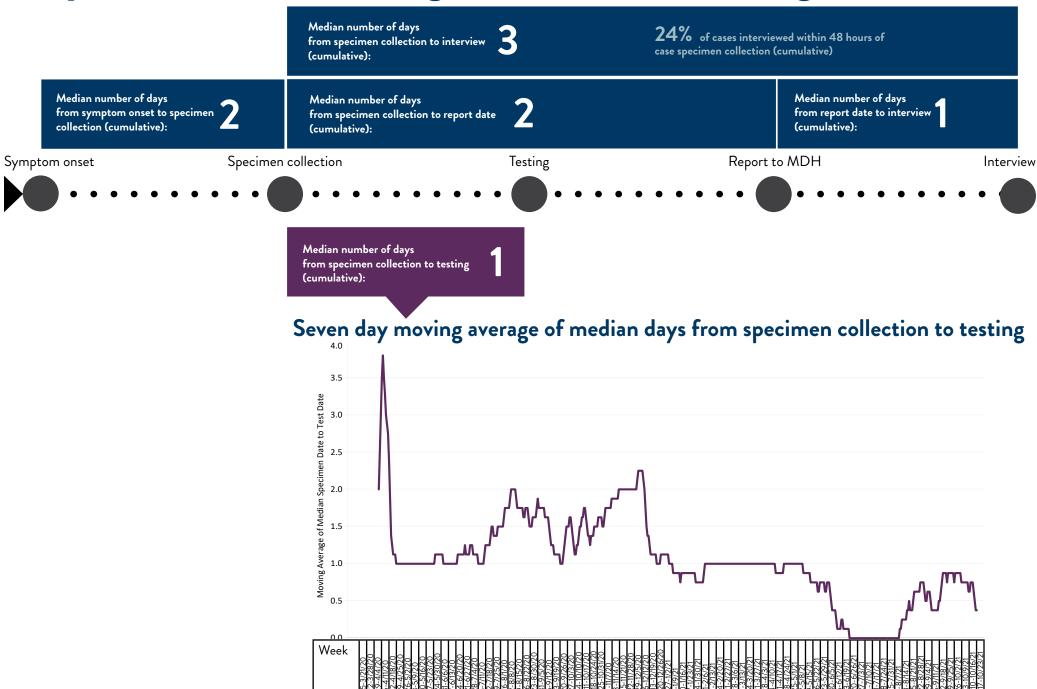
Congregate care facilities with confirmed cases in residents, staff, and visiting providers by specimen date. Congregate care settings include nursing homes, assisted living-type facilities, group homes, and other communal-living settings with a healthcare component. Numbers include confirmed and probable cases.



| Type of facility                                       | Number of outbreak facilities | Number of resident cases | Number of staff cases | Number of deaths in resident cases | Number of facilities with active outbreaks | Percent of outbreak facilities still experiencing an active outbreak |
|--|-------------------------------|--------------------------|-----------------------|------------------------------------|--|--|
| Skilled Nursing Facilities and Transitional Care Units | 368                           | 12,715                   | 12,395                | 3,110                              | 210  | 57%  |
| Assisted Living and Memory Care Facilities             | 1,081                         | 8,758                    | 7,185                 | 1,584                              | 209  | 19%  |
| Group Homes and Adult Foster Care Facilities           | 2,738                         | 2,863                    | 4,862                 | 116                                | 136  | 5%   |
| Other Congregate Care Settings                         | 265                           | 1,648                    | 1,527                 | 24                                 | 41   | 15%  |

A list of congregate care facilities reporting an exposure in the last 28 days from a case in a resident, staff person, or visiting provider and a cumulative list of long-term care facilities reporting a case in a resident, staff person, or visiting service provider are available on: Minnesota Situation Update for Coronavirus Disease 2019 (https://www.health.state.mn.us/diseases/coronavirus/situation.html)

# Response Metrics: Testing and Interview Timing



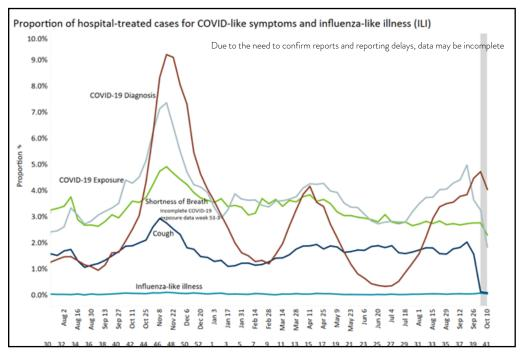
#### Syndromic Surveillance

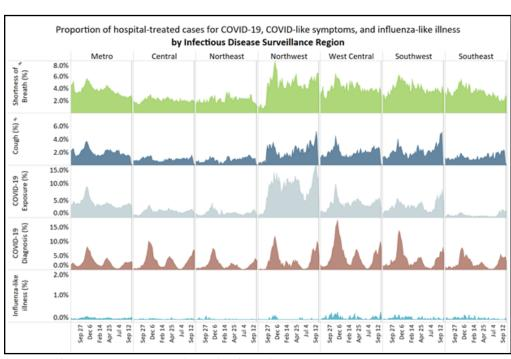
These syndromic surveillance data come from the Encounter Alert Service (EAS), which is utilizing an existing service to support and leverage the development of this activity. These data provide situational awareness to help inform public health decision making, resource allocation, and other actions.

Syndromic surveillance is a type of public health surveillance that uses near real-time data to help identify unusual activity that might need further investigation. These data help public health officials detect, monitor, and respond quickly to local public health threats and events of public health importance. The Minnesota Department of Health is currently using data on COVID-19-related symptoms and chief complaints reported during emergency department and inpatient hospital visits to identify trends. This data can provide an early signal that something is happening in a community with the outbreak even if case counts are not increasing at that time.

Data include emergency-department and inpatient hospital visits for COVID-like illness through October 16, 2021. Categories are based upon discharge diagnosis codes. Beginning with the November 27, 2020 Weekly COVID-19 report, conditions are reported from week 30 (July 20, 2020) forward due to a transition in data sources. The gray bar indicates a one week lag period in the data.

Through October 16, 2021, these data represent all patients from about 130 hospitals in Minnesota, covering approximately 88% of the hospital beds statewide. Efforts are underway to expand hospitals to more fully represent the state.





Map of Counties and Infectious Disease Surveillance Regions can be found on: Field Services Epidemiologists (https://www.health.state.mn.us/about/org/idepc/epis.html)

Minnesota Department of Health Weekly COVID-19 Report: Updated 10/21/2021 with data current as of 4 a.m. the previous day.