

This MDH Weekly COVID-19 Report presents data in an easy to interpret way and enhances the information provided in the daily Situation Update for COVID-19 web page with trends and situational insights as well as trends over time.

- <u>Minnesota Situation Update for Coronavirus Disease 2019 (COVID-19) (https://www.health.state.mn.us/diseases/coronavirus/situation.html)</u> updated daily at 11 a.m.
- Coronavirus Disease 2019 (COVID-19) (https://www.cdc.gov/coronavirus/2019-nCoV/)
- Neighboring states' COVID-19 information:
  - Wisconsin: COVID-19 (Coronavirus Disease) (https://www.dhs.wisconsin.gov/covid-19/)
  - <u>Iowa: Novel Coronavirus (COVID-19) (https://idph.iowa.gov/Emerging-Health-Issues/Novel-Coronavirus)</u>
  - North Dakota: Coronavirus (https://www.health.nd.gov/diseases-conditions/coronavirus/)
  - South Dakota: Novel Coronavirus Updates and Information (https://doh.sd.gov/news/Coronavirus.aspx)

#### Contents

About Minnesota COVID-19 Data2	Potential Exposure in Child Care Settings29
COVID-19 Overview Summary3	Student Cases Associated with PK-12 School Buildings 30
Laboratory Tests for COVID-194  Number of Tests and Percent Positive by Week5	Minnesota IHE Facilities Reporting Cases
Laboratory Test Rates by County of Residence6	Resident Cases Associated with Congregate Care Settings32
Percent of Tests Positive by County of Residence7 Weekly Percent of Tests Positive by County of Residence8 Testing Demographics: Age9	SARS-CoV-2 Variants Circulating in Minnesota33 SARS-CoV-2 Variants by Region34
Testing Demographics: Gender10	Vaccine Breakthrough (VBT) Cases35
Positive COVID-19 Cases	VBT Hospitalizations and Deaths36
New Cases by Week, 7-Day Average12	VBT Cases, Hospitalizations, and Deaths by Age Group37 VBT Cases among Health Care Workers
Cases by County of Residence	D
Cumulative Case Rate by County of Residence14	Response Metrics: Testing and Interview Timing
Weekly Case Rate by County of Residence	Syndromic Surveillance40
Hospitalizations, ICU Hospitalizations	
Hospitalizations by Week, 7-Day Average17	
ICU Hospitalizations by Week, 7-Day Average18	
COVID-19 Deaths	A 1: 1
Deaths by Week, 7-Day Average20	Archived:
Deaths by County of Residence21	Demographics: Interview Language
Demographics: Age22	Likely Exposure and Specimen Collection Date
Cases by Age Group and Specimen Collection Date23	Residence Type45
Case Rate in Children by Specimen Collection Date 24	Cases among Health Care Workers
Hospitalization Rate in Ćhildren by Specimen Collection .25	High Risk Exposures in Health Care Workers47 Staff with Potential Exposure in Child Care Settings48
Demographics: Gender	Staff Cases Associated with PK-12 Schools
Demographics: Race & Ethnicity27	Staff Cases Associated with Congregate Care Settings 52
Age-Adjusted Race & Ethnicity Rates 28	Congregate Care Facility Outbreaks53

Potential Exposure in Child Care Settings	29
Student Cases Associated with PK-12 School Buildings	.30
Minnesota IHE Facilities Reporting Cases	3 <sup>-</sup>
Resident Cases Associated with Congregate Care Settings	32
SARS-CoV-2 Variants Circulating in Minnesota	
Vaccine Breakthrough (VBT) Cases	. 36 37
Response Metrics: Testing and Interview Timing	. 39

iivea.	
Demographics: Interview Language	41
Interview Language by County of Residence	-2
Likely Exposure4	-3
Likely Exposure and Specimen Collection Date4	4
Residence Type4	15
Cases among Health Care Workers	-6
High Risk Exposures in Health Care Workers4	17
Staff with Potential Exposure in Child Care Settings 4	8
Staff Cases Associated with PK-12 Schools	
PreK-12 School Buildings Reporting Cases5	0
Cases that have an Affiliation with IHE	51
Staff Cases Associated with Congregate Care Settings 5	2
Congregate Care Facility Outbreaks5	

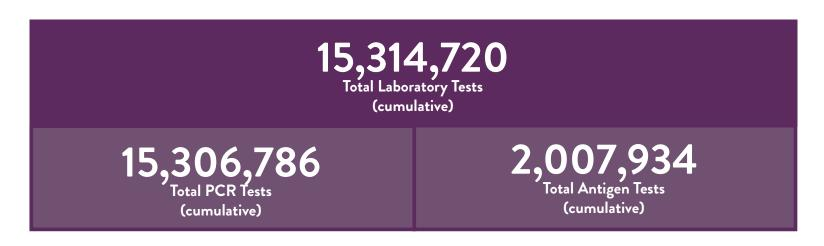
#### **About Minnesota** COVID-19 Data

- Data is for cases that were tested and returned positive.
  - At-home test results are not counted by MDH.
  - Many people with COVID-19 are not tested, so the cases in this report represent only a fraction of the total number of cases in Minnesota.
- All data is preliminary and may change as cases are investigated.
  - Many data points are collected during case interviews. Data presented below is for all cases, regardless of interview status. Data for cases pending interview may be listed as "unknown/missing".
  - As of 10/28/21, case interviews are prioritized. Priority groups include people under 18 years old, hospitalizations, deaths, and people with vaccine breakthrough or variants. Therefore, not all cases were contacted for interview.
- Minnesota uses the CSTE standardized surveillance case definition.
  - A person is counted as having a reinfection if they test positive (confirmed or probable) for COVID-19 more than 90 days after a previous lab-confirmed case. Cases include reinfections unless otherwise noted.
  - · Positive PCR test results are considered confirmed cases. Positive antigen test results are considered probable cases. All probable cases get the same public health follow up and recommendations as cases confirmed by PCR tests. Total cases includes confirmed and probable cases unless otherwise noted.
  - A person with a positive PCR test result following a positive antigen test result would move from being a probable case to a confirmed case.
- Weekly data is reported by MMWR week, which is the week of the year assigned by the National Notifiable Diseases Surveillance System for the purposes of disease reporting and publishing.
- Numbers listed as cumulative total are cumulative since 1/20/20 for confirmed (PCR) tests and cases, and since 9/1/20 for probable (antigen) tests and cases, unless specified otherwise.



health.mn.gov/coronavirus

## **COVID-19 Overview Summary**





47,746
Total Hospitalizations
(cumulative)

9,421
Total ICU Hospitalizations
(cumulative)

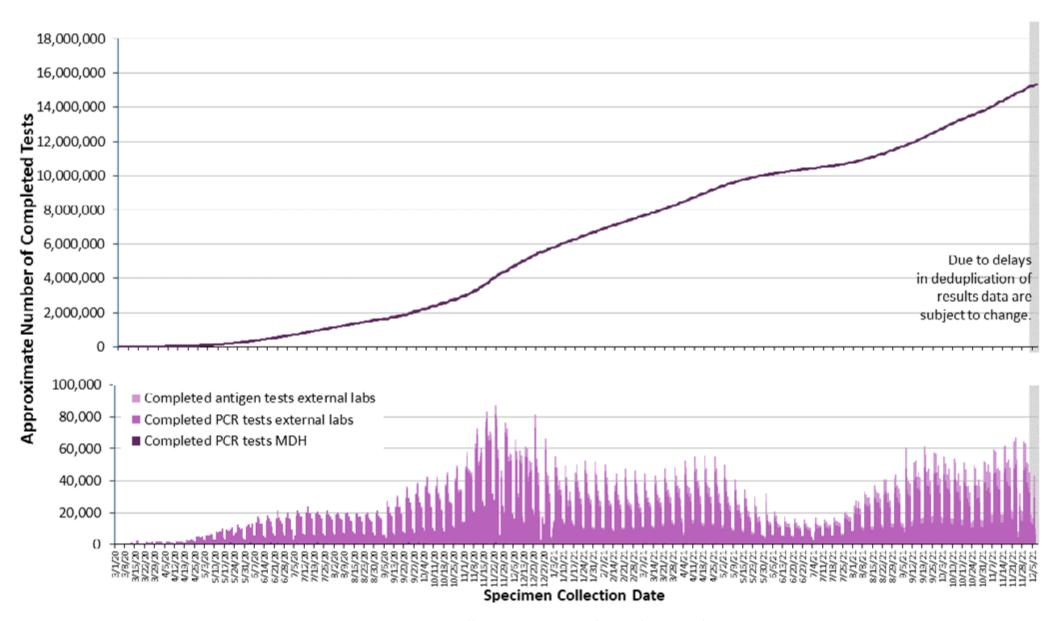
9,814
Total Deaths
(cumulative)

905,872
Total No Longer Needing Isolation (cumulative)

## **Laboratory Tests for COVID-19**

15,314,720
Total Laboratory Tests
(cumulative)

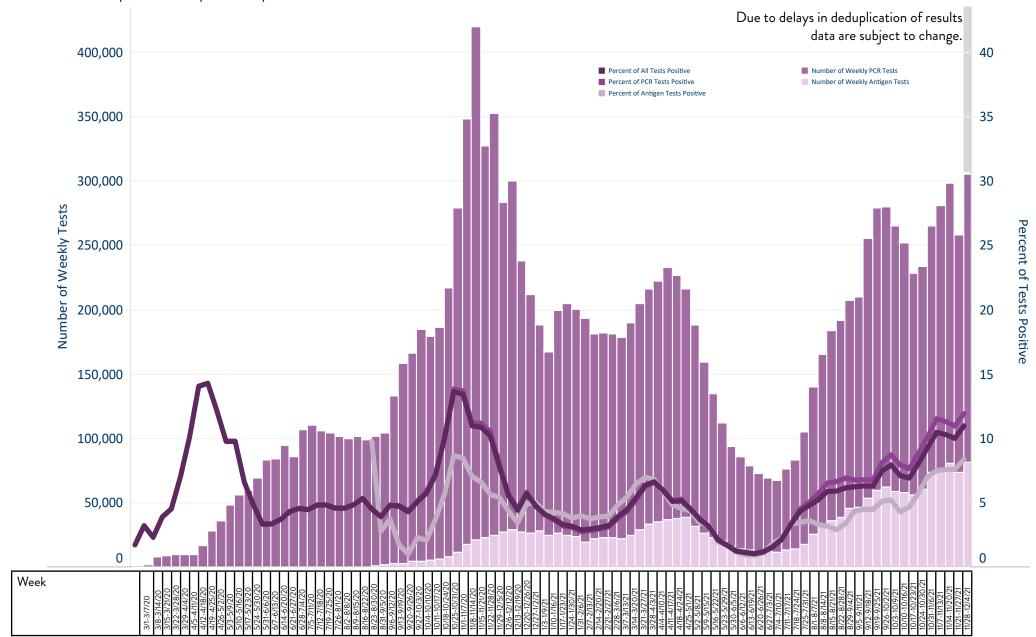
Testing numbers show how many total tests have been done for cases who live in Minnesota. Some people get tested more than once. Tests are reported per test to account for changes in testing capacity and for individuals who are tested more than once over the course of the pandemic. Tests are reported by the date the test was run in the laboratory.



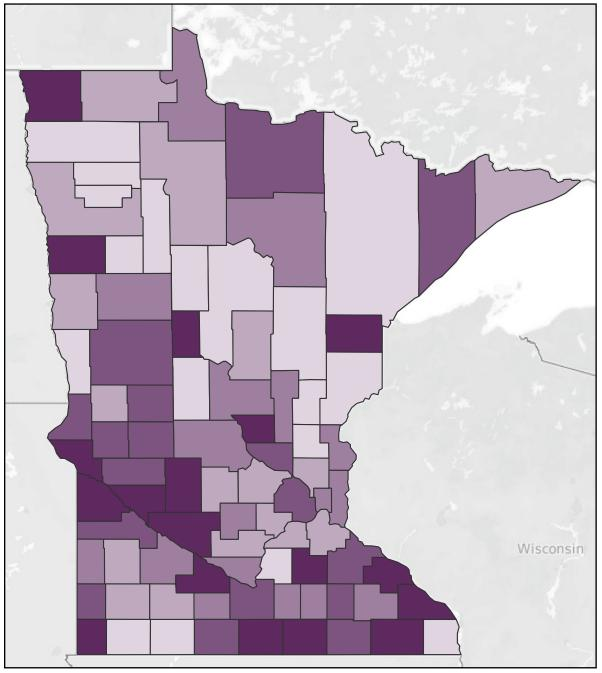
Current data: Minnesota Situation Update for Coronavirus Disease 2019 (COVID-19) (https://www.health.state.mn.us/diseases/coronavirus/situation.html)

## Number of Tests and Percent Positive by Week

Number of tests and percentage positive by date of laboratory testing. Only tests reported by laboratories reporting both positive and negative results are included in positivity calculations. Percent positive is the percent of positive tests from the total number of tests.



Cumulative rate of tests by county of residence per 10,000 people. Only tests reported by laboratories reporting both positive and negative results are included.

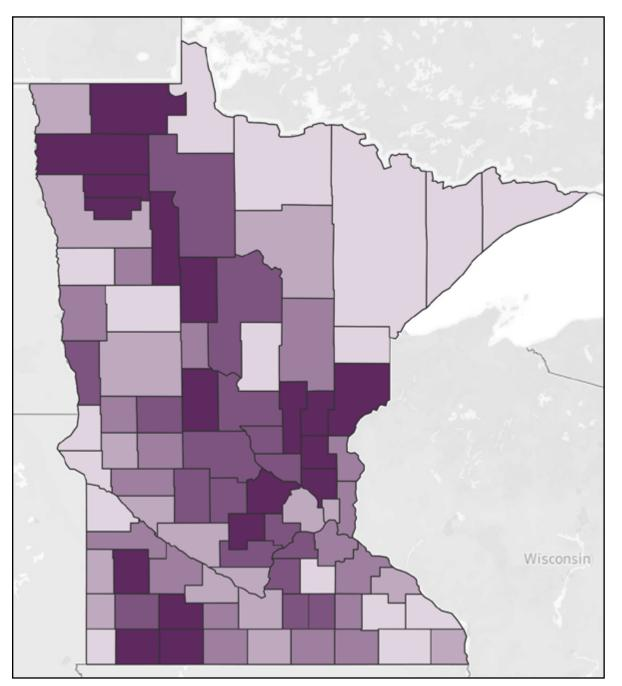


461164			tests per 10,000 people statewide			
County	Number of Tests	Cumulative Rate	County	Number of Tests	Cumulative Rate	
Aitkin	31,817	20,094	Martin	54,852	27,475	
Anoka	817,587	23,532	McLeod	91,592	25,567	
Becker	84,159	24,919	Meeker	56,610	24,529	
Beltrami	100,195	21,726	Mille Lacs	68,610	26,667	
Benton	120,159	30,207	Morrison	88,635	26,901	
Big Stone	18,664	37,209	Mower	108,219	27,327	
Blue Earth	186,863	28,175	Murray	20,004	23,948	
Brown	76,681	30,416	Nicollet	90,925	26,914	
Carlton	115,314	32,446	Nobles	42,094	19,275	
Carver	229,804	22,885	Norman	20,859	31,802	
Cass	50,723	17,477	Olmsted	404,683	26,439	
Chippewa	37,567	31,280	Otter Tail	161,391	27,830	
Chisago	140,850	25,737	Pennington	23,069	16,264	
Clay	140,619	22,391	Pine	58,301	20,015	
Clearwater	15,634	17,742	Pipestone	25,321	27,568	
Cook	12,414	23,374	Polk	69,816	22,100	
Cottonwood	27,942	24,571	Pope	30,468	27,749	
Crow Wing	137,077	21,467	Ramsey	1,438,943	26,574	
Dakota	1,035,902	24,770	Red Lake	6,290	15,694	
Dodge	56,511	27,457	Redwood	40,929	26,697	
Douglas	103,749	27,887	Renville	43,599	29,617	
Faribault	43,917	31,604	Rice	255,631	38,870	
Fillmore	59,934	28,693	Rock	28,272	30,035	
Freeborn	93,619	30,669	Roseau	35,442	22,922	
Goodhue	128,292	27,759	Scott	336,379	23,462	
Grant	14,495	24,411	Sherburne	266,695	28,606	
Hennepin	3,369,553	27,273	Sibley	33,818	22,678	
Houston	29,299	15,699	St. Louis	555,963	27,787	
Hubbard	31,276	14,992	Stearns	420,990	26,846	
Isanti	83,174	21,341	Steele	95,328	25,992	
Itasca	115,910	25,642	Stevens	27,847	28,462	
Jackson	18,224	18,139	Swift	26,242	27,884	
Kanabec	28,659	17,907	Todd	47,678	19,508	
Kandiyohi	125,426	29,403	Traverse	9,494	28,451	
Kittson	12,716	29,320	Wabasha	65,457	30,445	
Koochiching	35,085	27,748	Wadena	49,795	36,491	
Lac qui Parle	21,631	31,937	Waseca	49,094	26,101	
Lake	29,119	27,551	Washington	675,659	26,672	
Lake of the Woods	10,037	26,351	Watonwan	27,905	25,431	
Le Sueur	59,442	21,242	Wilkin	11,975	18,879	
Lincoln	14,505	25,416	Winona	146,462	28,804	
Lyon	62,965	24,368	Wright	291,383	21,951	
Mahnomen	10,254	18,623	Yellow Medicine	26,905	27,265	
Marshall	14,700	15,652	Unknown/missing	563,422		
			. 6: 11			

## Percent of Tests Positive by County of Residence

6.5%
% positive statewide (cumulative)

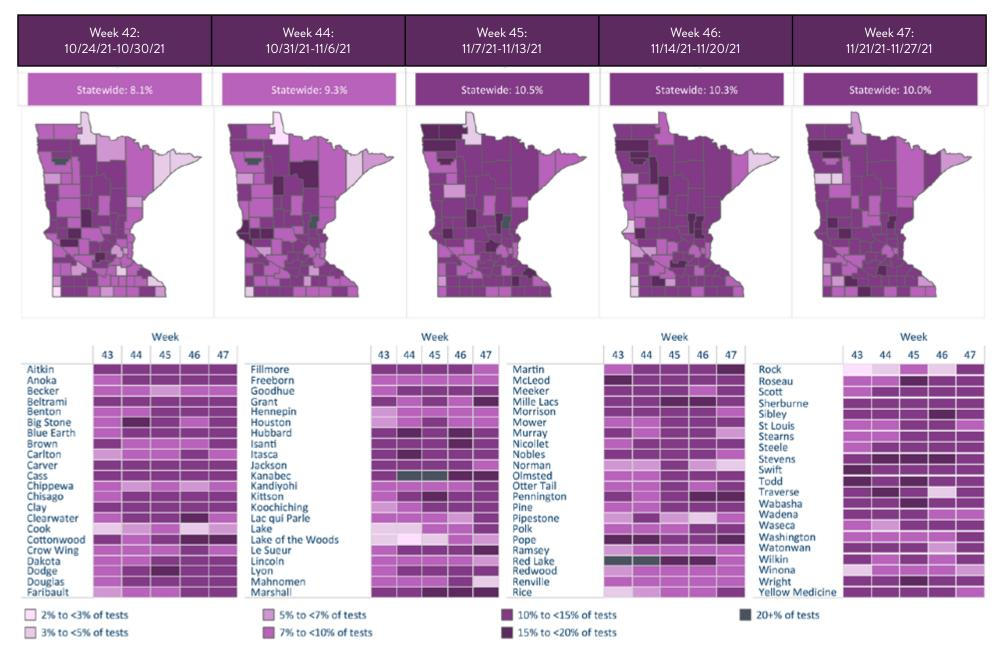
Positive number of tests and positivity calculations include only tests reported by labs that report both positive and negative results. Percent positive is the percent of positive tests from the total number of tests by county of residence.



		% positive statewide (cumulative)			
County	% Positive	County	% Positive		
Aitkin	7.1%	Martin	7.1%		
Anoka	8.4%	McLeod	8.2%		
Becker	5.7%	Meeker	7.8%		
Beltrami	8.1%	Mille Lacs	8.5%		
Benton	7.7%	Morrison	7.6%		
Big Stone	4.7%	Mower	6.8%		
Blue Earth	6.3%	Murray	7.7%		
Brown	6.4%	Nicollet	6.1%		
Carlton	4.7%	Nobles	12.2%		
Carver	7.4%	Norman	4.2%		
Cass	8.2%	Olmsted	5.7%		
Chippewa	5.9%	Otter Tail	5.9%		
Chisago	7.3%	Pennington	9.2%		
Clay	6.7%	Pine	8.2%		
Clearwater	9.4%	Pipestone	6.0%		
Cook	2.7%	Polk	6.0%		
Cottonwood	8.2%	Pope	6.7%		
Crow Wing	5.7%	Ramsey	5.8%		
Dakota	7.1%	Red Lake	9.6%		
Dodge	6.5%	Redwood	6.9%		
Douglas	7.7%	Renville	6.3%		
Faribault	6.2%	Rice	4.6%		
Fillmore	5.2%	Rock	5.5%		
Freeborn	6.4%	Roseau	9.2%		
Goodhue	6.5%	Scott	7.8%		
Grant	7.0%	Sherburne	8.1%		
Hennepin	5.9%	Sibley	7.6%		
Houston	6.2%	St. Louis	5.2%		
Hubbard	8.5%	Stearns	8.1%		
Isanti	8.6%	Steele	7.5%		
Itasca	6.3%	Stevens	6.0%		
Jackson	8.6%	Swift	6.9%		
Kanabec	9.2%	Todd	9.5%		
Kandiyohi	8.0%	Traverse	5.8%		
Kittson	6.0%	Wabasha	5.8%		
Koochiching	5.2%	Wadena	6.8%		
Lac qui Parle	5.4%	Waseca	8.2%		
Lake	4.8%	Washington	6.7%		
Lake of the Woods	5.4%	Watonwan	7.0%		
Le Sueur	7.6%	Wilkin	8.2%		
Lincoln	5.9%	Winona	4.8%		
Lyon	8.7%	Wright	8.8%		
Mahnomen	6.7%	Yellow Medicine	6.6%		
Marshall	10.4%	Unknown/missing	3.8%		
ss day unless	specifically	noted	Page 7		

## Weekly Percent of Tests Positive by County of Residence

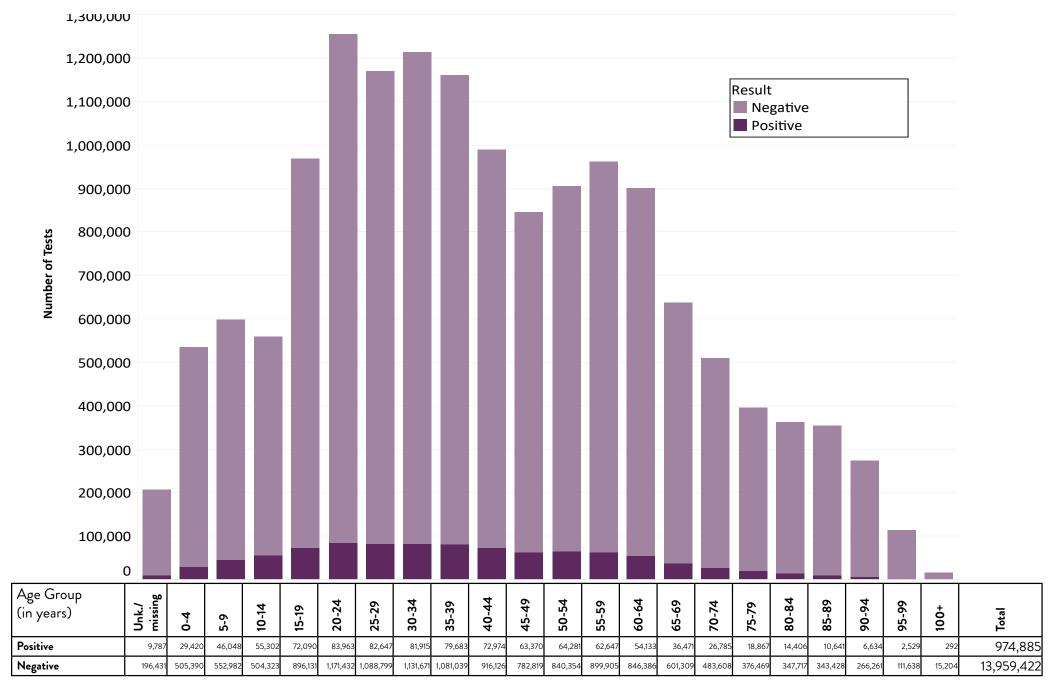
Percent of positive tests by county of residence in Minnesota by week of specimen collection. Only tests reported by laboratories reporting both positive and negative results are included in positivity calculations. Percent positive is the percent of positive tests from the total number of tests by county of residence.



Downloadable CSV file of current data for these maps is provided at: Minnesota COVID-19 Weekly Report (https://www.health.state.mn.us/diseases/coronavirus/stats/index.html)

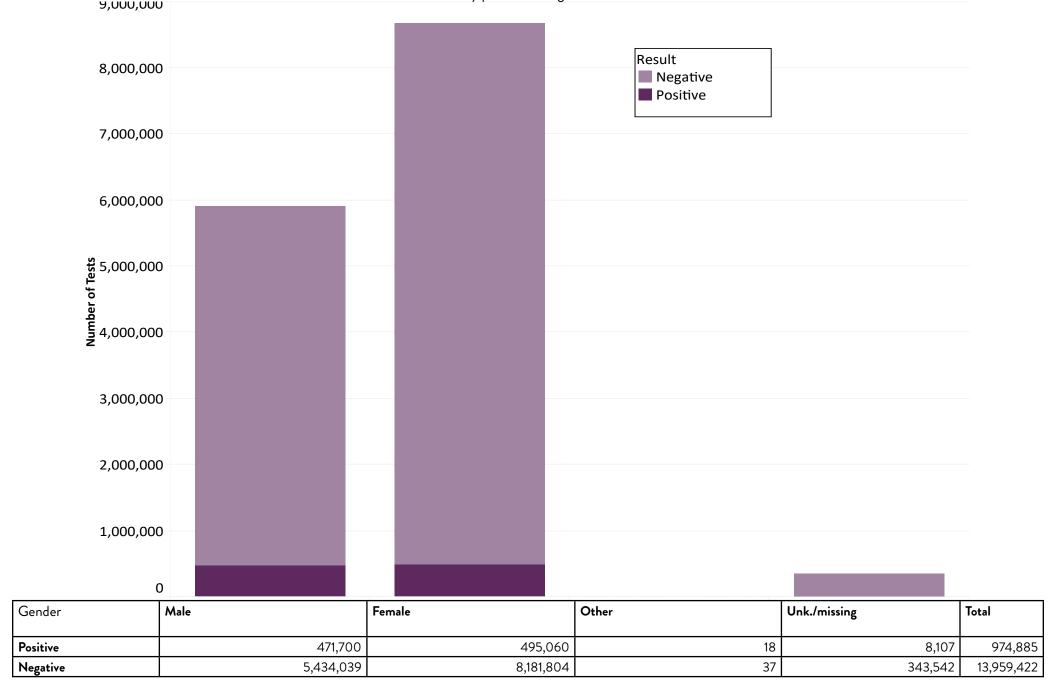
## Testing Demographics: Age

Number of positive and negative tests by age group. Only tests reported by laboratories reporting both positive and negative results are included in positivity calculations, inconclusive test results are not included (inconclusive test results are those that are not clearly positive or negative).



## Testing Demographics: Gender

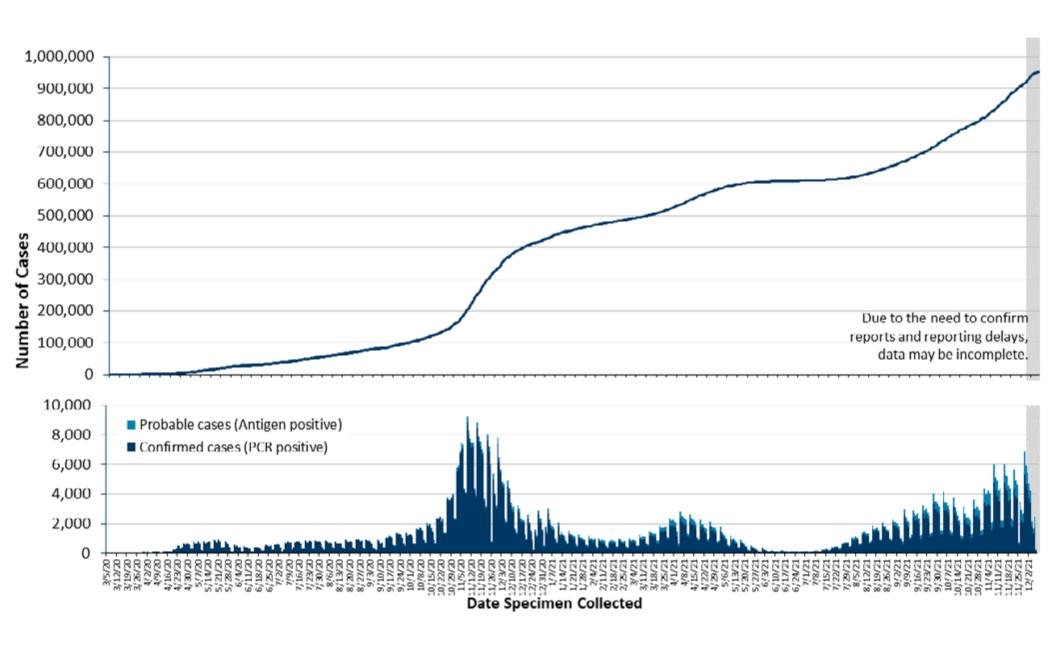
Number of positive and negative tests by gender. Only tests reported by laboratories reporting both positive and negative results are included in positivity calculations, inconclusive test results are not included (inconclusive test results are those that are not clearly positive or negative).



### Positive COVID-19 Cases

Total positive cases are represented by the date of positive specimen collection.

952,232
Total Positive Cases,
including Reinfections
(cumulative)

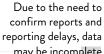


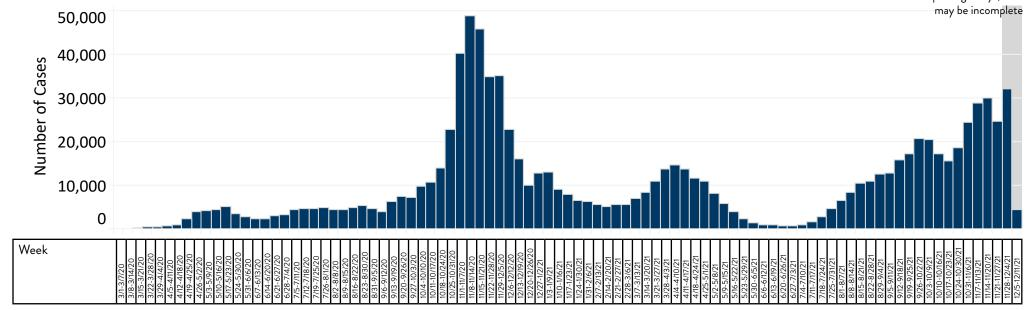
■ Tables of current data: Minnesota Situation Update for Coronavirus Disease 2019 (COVID-19) (https://www.health.state.mn.us/diseases/coronavirus/situation.html)

## New Cases by Week, 7-Day Average

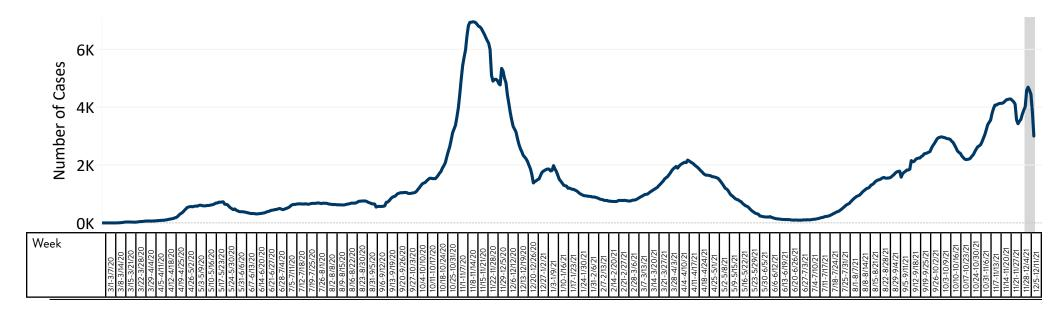
Cases by week of specimen collection date, and 7-day moving average of new cases.

#### New Cases by Week of Specimen Collection



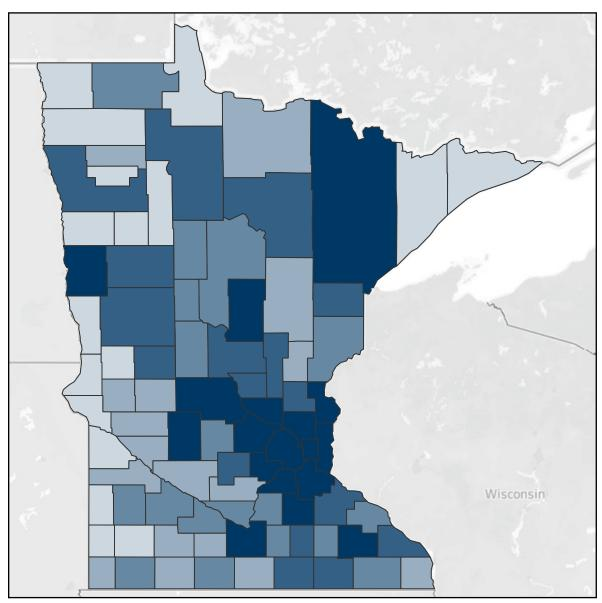


#### Seven Day Moving Average of New Cases



## Cases by County of Residence Cumulative number of positive cases by county of residence, cases no longer needing isolation. Cases

Cumulative number of positive cases by county of residence, cases no longer needing isolation. Cases no longer needing isolation represents individuals with COVID-19 who no longer need to self-isolate. MDH does not track cases over time to determine whether they have fully recovered.



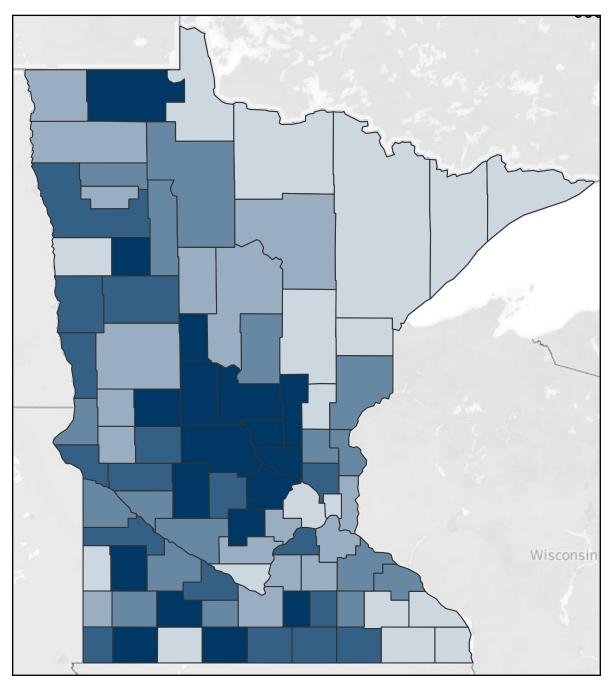
- Up to date data for this chart is provided in the Minnesota Situation Update for Coronavirus Disease 2019 (COVID-19) (https://www.health.state.mn.us/diseases/coronavirus/situation.html)
- Confirmed cases by USPS zip code of residence is available as a downloadable CSV file at: Minnesota COVID-19
   Weekly Report (https://www.health.state.mn.us/diseases/coronavirus/stats/index.html)

#### 952,232 Total Positive Cases (cumulative)

905,872 No Longer Needing Isolation (cumulative)

County	Cases	Cases no longer needing isolation	County	Cases	Cases no longer needing isolation
Aitkin	2,322	2,171	Martin	3,991	3,812
Anoka	66,862	63,548	McLeod	7,471	7,044
Becker	6,421	6,204	Meeker	4,480	4,259
Beltrami	8,388	8,057	Mille Lacs	5,531	5,235
Benton	9,475	8,884	Morrison	6,909	6,650
Big Stone	971	940	Mower	7,549	7,281
Blue Earth	11,951	11,391	Murray	1,553	1,507
Brown	4,840	4,641	Nicollet	5,427	5,159
Carlton	5,711	5,405	Nobles	5,327	5,192
Carver	17,449	16,620	Norman	1,065	1,041
Cass	5,149	4,953	Olmsted	23,374	22,153
Chippewa	2,265	2,151	Otter Tail	10,120	9,661
Chisago	10,307	9,879	Pennington	2,591	2,486
Clay	12,423	12,012	Pine	5,356	5,108
Clearwater	1,624	1,554	Pipestone	1,547	1,467
Cook	322	308	Polk	6,164	5,930
Cottonwood	2,378	2,261	Pope	2,121	2,059
Crow Wing	11,589	11,096	Ramsey	77,216	72,894
Dakota	70,543	67,068	Red Lake	721	702
Dodge	3,775	3,585	Redwood	2,891	2,768
Douglas	8,152	7,746	Renville	2,756	2,635
Faribault	2,677	2,543	Rice	11,881	11,307
Fillmore	3,173	3,034	Rock	1,798	1,740
Freeborn	5,919	5,556	Roseau	3,275	3,128
Goodhue	8,519	7,990	Scott	27,091	25,805
Grant	1,050	1,000	Sherburne	19,693	18,815
Hennepin	185,762	176,746	Sibley	2,655	2,509
Houston	2,837	2,712	St. Louis	30,845	29,151
Hubbard	3,646	3,497	Stearns	34,958	33,260
Isanti	7,348	6,919	Steele	7,132	6,814
Itasca	7,989	7,635	Stevens	1,744	1,664
Jackson	1,656	1,593	Swift	1,787	1,705
Kanabec	2,636	2,461	Todd	5,042	4,870
Kandiyohi	10,122	9,714	Traverse	614	599
Kittson	784	709	Wabasha	3,900	3,740
Koochiching	1,854	1,738	Wadena	3,107	2,986
Lac qui Parle	1,263	1,198	Waseca	4,039	3,692
Lake	1,364	1,303	Washington	42,541	40,200
Lake of the Woods	540	521	Watonwan	2,056	1,956
Le Sueur	4,806	4,544	Wilkin	1,240	1,193
Lincoln	915	868	Winona	7,314	7,042
Lyon	5,410	5,211	Wright	27,009	25,734
Mahnomen	1,101	1,045	Yellow Medicine	1,933	1,855
Marshall	1,571	1,512	Unknown/missing	559	541
			ō		

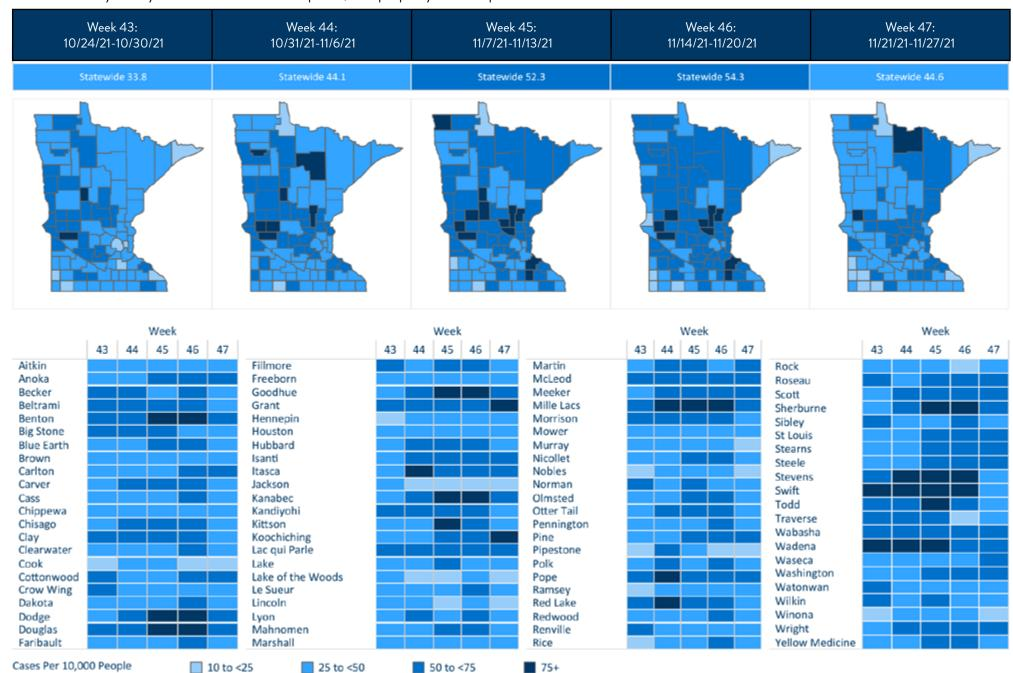
Cumulative number of cases by county of residence per 10,000 people.



County         Cumulative Rate         County         Cumulative Rate           Arikin         1,466         Martin         1,999           Anoka         1,924         McLeod         2,085           Becker         1,901         Meeker         1,941           Beltrami         1,8189         Mille Lacs         2,150           Benton         2,382         Morrison         2,097           Big Stone         1,936         Mower         1,906           Bue Earth         1,802         Murray         1,859           Brown         1,920         Nicollet         1,606           Carlton         1,607         Nobles         2,439           Carrer         1,738         Norman         1,624           Caryer         1,738         Norman         1,624           Chispewa         1,886         Otter Tail         1,745           Chisago         1,888         Pennington         1,827           Chisago         1,888         Pennington         1,832           Clay         1,978         Pine         1,832           Clay         1,978         Pine         1,832           Clay         1,978         Pine		per 10,000 people		
Anoka         1,924         McLeod         2,085           Becker         1,901         Meeker         1,941           Beltrami         1,819         Mille Lacs         2,150           Benton         2,382         Morrison         2,097           Big Stone         1,936         Mover         1,906           Blue Earth         1,802         Murray         1,859           Brown         1,920         Nicollet         1,606           Carlton         1,607         Nobles         2,439           Carver         1,738         Norman         1,624           Cass         1,774         Olmsted         1,527           Chispewa         1,886         Otter Tail         1,745           Chisago         1,883         Pennington         1,827           Chiy         1,978         Pine         1,839           Clay         1,978         Pine         1,839           Clay         1,978         Pine         1,839           Clay         1,978         Pine         1,827           Chiy         1,978         Pine         1,939           Cook         6,06         Polk         1,975	County	Cumulative Rate	County	Cumulative Rate
Becker         1.901         Meeker         1.94           Beltrami         1.819         Mille Lacs         2.150           Benton         2,382         Morrison         2.097           Big Stone         1.936         Mower         1.906           Blue Earth         1.802         Murray         1.859           Brown         1.920         Nicollet         1.606           Carlton         1.607         Nobles         2.439           Carver         1.738         Norman         1.624           Cass         1.774         Olmsted         1.527           Chisge         1.883         Norman         1.827           Chisge         1.883         Pennington         1.827           Chisage         1.883         Pennington         1.827           Clay         1.978         Pine         1.839           Clay         1.978         Pine         1.839           Clay         1.978         Pine         1.839           Clay         1.966         Polk         1.951           Coto         6.06         Polk         1.952           Coto         6.06         Polk         1.952	Aitkin	1,466	Martin	1,999
Beltrami         1,819         Mille Lacs         2,150           Benton         2,382         Morrison         2,097           Big Stone         1,936         Mower         1,906           Blue Earth         1,802         Murray         1,859           Brown         1,920         Nicollet         1,606           Carton         1,607         Nobles         2,439           Carver         1,738         Norman         1,624           Cass         1,774         Olmsted         1,527           Chippewa         1,886         Otter Tail         1,745           Chisago         1,888         Pennington         1,832           Clay         1,978         Pine         1,832           Clay         1,978         Pine         1,839           Clow         606         Polk         1,951           Cook         606         Polk         1,951           Cottonwood         2,091         Pope         1,932           Crow Wing         1,815         Ramsey         1,426           Dadge         1,834         Redwood         1,866           Douglas         2,191         Revilled         1,872 <td>Anoka</td> <td>1,924</td> <td>McLeod</td> <td>2,085</td>	Anoka	1,924	McLeod	2,085
Benton         2,382         Morrison         2,097           Big Stone         1,936         Mower         1,906           Blue Earth         1,802         Murray         1,859           Brown         1,920         Nicollet         1,606           Carton         1,607         Nobles         2,439           Carver         1,738         Norman         1,624           Cass         1,774         Olmsted         1,527           Chippewa         1,886         Otter Tail         1,745           Chisago         1,883         Pennington         1,827           Chisago         1,883         Pipestone         1,839           Clearwater         1,988         Pipe (1,33)           Cook         606         Polk         1,951           Cook         606         Polk         1,951           Cottonwood         2,091         Pope         1,932           Crow Wing         1,815         Ramsey         1,426           Dakota         1,687         Red Lake         1,799           Dodge         1,834         Redwood         1,886           Douglas         2,191         Reviile         1,822	Becker	1,901	Meeker	1,941
Big Stone         1,936         Mower         1,906           Blue Earth         1,802         Murray         1,859           Brown         1,920         Nicollet         1,606           Carlton         1,607         Nobles         2,439           Carver         1,738         Norman         1,624           Cass         1,774         Olmsted         1,527           Chippewa         1,886         Otter Tail         1,745           Chisago         1,883         Pennington         1,827           Clay         1,978         Pine         1,839           Clearwater         1,843         Pripestone         1,684           Cook         606         Polk         1,951           Cottonwood         2,091         Pope         1,932           Crow Wing         1,815         Ramsey         1,426           Dakota         1,687         Red Lake         1,799           Dodge         1,834         Redwood         1,881           Faribault         1,926         Rice         1,807           Fillmore         1,519         Rock         1,910           Freeborn         1,939         Roseau         2,118	Beltrami	1,819	Mille Lacs	2,150
Blue Earth         1,802         Murray         1,859           Brown         1,920         Nicollet         1,606           Carlton         1,607         Nobles         2,439           Carver         1,738         Norman         1,624           Cass         1,774         Olmsted         1,527           Chippewa         1,886         Otter Tail         1,745           Chiago         1,883         Pennington         1,827           Chiago         1,883         Pennington         1,827           Clay         1,978         Pine         1,839           Clearwater         1,843         Pipestone         1,684           Cook         606         Polk         1,951           Cottonwood         2,091         Pope         1,932           Crow Wing         1,815         Ramsey         1,426           Dakota         1,687         Red Lake         1,799           Dodge         1,834         Redwood         1,881           Faribault         1,926         Rice         1,807           Fillmore         1,519         Rock         1,910           Freeborn         1,939         Roseau         2,118	Benton	2,382	Morrison	2,097
Brown         1,920         Nicollet         1,606           Carlton         1,607         Nobles         2,439           Carver         1,738         Norman         1,624           Cass         1,774         Olmsted         1,527           Chippewa         1,886         Otter Tail         1,745           Chisago         1,883         Pennington         1,827           Clay         1,978         Pine         1,839           Clay         1,978         Pine         1,839           Clay         1,978         Pipe 1         1,839           Clay         1,978         Pipe 1         1,839           Clay         1,978         Pipe 1         1,839           Clay         1,968         Pipe 1         1,839           Clay         1,968         Pipe 1         1,839           Clay         1,968         Pipe 1         1,939           Cook         606         Polk         1,951           Cottonwood         2,091         Red Lake         1,799           Dodge         1,834         Red Lake         1,799           Dodge         1,834         Redwood         1,886	Big Stone	1,936	Mower	1,906
Carlton         1,607         Nobles         2,439           Carver         1,738         Norman         1,624           Cass         1,774         Olmsted         1,527           Chippewa         1,886         Otter Tail         1,745           Chisago         1,883         Pennington         1,827           Clay         1,978         Pine         1,839           Clay         1,981         Rasson         1,932           Cottonwood         2,091         Repsetone         1,932           Crow Wing         1,815         Ramsey         1,426           Dakota         1,826         Red Lake         1,799           Dodge         1,834         Redwood         1,886	Blue Earth	1,802	Murray	1,859
Carver         1,738         Norman         1,624           Cass         1,774         Olmsted         1,527           Chippewa         1,886         Otter Tail         1,745           Chisago         1,883         Pennington         1,827           Clay         1,978         Pine         1,839           Clearwater         1,843         Pipestone         1,684           Cook         606         Polk         1,951           Cottonwood         2,091         Pope         1,932           Crow Wing         1,815         Ramsey         1,426           Dakota         1,687         Red Lake         1,799           Dodge         1,834         Redwood         1,886           Douglas         2,191         Renville         1,872           Faribault         1,926         Rice         1,807           Fillmore         1,519         Rock         1,910           Freeborn         1,939         Roseau         2,118           Goodhue         1,843         Scott         1,890           Grant         1,768         Sherburne         2,112           Hennepin         1,504         Sibley         1,780 </td <td>Brown</td> <td>1,920</td> <td>Nicollet</td> <td>1,606</td>	Brown	1,920	Nicollet	1,606
Cass         1,774         Olmsted         1,527           Chippewa         1,886         Otter Tail         1,745           Chiago         1,883         Pennington         1,827           Clay         1,978         Pine         1,839           Clearwater         1,843         Pipestone         1,684           Cook         606         Polk         1,951           Cottonwood         2,091         Pope         1,932           Crow Wing         1,815         Ramsey         1,426           Dakota         1,687         Red Lake         1,799           Dodge         1,834         Redwood         1,886           Douglas         2,191         Renville         1,872           Faribault         1,926         Rice         1,807           Fillmore         1,519         Rock         1,910           Freeborn         1,939         Roseau         2,118           Goodhue         1,843         Scott         1,890           Grant         1,768         Sherburne         2,112           Hennepin         1,504         Sbiley         1,780           Houston         1,520         St. Louis         1,54	Carlton	1,607	Nobles	2,439
Chippewa         1,886         Otter Tail         1,745           Chisago         1,883         Pennington         1,827           Clay         1,978         Pine         1,839           Clearwater         1,843         Pipestone         1,684           Cook         606         Polk         1,951           Cook         606         Polk         1,951           Cottonwood         2,091         Pope         1,932           Crow Wing         1,815         Ramsey         1,426           Dakota         1,687         Red Lake         1,799           Dodge         1,834         Redwood         1,886           Douglas         2,191         Renville         1,872           Faribault         1,926         Rice         1,807           Fillmore         1,519         Rock         1,910           Freeborn         1,939         Roseau         2,118           Goodhue         1,843         Scott         1,890           Grant         1,768         Sherburne         2,112           Hennepin         1,504         Sibley         1,780           Houston         1,520         St. Louis         1,542 <td>Carver</td> <td>1,738</td> <td>Norman</td> <td>1,624</td>	Carver	1,738	Norman	1,624
Chisago         1,883         Pennington         1,827           Clay         1,978         Pine         1,839           Clearwater         1,843         Pipestone         1,684           Cook         606         Polk         1,951           Cook         2,091         Pope         1,932           Cottonwood         2,091         Pope         1,932           Crow Wing         1,815         Ramsey         1,426           Dakota         1,687         Red Lake         1,799           Dodge         1,834         Redwood         1,886           Douglas         2,191         Renville         1,872           Faribault         1,926         Rice         1,807           Fillmore         1,519         Rock         1,910           Freeborn         1,539         Roseau         2,118           Goodhue         1,843         Scott         1,890           Grant         1,768         Sherburne         2,112           Hennepin         1,504         Sibley         1,780           Houston         1,520         St. Louis         1,542           Hubbard         1,748         Stearns         2,229	Cass	1,774	Olmsted	1,527
Clay         1,978         Pine         1,839           Clearwater         1,843         Pipestone         1,684           Cook         606         Polk         1,951           Cottonwood         2,091         Pope         1,932           Crow Wing         1,815         Ramsey         1,426           Dakota         1,687         Red Lake         1,799           Dodge         1,834         Redwood         1,886           Douglas         2,191         Renville         1,872           Faribault         1,926         Rice         1,807           Fillmore         1,519         Rock         1,910           Freeborn         1,939         Roseau         2,118           Goodhue         1,843         Scott         1,890           Grant         1,768         Sherburne         2,112           Hennepin         1,504         Sibley         1,780           Houston         1,520         St. Louis         1,542           Hubbard         1,748         Steene         1,945           Itasca         1,767         Stevens         1,783           Jackson         1,648         Swift         1,899	Chippewa	1,886	Otter Tail	1,745
Clearwater         1,843         Pipestone         1,684           Cook         606         Polk         1,951           Cottonwood         2,091         Pope         1,932           Crow Wing         1,815         Ramsey         1,426           Dakota         1,687         Red Lake         1,799           Dodge         1,834         Redwood         1,886           Douglas         2,191         Renville         1,872           Faribault         1,926         Rice         1,807           Fillmore         1,519         Rock         1,910           Freeborn         1,939         Roseau         2,118           Goodhue         1,843         Scott         1,890           Grant         1,768         Sherburne         2,112           Hennepin         1,504         Sibley         1,780           Houston         1,520         St. Louis         1,542           Hubbard         1,748         Steens         2,229           Isanti         1,885         Steele         1,945           Itasca         1,767         Stevens         1,783           Jackson         1,648         Swift         1,840 </td <td>Chisago</td> <td>1,883</td> <td>Pennington</td> <td>1,827</td>	Chisago	1,883	Pennington	1,827
Cook         606         Polk         1,951           Cottonwood         2,091         Pope         1,932           Crow Wing         1,815         Ramsey         1,426           Dakota         1,687         Red Lake         1,799           Dodge         1,834         Redwood         1,886           Douglas         2,191         Renville         1,872           Faribault         1,926         Rice         1,807           Fillmore         1,519         Rock         1,910           Freeborn         1,939         Roseau         2,118           Goodhue         1,843         Scott         1,890           Grant         1,768         Sherburne         2,112           Hennepin         1,504         Sibley         1,780           Houston         1,520         St. Louis         1,542           Hubbard         1,748         Stearns         2,229           Isanti         1,885         Steele         1,945           Itasca         1,676         Stevens         1,783           Jackson         1,648         Swift         1,899           Kandiyohi         2,333         Traverse         1,840 <td>Clay</td> <td>1,978</td> <td>Pine</td> <td>1,839</td>	Clay	1,978	Pine	1,839
Cottonwood         2,091         Pope         1,932           Crow Wing         1,815         Ramsey         1,426           Dakota         1,687         Red Lake         1,799           Dodge         1,834         Redwood         1,886           Douglas         2,191         Renville         1,872           Faribault         1,926         Rice         1,807           Fillmore         1,519         Rock         1,910           Freeborn         1,939         Roseau         2,118           Goodhue         1,843         Scott         1,890           Grant         1,768         Sherburne         2,112           Hennepin         1,504         Sibley         1,780           Houston         1,520         St. Louis         1,542           Hubbard         1,748         Stearns         2,229           Isanti         1,885         Steele         1,945           Itasca         1,767         Stevens         1,783           Jackson         1,648         Swift         1,899           Kanabec         1,647         Todd         2,063           Kandiyohi         2,373         Traverse         1,8	Clearwater	1,843	Pipestone	1,684
Crow Wing         1,815         Ramsey         1,426           Dakota         1,687         Red Lake         1,799           Dodge         1,834         Redwood         1,886           Douglas         2,191         Renville         1,872           Faribault         1,926         Rice         1,807           Fillmore         1,519         Rock         1,910           Freeborn         1,939         Roseau         2,118           Goodhue         1,843         Scott         1,890           Grant         1,768         Sherburne         2,112           Hennepin         1,504         Sibley         1,780           Houston         1,520         St. Louis         1,542           Hubbard         1,748         Stearns         2,229           Isanti         1,885         Steele         1,945           Itasca         1,767         Stevens         1,783           Jackson         1,648         Swift         1,899           Kandiyohi         2,373         Traverse         1,840           Kittson         1,808         Wabasha         1,814           Koochiching         1,466         Wadena         <	Cook	606	Polk	1,951
Dakota         1,687         Red Lake         1,799           Dodge         1,834         Redwood         1,886           Douglas         2,191         Renville         1,872           Faribault         1,926         Rice         1,807           Fillmore         1,519         Rock         1,910           Freeborn         1,939         Roseau         2,118           Goodhue         1,843         Scott         1,890           Grant         1,768         Sherburne         2,112           Hennepin         1,504         Sibley         1,780           Houston         1,520         St. Louis         1,542           Hubbard         1,748         Stearns         2,229           Isanti         1,885         Steele         1,945           Itasca         1,767         Stevens         1,783           Jackson         1,648         Swift         1,899           Kanabec         1,647         Todd         2,063           Kandiyohi         2,373         Traverse         1,840           Kittson         1,808         Wabasha         1,814           Koochiching         1,466         Wadena         2	Cottonwood	2,091	Pope	1,932
Dodge         1,834         Redwood         1,886           Douglas         2,191         Renville         1,872           Faribault         1,926         Rice         1,807           Fillmore         1,519         Rock         1,910           Freeborn         1,939         Roseau         2,118           Goodhue         1,843         Scott         1,890           Grant         1,768         Sherburne         2,112           Hennepin         1,504         Sibley         1,780           Houston         1,520         St. Louis         1,542           Hubbard         1,748         Stearns         2,229           Isanti         1,885         Steele         1,945           Itasca         1,767         Stevens         1,783           Jackson         1,648         Swift         1,899           Kanabec         1,647         Todd         2,063           Kandiyohi         2,373         Traverse         1,840           Kittson         1,808         Wabasha         1,814           Koochiching         1,466         Wadena         2,277           Lac qui Parle         1,865         Waseca	Crow Wing	1,815	Ramsey	1,426
Douglas         2,191         Renville         1,872           Faribault         1,926         Rice         1,807           Fillmore         1,519         Rock         1,910           Freeborn         1,939         Roseau         2,118           Goodhue         1,843         Scott         1,890           Grant         1,768         Sherburne         2,112           Hennepin         1,504         Sibley         1,780           Houston         1,520         St. Louis         1,542           Hubbard         1,748         Stearns         2,229           Isanti         1,885         Steele         1,945           Itasca         1,767         Stevens         1,783           Jackson         1,648         Swift         1,899           Kanabec         1,647         Todd         2,063           Kandiyohi         2,373         Traverse         1,840           Kittson         1,808         Wabasha         1,814           Koochiching         1,466         Wadena         2,277           Lac qui Parle         1,865         Waseca         2,147           Lake         1,291         Washington	Dakota	1,687	Red Lake	1,799
Faribault         1,926         Rice         1,807           Fillmore         1,519         Rock         1,910           Freeborn         1,939         Roseau         2,118           Goodhue         1,843         Scott         1,890           Grant         1,768         Sherburne         2,112           Hennepin         1,504         Sibley         1,780           Houston         1,520         St. Louis         1,542           Hubbard         1,748         Stearns         2,229           Isanti         1,885         Steele         1,945           Itasca         1,767         Stevens         1,783           Jackson         1,648         Swift         1,899           Kanabec         1,647         Todd         2,063           Kandiyohi         2,373         Traverse         1,840           Kittson         1,808         Wabasha         1,814           Koochiching         1,466         Wadena         2,277           Lac qui Parle         1,865         Waseca         2,147           Lake         1,291         Washington         1,679           Lake of the Woods         1,418         Watonwan </td <td>Dodge</td> <td>1,834</td> <td>Redwood</td> <td>1,886</td>	Dodge	1,834	Redwood	1,886
Fillmore         1,519         Rock         1,910           Freeborn         1,939         Roseau         2,118           Goodhue         1,843         Scott         1,890           Grant         1,768         Sherburne         2,112           Hennepin         1,504         Sibley         1,780           Houston         1,520         St. Louis         1,542           Hubbard         1,748         Stearns         2,229           Isanti         1,885         Steele         1,945           Itasca         1,767         Stevens         1,783           Jackson         1,648         Swift         1,899           Kanabec         1,647         Todd         2,063           Kandiyohi         2,373         Traverse         1,840           Kittson         1,808         Wabaha         1,814           Koochiching         1,466         Wadena         2,277           Lac qui Parle         1,865         Waseca         2,147           Lake         1,291         Washington         1,679           Lake of the Woods         1,418         Watonwan         1,874           Le Sueur         1,717         Wilkin </td <td>Douglas</td> <td>2,191</td> <td>Renville</td> <td>1,872</td>	Douglas	2,191	Renville	1,872
Freeborn         1,939         Roseau         2,118           Goodhue         1,843         Scott         1,890           Grant         1,768         Sherburne         2,112           Hennepin         1,504         Sibley         1,780           Houston         1,520         St. Louis         1,542           Hubbard         1,748         Stearns         2,229           Isanti         1,885         Steele         1,945           Itasca         1,767         Stevens         1,783           Jackson         1,648         Swift         1,899           Kanabec         1,647         Todd         2,063           Kandiyohi         2,373         Traverse         1,840           Kittson         1,808         Wabasha         1,814           Koochiching         1,466         Wadena         2,277           Lac qui Parle         1,865         Waseca         2,147           Lake         1,291         Washington         1,679           Lake of the Woods         1,418         Watonwan         1,874           Le Sueur         1,717         Wilkin         1,955           Lincoln         1,603         Winona	Faribault	1,926	Rice	1,807
Goodhue         1,843         Scott         1,890           Grant         1,768         Sherburne         2,112           Hennepin         1,504         Sibley         1,780           Houston         1,520         St. Louis         1,542           Hubbard         1,748         Stearns         2,229           Isanti         1,885         Steele         1,945           Itasca         1,767         Stevens         1,783           Jackson         1,648         Swift         1,899           Kanabec         1,647         Todd         2,063           Kandiyohi         2,373         Traverse         1,840           Kittson         1,808         Wabasha         1,814           Koochiching         1,466         Wadena         2,277           Lac qui Parle         1,865         Waseca         2,147           Lake         1,291         Washington         1,679           Lake of the Woods         1,418         Watonwan         1,874           Le Sueur         1,717         Wilkin         1,955           Lincoln         1,603         Winona         1,438           Lyon         2,094         Wright <td>Fillmore</td> <td>1,519</td> <td>Rock</td> <td>1,910</td>	Fillmore	1,519	Rock	1,910
Grant         1,768         Sherburne         2,112           Hennepin         1,504         Sibley         1,780           Houston         1,520         St. Louis         1,542           Hubbard         1,748         Stearns         2,229           Isanti         1,885         Steele         1,945           Itasca         1,767         Stevens         1,783           Jackson         1,648         Swift         1,899           Kanabec         1,647         Todd         2,063           Kandiyohi         2,373         Traverse         1,840           Kittson         1,808         Wabasha         1,814           Koochiching         1,466         Wadena         2,277           Lac qui Parle         1,865         Waseca         2,147           Lake         1,291         Washington         1,679           Lake of the Woods         1,418         Watonwan         1,874           Le Sueur         1,717         Wilkin         1,955           Lincoln         1,603         Winona         1,438           Lyon         2,094         Wright         2,035           Mahnomen         2,000         Yellow M	Freeborn	1,939	Roseau	2,118
Hennepin         1,504         Sibley         1,780           Houston         1,520         St. Louis         1,542           Hubbard         1,748         Stearns         2,229           Isanti         1,885         Steele         1,945           Itasca         1,767         Stevens         1,783           Jackson         1,648         Swift         1,899           Kanabec         1,647         Todd         2,063           Kandiyohi         2,373         Traverse         1,840           Kittson         1,808         Wabasha         1,814           Koochiching         1,466         Wadena         2,277           Lac qui Parle         1,865         Waseca         2,147           Lake         1,291         Washington         1,679           Lake of the Woods         1,418         Watonwan         1,874           Le Sueur         1,717         Wilkin         1,955           Lincoln         1,603         Winona         1,438           Lyon         2,094         Wright         2,035           Mahnomen         2,000         Yellow Medicine         1,959	Goodhue	1,843	Scott	1,890
Houston         1,520         St. Louis         1,542           Hubbard         1,748         Stearns         2,229           Isanti         1,885         Steele         1,945           Itasca         1,767         Stevens         1,783           Jackson         1,648         Swift         1,899           Kanabec         1,647         Todd         2,063           Kandiyohi         2,373         Traverse         1,840           Kittson         1,808         Wabasha         1,814           Koochiching         1,466         Wadena         2,277           Lac qui Parle         1,865         Waseca         2,147           Lake         1,291         Washington         1,679           Lake of the Woods         1,418         Watonwan         1,874           Le Sueur         1,717         Wilkin         1,955           Lincoln         1,603         Winona         1,438           Lyon         2,094         Wright         2,035           Mahnomen         2,000         Yellow Medicine         1,959	Grant	1,768	Sherburne	2,112
Hubbard         1,748         Stearns         2,229           Isanti         1,885         Steele         1,945           Itasca         1,767         Stevens         1,783           Jackson         1,648         Swift         1,899           Kanabec         1,647         Todd         2,063           Kandiyohi         2,373         Traverse         1,840           Kittson         1,808         Wabasha         1,814           Koochiching         1,466         Wadena         2,277           Lac qui Parle         1,865         Waseca         2,147           Lake         1,291         Washington         1,679           Lake of the Woods         1,418         Watonwan         1,874           Le Sueur         1,717         Wilkin         1,955           Lincoln         1,603         Winona         1,438           Lyon         2,094         Wright         2,035           Mahnomen         2,000         Yellow Medicine         1,959	Hennepin	1,504	Sibley	1,780
Isanti         1,885         Steele         1,945           Itasca         1,767         Stevens         1,783           Jackson         1,648         Swift         1,899           Kanabec         1,647         Todd         2,063           Kandiyohi         2,373         Traverse         1,840           Kittson         1,808         Wabasha         1,814           Koochiching         1,466         Wadena         2,277           Lac qui Parle         1,865         Waseca         2,147           Lake         1,291         Washington         1,679           Lake of the Woods         1,418         Watonwan         1,874           Le Sueur         1,717         Wilkin         1,955           Lincoln         1,603         Winona         1,438           Lyon         2,094         Wright         2,035           Mahnomen         2,000         Yellow Medicine         1,959	Houston	1,520	St. Louis	1,542
Itasca         1,767         Stevens         1,783           Jackson         1,648         Swift         1,899           Kanabec         1,647         Todd         2,063           Kandiyohi         2,373         Traverse         1,840           Kittson         1,808         Wabasha         1,814           Koochiching         1,466         Wadena         2,277           Lac qui Parle         1,865         Waseca         2,147           Lake         1,291         Washington         1,679           Lake of the Woods         1,418         Watonwan         1,874           Le Sueur         1,717         Wilkin         1,955           Lincoln         1,603         Winona         1,438           Lyon         2,094         Wright         2,035           Mahnomen         2,000         Yellow Medicine         1,959           Marshall         1,673	Hubbard	1,748	Stearns	2,229
Jackson         1,648         Swift         1,899           Kanabec         1,647         Todd         2,063           Kandiyohi         2,373         Traverse         1,840           Kittson         1,808         Wabasha         1,814           Koochiching         1,466         Wadena         2,277           Lac qui Parle         1,865         Waseca         2,147           Lake         1,291         Washington         1,679           Lake of the Woods         1,418         Watonwan         1,874           Le Sueur         1,717         Wilkin         1,955           Lincoln         1,603         Winona         1,438           Lyon         2,094         Wright         2,035           Mahnomen         2,000         Yellow Medicine         1,959           Marshall         1,673	Isanti	1,885	Steele	1,945
Kanabec         1,647         Todd         2,063           Kandiyohi         2,373         Traverse         1,840           Kittson         1,808         Wabasha         1,814           Koochiching         1,466         Wadena         2,277           Lac qui Parle         1,865         Waseca         2,147           Lake         1,291         Washington         1,679           Lake of the Woods         1,418         Watonwan         1,874           Le Sueur         1,717         Wilkin         1,955           Lincoln         1,603         Winona         1,438           Lyon         2,094         Wright         2,035           Mahnomen         2,000         Yellow Medicine         1,959           Marshall         1,673	Itasca	1,767	Stevens	1,783
Kandiyohi         2,373         Traverse         1,840           Kittson         1,808         Wabasha         1,814           Koochiching         1,466         Wadena         2,277           Lac qui Parle         1,865         Waseca         2,147           Lake         1,291         Washington         1,679           Lake of the Woods         1,418         Watonwan         1,874           Le Sueur         1,717         Wilkin         1,955           Lincoln         1,603         Winona         1,438           Lyon         2,094         Wright         2,035           Mahnomen         2,000         Yellow Medicine         1,959           Marshall         1,673	Jackson	1,648	Swift	1,899
Kittson         1,808         Wabasha         1,814           Koochiching         1,466         Wadena         2,277           Lac qui Parle         1,865         Waseca         2,147           Lake         1,291         Washington         1,679           Lake of the Woods         1,418         Watonwan         1,874           Le Sueur         1,717         Wilkin         1,955           Lincoln         1,603         Winona         1,438           Lyon         2,094         Wright         2,035           Mahnomen         2,000         Yellow Medicine         1,959           Marshall         1,673	Kanabec	1,647	Todd	2,063
Koochiching         1,466         Wadena         2,277           Lac qui Parle         1,865         Waseca         2,147           Lake         1,291         Washington         1,679           Lake of the Woods         1,418         Watonwan         1,874           Le Sueur         1,717         Wilkin         1,955           Lincoln         1,603         Winona         1,438           Lyon         2,094         Wright         2,035           Mahnomen         2,000         Yellow Medicine         1,959           Marshall         1,673	Kandiyohi	2,373	Traverse	1,840
Lac qui Parle         1,865         Waseca         2,147           Lake         1,291         Washington         1,679           Lake of the Woods         1,418         Watonwan         1,874           Le Sueur         1,717         Wilkin         1,955           Lincoln         1,603         Winona         1,438           Lyon         2,094         Wright         2,035           Mahnomen         2,000         Yellow Medicine         1,959           Marshall         1,673	Kittson	1,808	Wabasha	1,814
Lake         1,291         Washington         1,679           Lake of the Woods         1,418         Watonwan         1,874           Le Sueur         1,717         Wilkin         1,955           Lincoln         1,603         Winona         1,438           Lyon         2,094         Wright         2,035           Mahnomen         2,000         Yellow Medicine         1,959           Marshall         1,673	Koochiching	1,466	Wadena	2,277
Lake of the Woods         1,418         Watonwan         1,874           Le Sueur         1,717         Wilkin         1,955           Lincoln         1,603         Winona         1,438           Lyon         2,094         Wright         2,035           Mahnomen         2,000         Yellow Medicine         1,959           Marshall         1,673	Lac qui Parle	1,865	Waseca	2,147
Le Sueur       1,717       Wilkin       1,955         Lincoln       1,603       Winona       1,438         Lyon       2,094       Wright       2,035         Mahnomen       2,000       Yellow Medicine       1,959         Marshall       1,673	Lake	1,291	Washington	1,679
Lincoln         1,603         Winona         1,438           Lyon         2,094         Wright         2,035           Mahnomen         2,000         Yellow Medicine         1,959           Marshall         1,673	Lake of the Woods	1,418	Watonwan	1,874
Lyon         2,094         Wright         2,035           Mahnomen         2,000         Yellow Medicine         1,959           Marshall         1,673	Le Sueur	1,717	Wilkin	1,955
Mahnomen         2,000         Yellow Medicine         1,959           Marshall         1,673         —	Lincoln	1,603	Winona	1,438
Marshall 1,673	Lyon	2,094	Wright	2,035
· • • • • • • • • • • • • • • • • • • •	Mahnomen	2,000	Yellow Medicine	1,959
		ļ.		

## Weekly Case Rate by County of Residence

Number of cases by county of residence in Minnesota per 10,000 people by week of specimen collection.



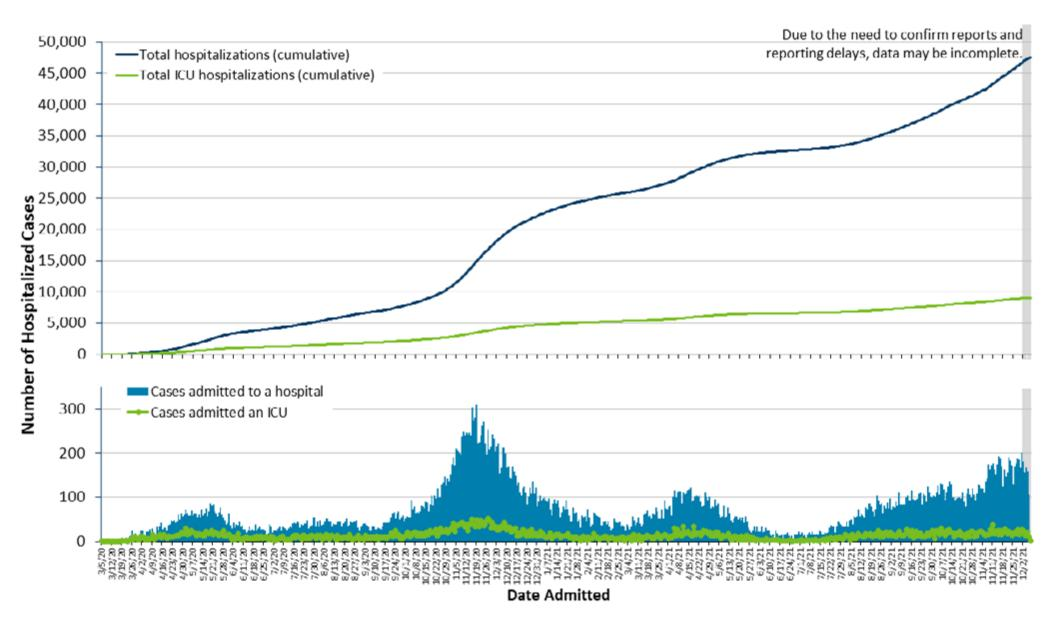
Downloadable CSV file of current data for these maps is provided at: Minnesota COVID-19 Weekly Report (https://www.health.state.mn.us/diseases/coronavirus/stats/index.html)

## Hospitalizations, ICU Hospitalizations

47,746
Total Hospitalizations
(cumulative)

9,421
Total ICU Hospitalizations
(cumulative)

Hospitalization data show how many people required admission to a hospital and ICU. Admissions include all Minnesota cases regardless of location of hospitalization. Cases in residents of other states hospitalized in Minnesota are not included.

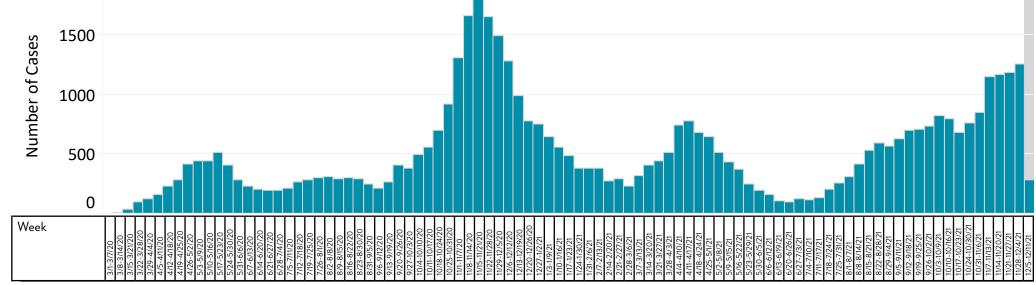


<sup>■</sup> Tables of current data: Minnesota Situation Update for Coronavirus Disease 2019 (COVID-19) (https://www.health.state.mn.us/diseases/coronavirus/situation.html)

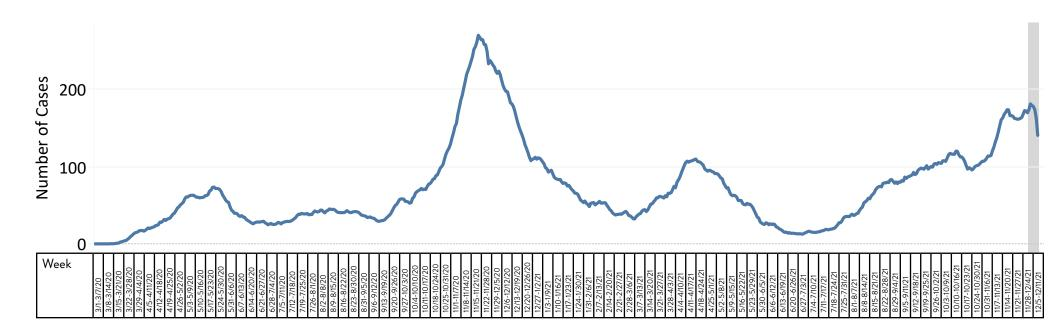
## Hospitalizations by Week, 7-Day Average

Cases by week of initial hospitalization, and 7-day moving average of new hospitalizations.





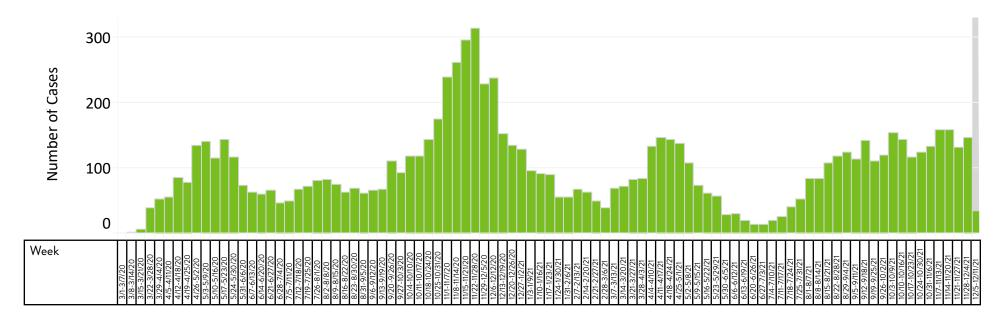
#### Seven Day Moving Average of New Hospitalizations



## ICU Hospitalizations by Week, 7-Day Average

Cases by week of ICU hospital admission, and 7-day moving average of new ICU hospitalizations.

#### New ICU Hospitalizations by Week of First ICU Hospital Admission



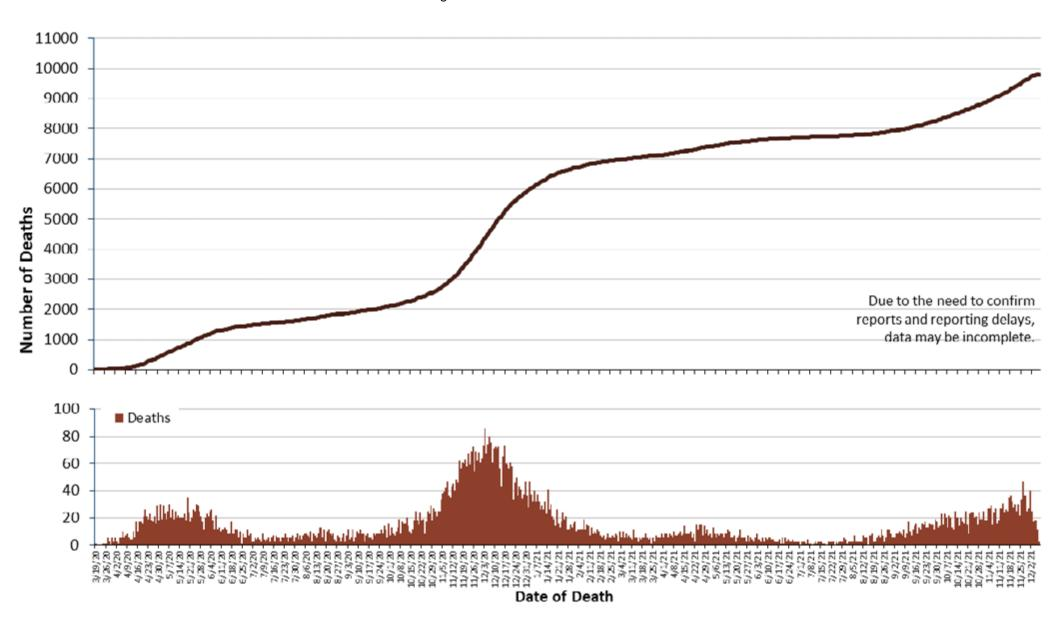
#### Seven Day Moving Average of New ICU Hospitalizations



#### **COVID-19 Deaths**



Total deaths (also known as total deaths with laboratory testing) are deaths due to COVID-19 with a positive PCR test (confirmed case) or antigen test (probable case) for SARS-CoV-2, and either COVID-19 is listed on the death certificate or clinical history/autopsy findings that provide evidence that the death is related to COVID-19 without an alternative cause (i.e. drowning, homicide, trauma, etc.).

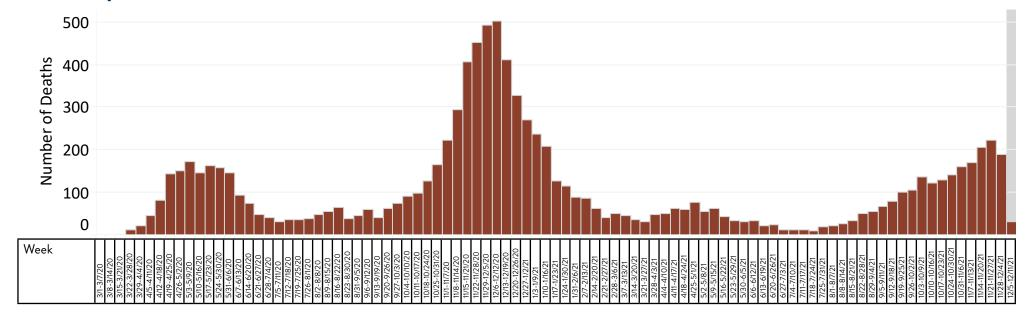


■ Tables of current data and more information about total deaths (also known as total deaths with laboratory testing) and non-laboratory-confirmed deaths: Minnesota Situation Update for Coronavirus Disease 2019 (COVID-19) (https://www.health.state.mn.us/diseases/coronavirus/situation.html)

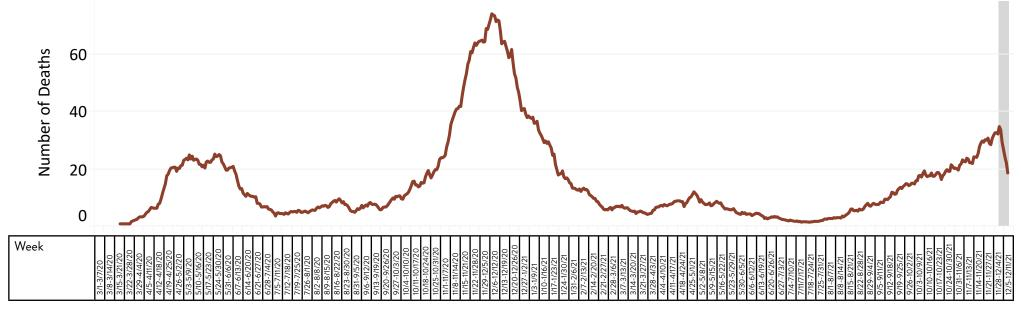
## Deaths by Week, 7-Day Average

Cases by week of death, and 7-day moving average of deaths.

#### Deaths by Week of Death

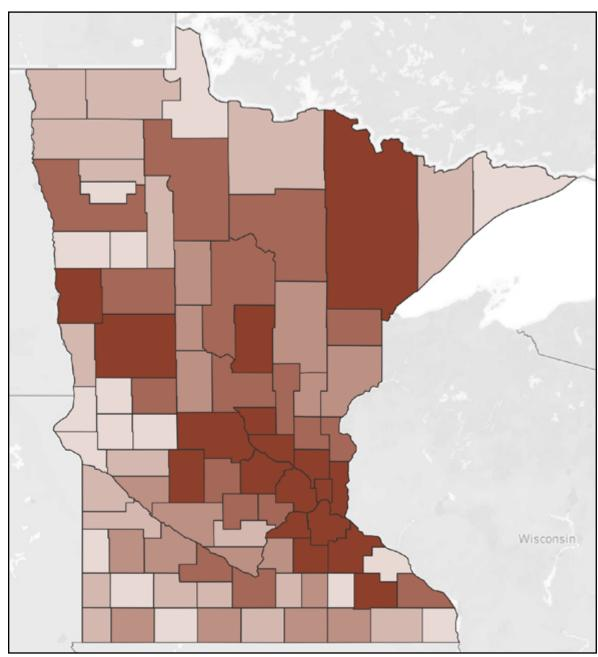






## Deaths by County of Residence

Cumulative number of deaths by county of residence.

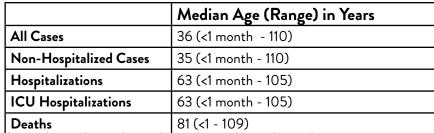


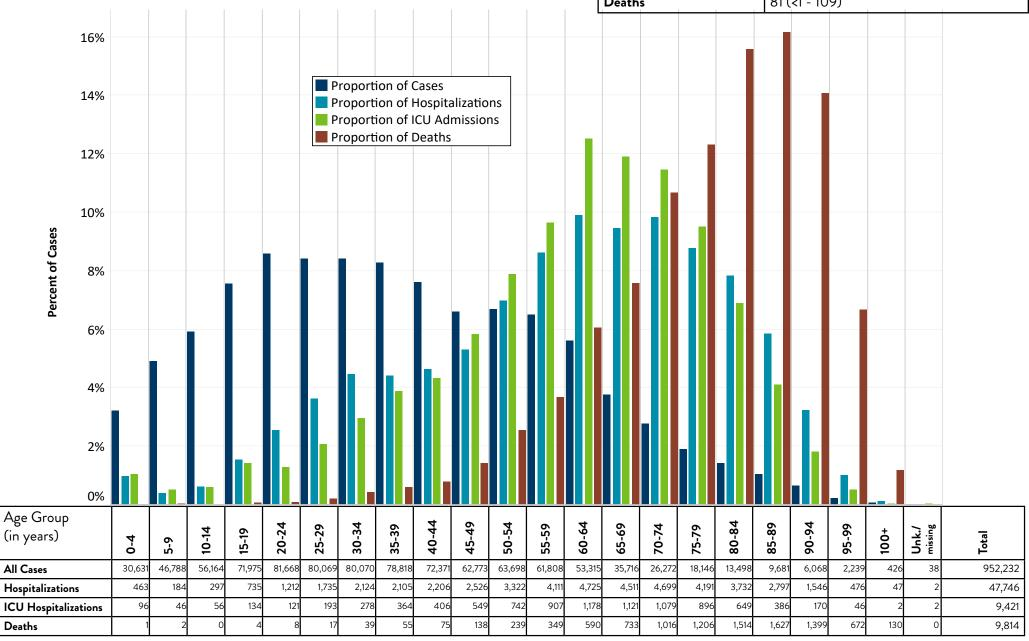
■ Up to date data for this chart is provided in the Minnesota Situation Update for Coronavirus Disease 2019 (COVID-19) (https://www.health.state.mn.us/diseases/coronavirus/situation.html)

Total Deaths (cumulative)					
County	Deaths	County	Deaths		
Aitkin	53	Martin	46		
Anoka	611	McLeod	84		
Becker	75	Meeker	61		
Beltrami	103	Mille Lacs	84		
Benton	132	Morrison	82		
Big Stone	6	Mower	50		
Blue Earth	72	Murray	11		
Brown	62	Nicollet	61		
Carlton	78	Nobles	54		
Carver	75	Norman	10		
Cass	57	Olmsted	132		
Chippewa	43	Otter Tail	133		
Chisago	83	Pennington	30		
Clay	111	Pine	44		
Clearwater	22	Pipestone	30		
Cook	1	Polk	89		
Cottonwood	33	Pope	10		
Crow Wing	127	Ramsey	1,065		
Dakota	603	Red Lake	11		
Dodge	12	Redwood	46		
Douglas	101	Renville	51		
Faribault	36	Rice	145		
Fillmore	15	Rock	31		
Freeborn	49	Roseau	32		
Goodhue	101	Scott	192		
Grant	11	Sherburne	132		
Hennepin	2,077	Sibley	19		
Houston	17	St. Louis	428		
Hubbard	49	St. Louis Stearns	295		
Isanti	87	Steele	37		
Itasca	102	Stevens	11		
Jackson	16	Swift	24		
Kanabec	40	Todd	45		
	112				
Kandiyohi		Traverse	6		
Kittson	23	Wabasha	10		
Koochiching	26	Wadena	41		
Lac qui Parle	26	Waseca	34		
Lake	25	Washington	375		
Lake of the Woods	5	Watonwan	21		
Le Sueur	36	Wilkin	16		
Lincoln	5	Winona	58		
Lyon	63	Wright	235		
Mahnomen	15	Yellow Medicine	25		
Marshall	v unless specific	Unknown/missing	Page 21		

## Demographics: Age

Age groups, median age, and range for cases.

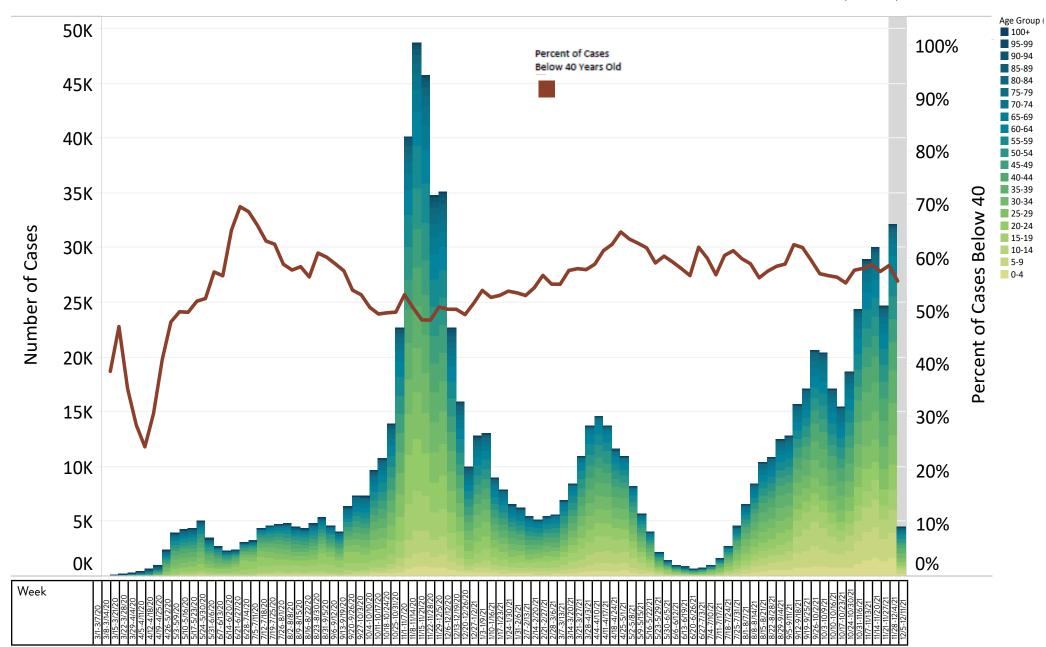




## Cases by Age Group and Specimen Collection Date

Cases by age group by date of specimen collection in Minnesota.

Due to the need to confirm reports and reporting delays, data may be incomplete

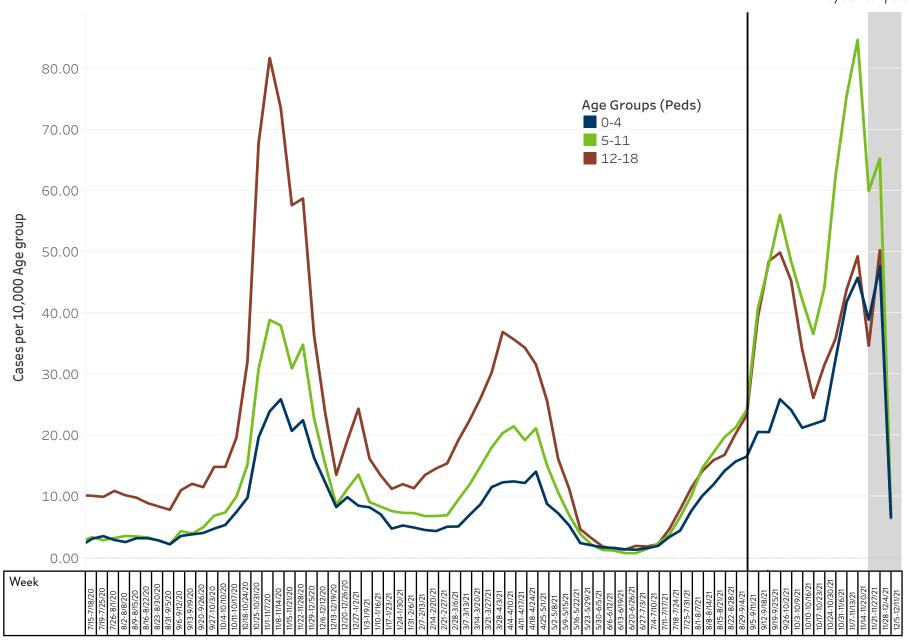


Downloadable CSV file of current data for this graph is provided at: Minnesota COVID-19 Weekly Report (https://www.health.state.mn.us/diseases/coronavirus/stats/index.html)

## Case Rate in Children by Specimen Collection Date

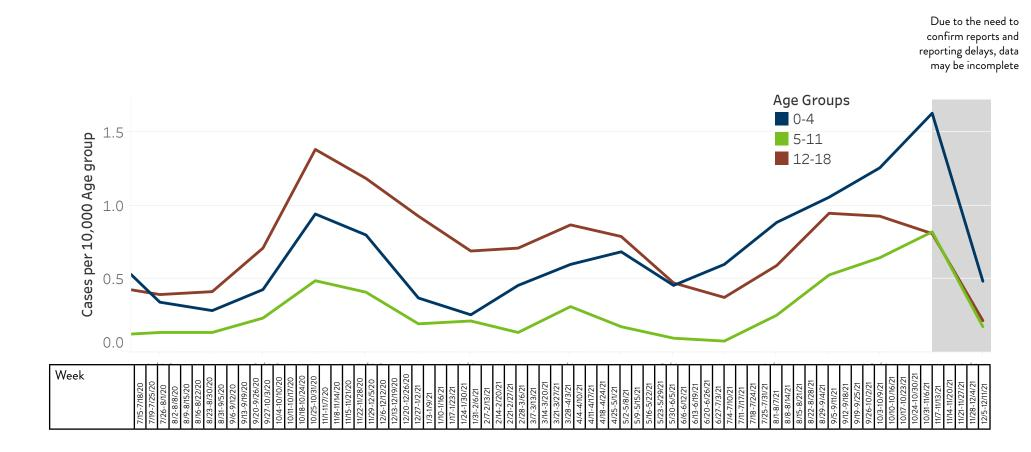
Cases by age group for children in Minnesota (cases 18 years of age and under) per 10,000 people by date of specimen collection.

Due to the need to confirm reports and reporting delays, data may be incomplete



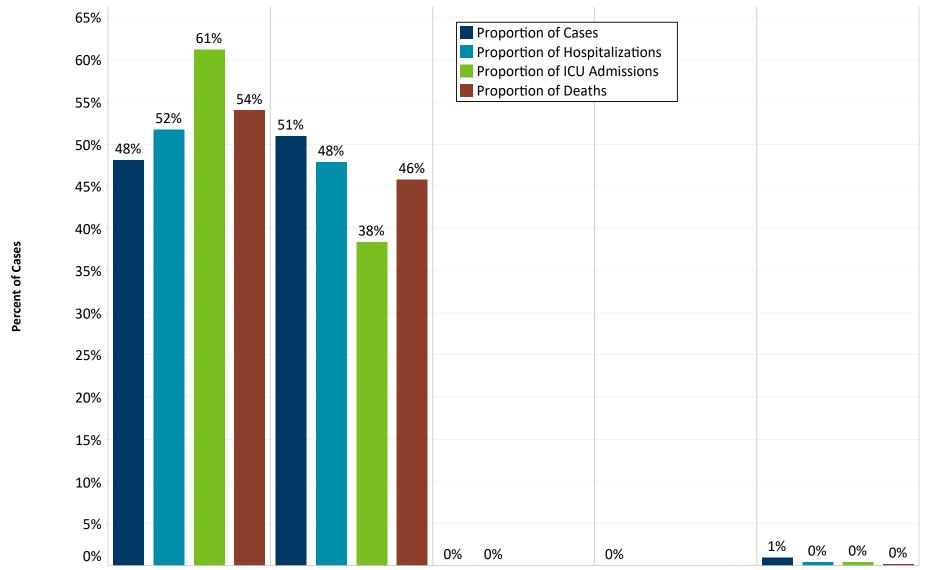
## Hospitalization Rate in Children by Specimen Collection Date

Hospitalizations by age group for children in Minnesota (cases 18 years of age and under) per 10,000 people by date of specimen collection.



## Demographics: Gender

Gender is collected during case interview and is self-reported.

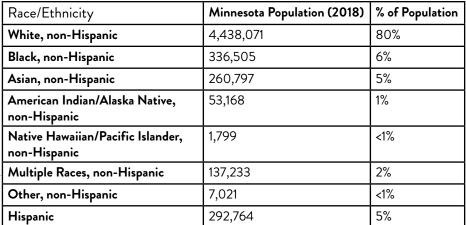


Gender	Male	Female	Other	Unk./missing	Total
All Cases	458,014	485,072	129	9,017	952,232
Hospitalizations	24,672	22,848	1	225	47,746
ICU Hospitalizations	5,767	3,617	0	37	9,421
Deaths	5,283	4,501	0	30	9,814

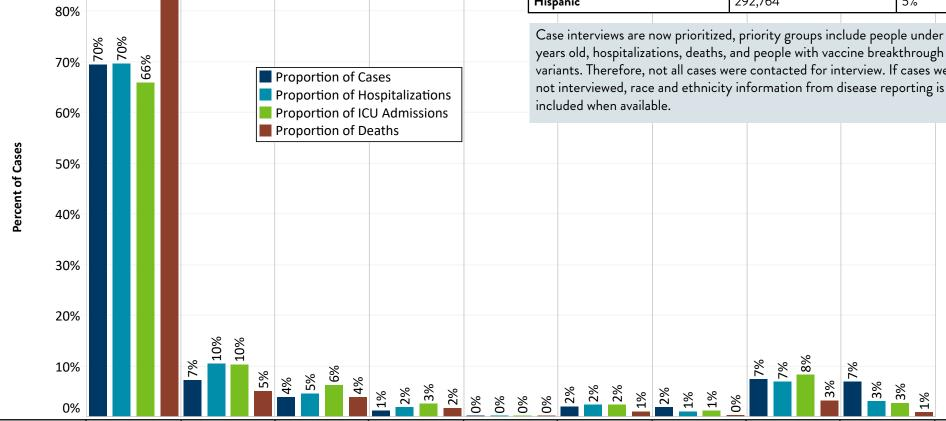
## Demographics: Race & Ethnicity

Race and ethnicity is reported during case interview. Individuals who report more than one race are categorized into the multiple race category.

90%



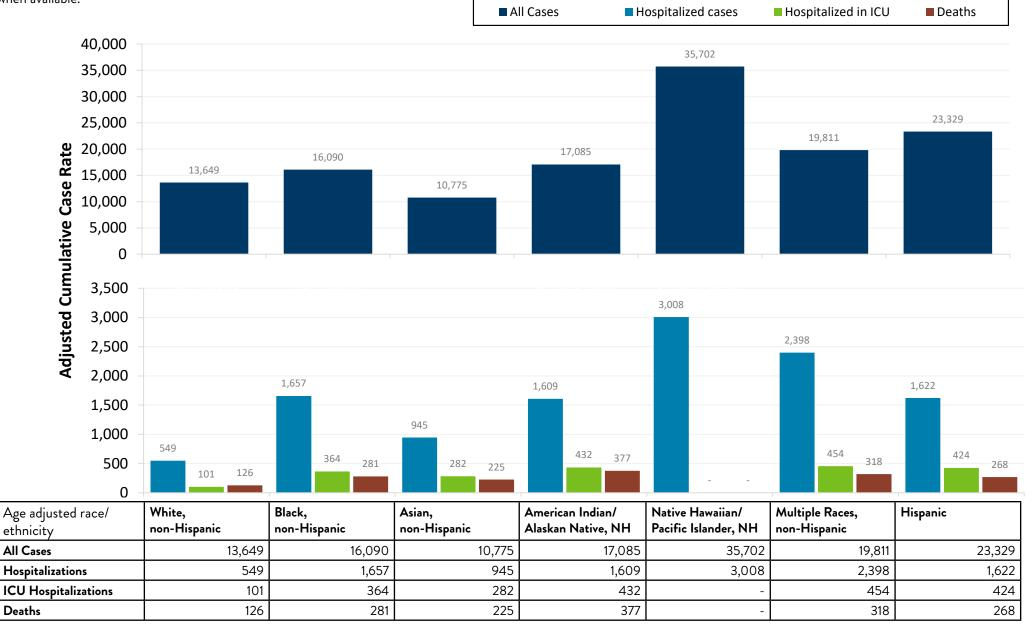
Case interviews are now prioritized, priority groups include people under 18 years old, hospitalizations, deaths, and people with vaccine breakthrough or variants. Therefore, not all cases were contacted for interview. If cases were



Race/ethnicity	White,	Black,	Asian,	Amer. Indian/	Native HI/	Multiple Races,	Other,	Hispanic	Unknown/	Total
,	non-Hispanic	non-Hispanic	non-Hispanic	AK Native, NH	Pacific Isl., NH	non-Hispanic	non-Hispanic		missing	
All Cases	662,108	68,624	36,311	11,626	1,167	18,915	17,307	69,830	66,344	952,232
Hospitalizations	33,217	4,950	2,172	901	73	1,164	501	3,286	1,482	47,746
ICU Hospitalizations	6,213	974	593	245	15	229	108	783	261	9,421
Deaths	8,298	474	362	162	11	99	30	297	81	9,814

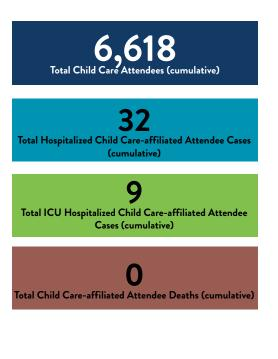
## Age-Adjusted Race & Ethnicity Rates

Age-adjusted rates allow us to compare rates for racial and ethnic groups that have very different age distributions in Minnesota; they essentially allow us to look at what the rates would be if the underlying population age distribution was the same for all races. Rates have been suppressed when total cases are less than 25. Cumulative case rate is the number of cases by race or ethnicity per 100,000 people in Minnesota. Case interviews are now prioritized, priority groups include people under 18 years old, hospitalizations, deaths, and people with vaccine breakthrough or variants. Therefore, not all cases were contacted for interview. If cases were not interviewed, race and ethnicity information from disease reporting is included when available.



## Potential Exposure in Child Care Settings

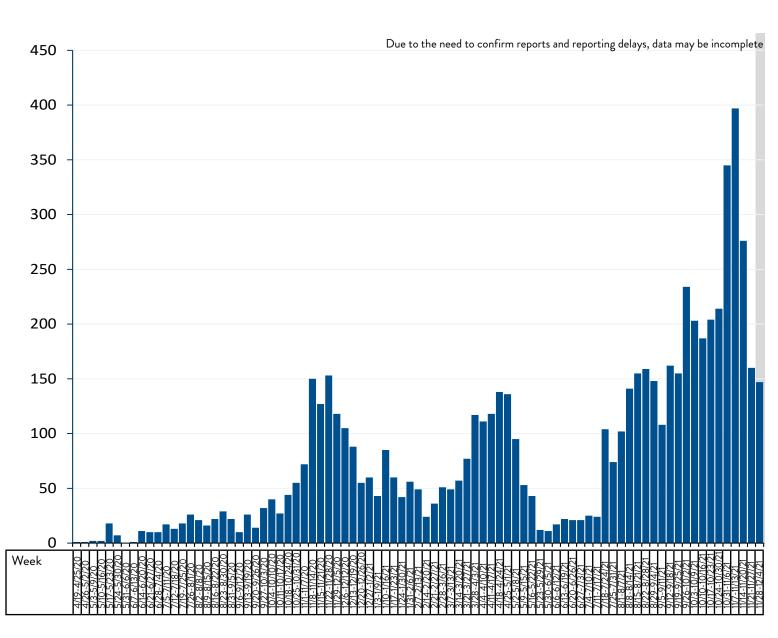
Cases of COVID-19 among children who attended child care with potential exposure in child care settings by specimen collection date. Data also include hospitalizations, ICU hospitalizations, and deaths of attendees and staff associated with a childcare program. All adult cases are not routinely interviewed. Child care programs included: licensed child care centers, certified centers, summer day camps, and school-age care during peacetime emergency. Does not include in-home child cares. Cases by week are by specimen collection date.





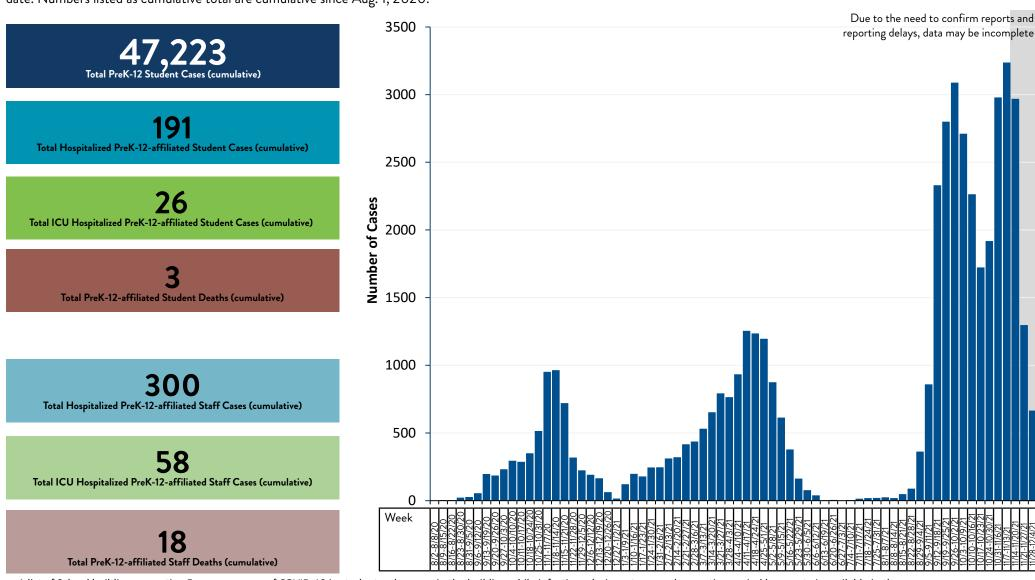
7
Total ICU Hospitalized Child Care-affiliated Staff Cases
(cumulative)

Total Child Care-affiliated Staff Deaths (cumulative)



# Student Cases Associated with Pre-K through Grade 12 School Buildings

Cases of COVID-19 associated with students attending school and hospitalizations, ICU hospitalizations, and deaths of staff working at a prekindergarten through grade 12 building while they were able to spread COVID-19. All adult cases are not routinely interviewed. These numbers include cases exposed in a school setting, cases exposed in other settings, and cases where the exposure setting was not confirmed. All Minnesota schools are represented including public, nonpublic, and tribal schools. Cases by week are by specimen collection date. Numbers listed as cumulative total are cumulative since Aug. 1, 2020.



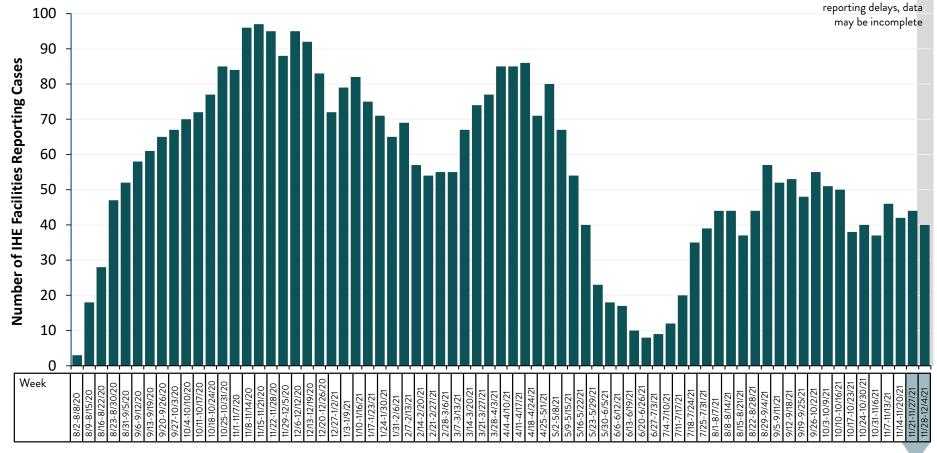
A list of School buildings reporting 5 or more cases of COVID-19 in students who were in the building while infectious during a two-week reporting period by county is available in the COVID-19 Weekly Report (https://www.health.state.mn.us/diseases/coronavirus/stats/index.html)

## Minnesota IHE Facilities Reporting Cases

Number of facilities that have had cases of COVID-19 in faculty, staff, and students working or enrolled at a Minnesota IHE while they were potentially exposed to or able to spread COVID-19. IHE include colleges, universities, and private career schools. Number of IHE Facilities reporting cases by week are by specimen collection date. Numbers listed as cumulative total are cumulative since Aug. 1, 2020.

154
Total IHE Facilities that have Reported at Least One Case (cumulative)

Due to the need to confirm reports and reporting delays, data may be incomplete

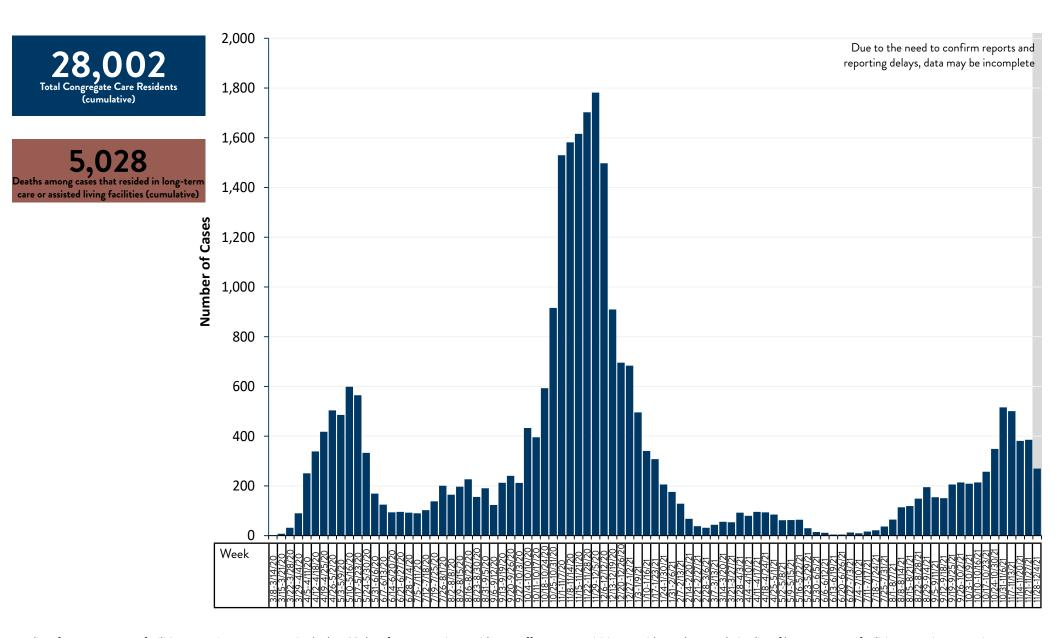


The IHE facility data will be changing in the coming weeks. This information is no longer collected for all cases.

Cases per IHE facility	Number of IHEs reporting cases 11/21-12/4/21
1-10 cases	43
11-30 cases	11
31-99 cases	0
≥100 cases	0
Total	54

## Resident Cases Associated with Congregate Care Settings

Cases of COVID-19 associated with residents living in congregate settings by specimen collection date. Congregate care settings include nursing homes, assisted living-type facilities, group homes, and other communal-living settings with a healthcare component.

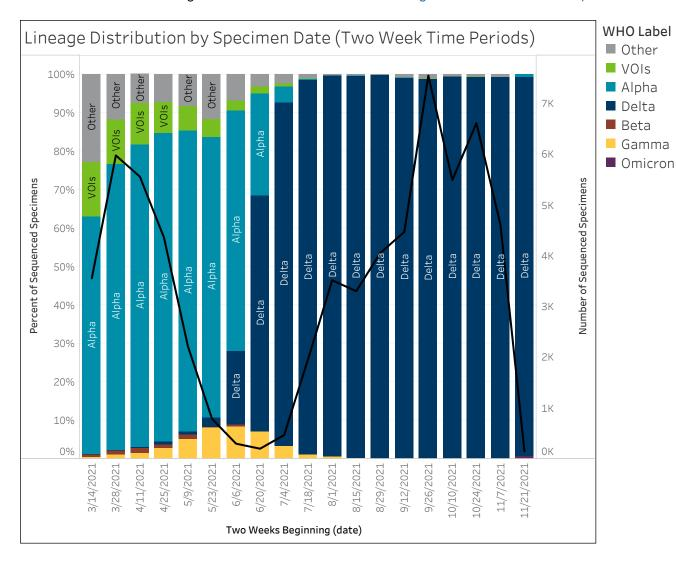


<sup>•</sup> A list of congregate care facilities reporting an exposure in the last 28 days from a case in a resident, staff person, or visiting provider and a cumulative list of long-term care facilities reporting a case in a resident, staff person, or visiting service provider are available on: <a href="Minnesota Situation Update for Coronavirus Disease 2019">Minnesota Situation Update for Coronavirus Disease 2019</a> (<a href="https://www.health.state.mn.us/diseases/coronavirus/situation.html">https://www.health.state.mn.us/diseases/coronavirus/situation.html</a>)

## SARS-CoV-2 Variants Circulating in Minnesota

Lineage distribution of SARS-CoV-2 variants in Minnesota. The line indicates number of specimens sequenced, while the bars show proportions of each variant identified.

SARS-CoV-2 Variants of Concern (VOC) are named using the World Health Organization (WHO) naming conventions, Variants of Interest (VOI) are included as a group. More information about naming variants can be found at <a href="https://www.who.int/en/activities/tracking-SARS-CoV-2-variants/">WHO: Tracking SARS-CoV-2-variants/</a>)

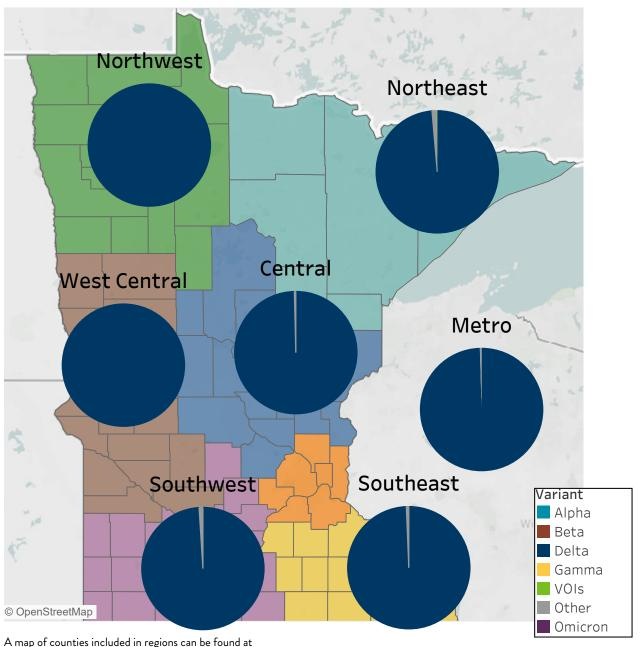


V	Variant Distribution Since 10/24/2021*					
Delta	B.1.617.2	83.82%				
	AY.3	15.65%				
	AY.1	0.02%				
Alpha	B.1.1.7	0.01%				
VOIs	B.1.526	0.01%				
Other	Other	0.49%				
Omicron	B.1.1.529	0.01%				

<sup>\*</sup>All VOI and VOC are included in this list, as well as any lineages that account for ≥1% of all specimens sequenced since 10/24/2021. All other lineages are included in the 'Other' category.

## SARS-CoV-2 Variants by Region

This map shows the distribution of variants across regions in the past 30 days for the cases that have been sequenced.



Region & Variant	Variant %	Region & Variant	Variant %
Northwest		Northeast	
Alpha	0.00%	Alpha	0.00%
Beta	0.00%	Beta	0.00%
Delta	100.00%	Delta	98.63%
Gamma	0.00%	Gamma	0.00%
Omicron	0.00%	Omicron	0.00%
Other	0.00%	Other	1.23%
VOIs	0.00%	VOIs	0.14%
West Central		Central	
Alpha	0.00%	Alpha	0.00%
Beta	0.00%	Beta	0.00%
Delta	100.00%	Delta	99.62%
Gamma	0.00%	Gamma	0.00%
Omicron	0.00%	Omicron	0.00%
Other	0.00%	Other	0.38%
VOIs	0.00%	VOIs	0.00%
Southwest		Southeast	
Alpha	0.00%	Alpha	0.00%
Beta	0.00%	Beta	0.00%
Delta	99.00%	Delta	99.36%
Gamma	0.00%	Gamma	0.00%
Omicron	0.00%	Omicron	0.00%
Other	1.00%	Other	0.64%
VOIs	0.00%	VOIs	0.00%
Metro			
Alpha	0.01%		
Beta	0.00%		
Delta	99.52%		
Gamma	0.00%		
Omicron	0.01%		
Other	0.45%		
VOIs	0.00%		

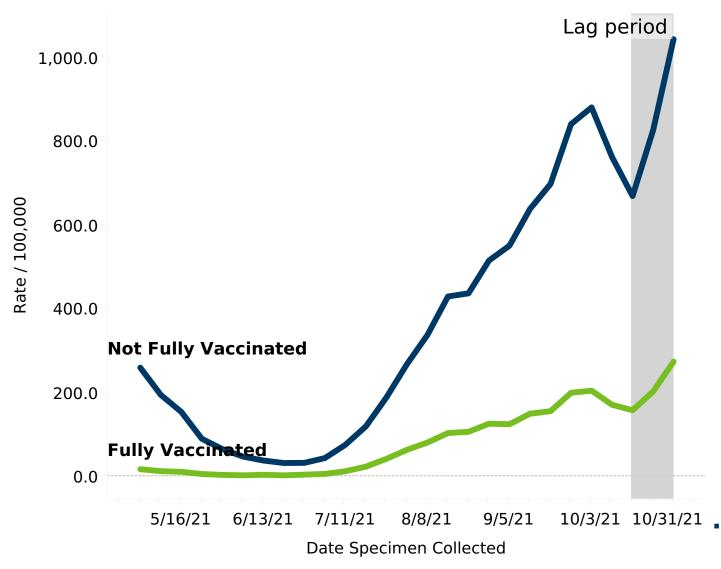
A map of counties included in regions can be found at

Map of Field Services Epidemiologists (https://www.health.state.mn.us/about/org/idepc/epis.html).

## Vaccine Breakthrough (VBT) Cases

Vaccine breakthrough cases are defined as Minnesota residents with a positive COVID-19 test result (PCR or antigen) with a symptom onset date (or collection date if asymptomatic) 14 or more days after they have completed all recommended doses of a COVID-19 vaccine. VBT data has a lag period of one month for reporting purposes and excludes the rates prior to May since vaccine was not readily available to all Minnesotans prior to that date.

The rate per 100,000 people is calculated as the number of fully vaccinated people who test positive for SARS-CoV-2 divided by the total number of fully vaccinated people, multiplied by 100,000.



3,295,436

Total number of fully vaccinated Minnesotans age 12 and older (as of the week beginning 10/31)

103,764
Total VBT Cases (cumulative)

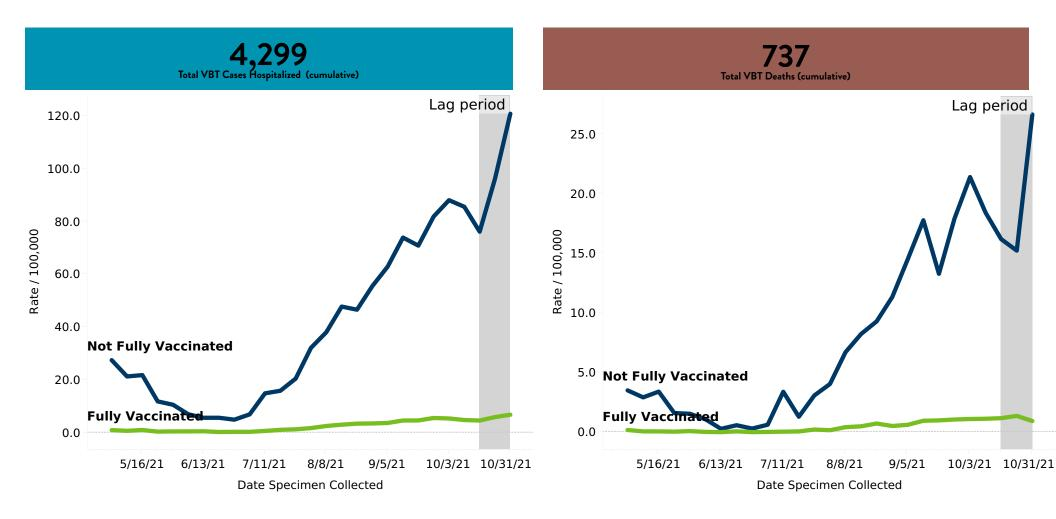
All VBT data in this report is as of 12/6/21

More information about vaccine breakthrough, and data updated every Monday are available on:

COVID-19 Vaccine Breakthrough Weekly Update (www.health.state.mn.us/diseases/coronavirus/stats/vbt.html)

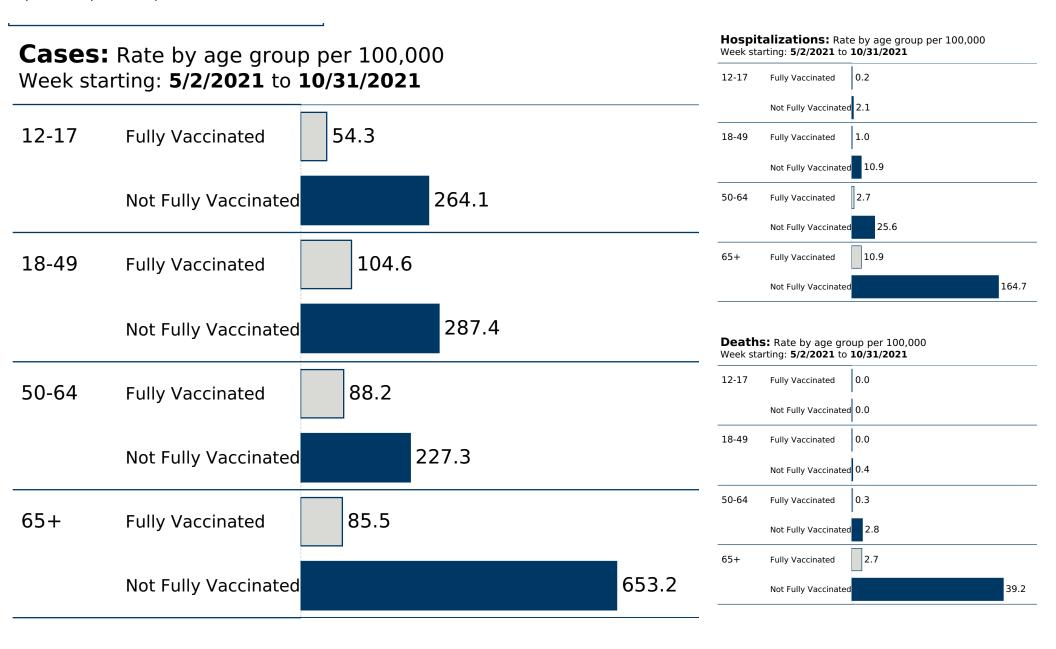
## **VBT** Hospitalizations and Deaths

These graphs show the rate of hospitalization and death among vaccinated and unvaccinated COVID-19 cases since vaccine was widely available to the general adolescent and adult population in May 2021. Fully vaccinated is defined as 14 or more days after they have completed all recommended doses of a COVID-19 vaccine.



#### VBT Cases, Hospitalizations, and Deaths by Age Group

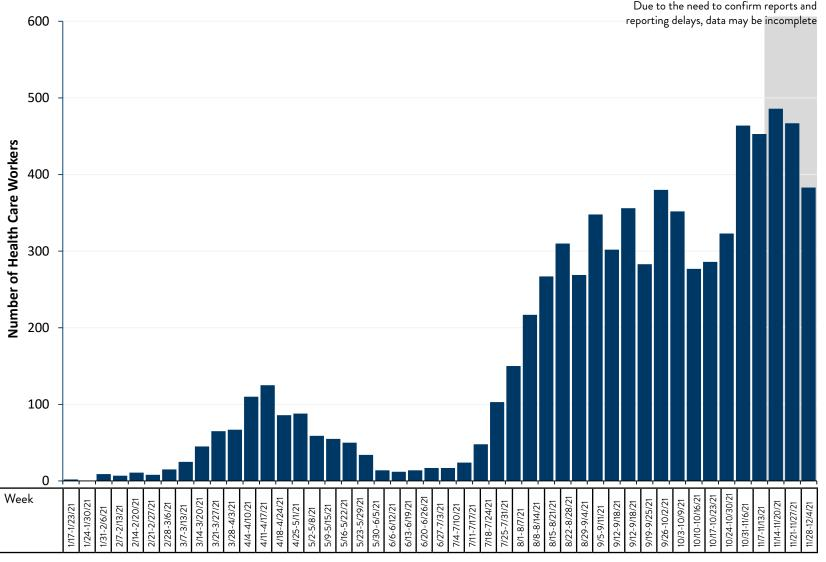
These graphs show vaccine breakthrough cases stratified by age to better illustrate the impact of COVID-19 across different age groups. Fully vaccinated is defined as 14 or more days after they have completed all recommended doses of a COVID-19 vaccine.



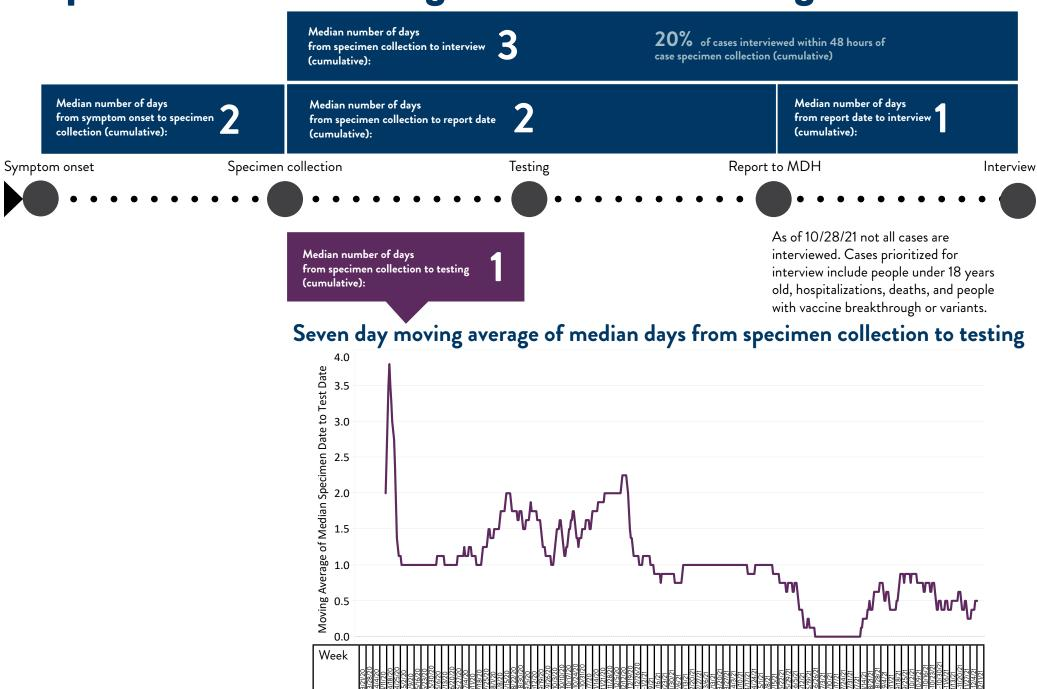
#### **VBT Cases among Health Care Workers**

These data are for all vaccine breakthrough cases who reported their occupation as health care staff in acute care or congregate care facilities. Vaccine breakthrough cases are defined as Minnesota residents with a positive test result (both confirmed and probable) with onset date (or specimen collection date if asymptomatic) 14 or more days post full vaccine series and no positive COVID-19 result in the 90 days prior to their COVID infection.





# Response Metrics: Testing and Interview Timing



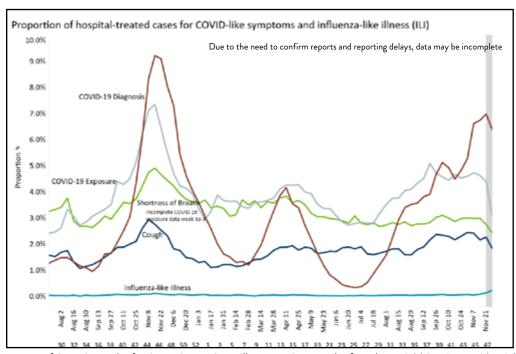
#### Syndromic Surveillance

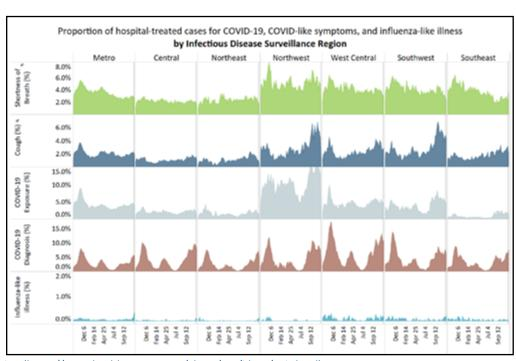
These syndromic surveillance data come from the Encounter Alert Service (EAS), which is utilizing an existing service to support and leverage the development of this activity. These data provide situational awareness to help inform public health decision making, resource allocation, and other actions.

Syndromic surveillance is a type of public health surveillance that uses near real-time data to help identify unusual activity that might need further investigation. These data help public health officials detect, monitor, and respond quickly to local public health threats and events of public health importance. The Minnesota Department of Health is currently using data on COVID-19-related symptoms and chief complaints reported during emergency department and inpatient hospital visits to identify trends. This data can provide an early signal that something is happening in a community with the outbreak even if case counts are not increasing at that time.

Data include emergency-department and inpatient hospital visits for COVID-like illness through December 4, 2021. Categories are based upon discharge diagnosis codes. Beginning with the November 27, 2020 Weekly COVID-19 report, conditions are reported from week 30 (July 20, 2020) forward due to a transition in data sources. The gray bar indicates a one week lag period in the data.

Through December 4, 2021, these data represent all patients from about 130 hospitals in Minnesota, covering approximately 88% of the hospital beds statewide. Efforts are underway to expand hospitals to more fully represent the state.



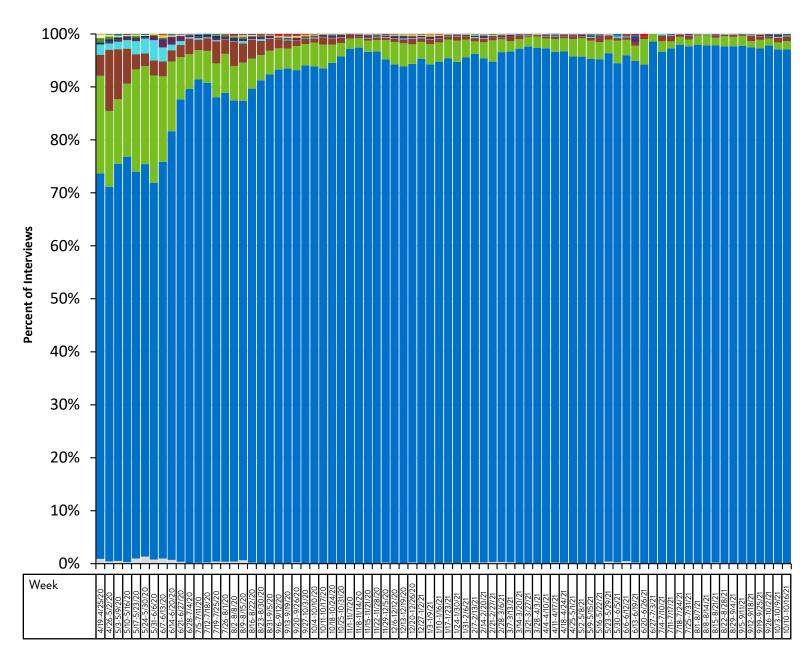


Map of Counties and Infectious Disease Surveillance Regions can be found on: Field Services Epidemiologists (https://www.health.state.mn.us/about/org/idepc/epis.html)

Minnesota Department of Health Weekly COVID-19 Report: Updated 12/9/2021 with data current as of 4 a.m. the previous business day unless specifically noted.

# Demographics: Interview Language (Archived)

Language needs for cases interviewed by specimen collection date week. It is assumed that any interview recorded as not needing an interpreter was conducted in English.



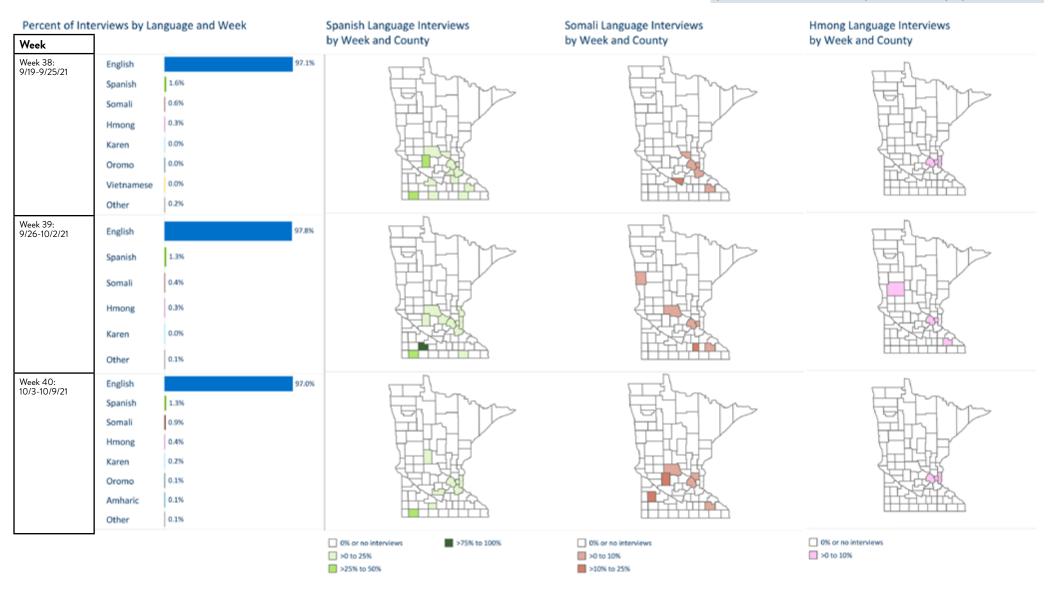
# This information is no longer collected for all cases, therefore this data will no longer be updated.

Language	Total % of Interviews		
_ Mandarin	<1%		
Cantonese	<1%		
Russian	<1%		
Arabic	<1%		
<ul><li>Vietnamese</li></ul>	<1%		
Laotian	<1%		
Amharic	<1%		
■ Oromo	<1%		
■ Hmong	<1%		
Karen	<1%		
■ Somali	1%		
Spanish	4%		
<ul><li>English</li></ul>	94%		
■ Other	<1%		

#### Interview Language by County of Residence (Archived)

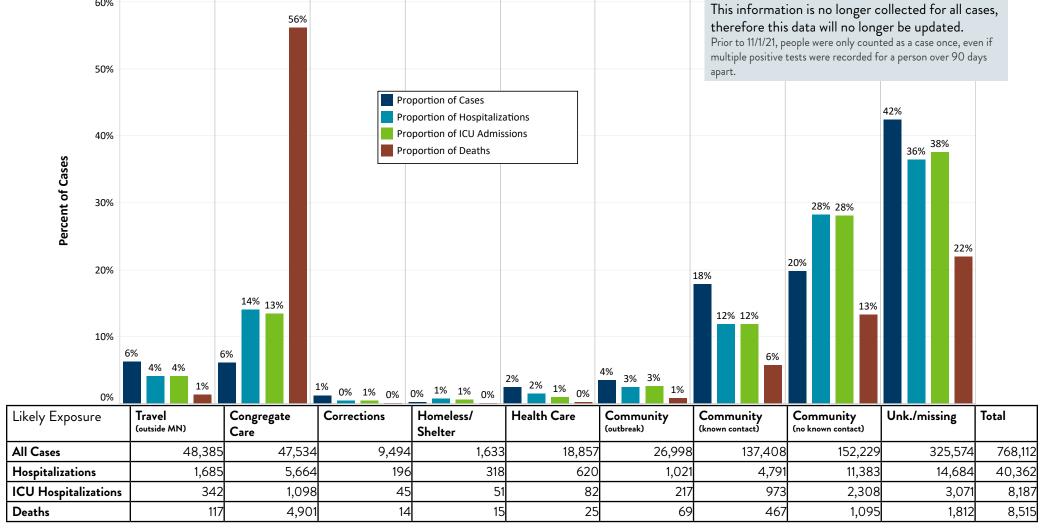
Percent of interviews by language and week of specimen collection by county of residence.

This information is no longer collected for all cases, therefore this data will no longer be updated.



#### Likely Exposure (Archived)

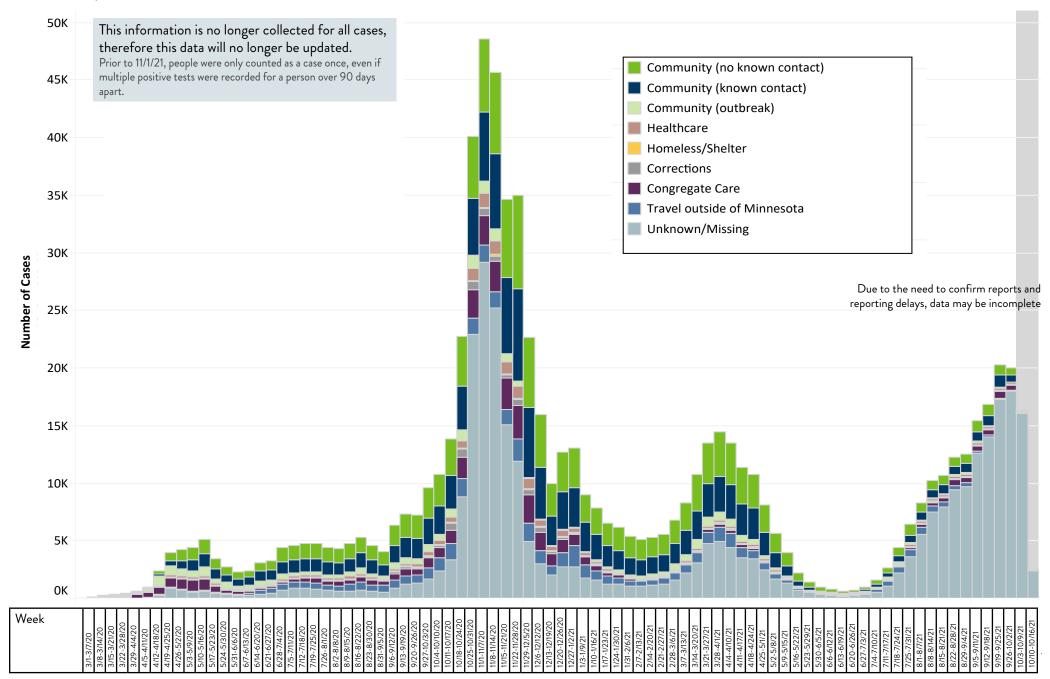
Likely exposure for confirmed and probable cases. Exposure data is collected at case interview. Cases are categorized according to a hierarchy following the order of exposure type: outbreak, travel, LTC staff and residents, corrections, homeless shelter, acute health care, community-exposure with known contact, community-no known exposure.



- Community (outbreak): Case was exposed to a known outbreak setting in Minnesota that is not also a congregate living setting (e.g., long-term care, corrections, shelter) or health care setting. This includes restaurant/bars, sports, worksites that are not living settings, etc.
- Travel: Case traveled outside of Minnesota in the 2 weeks before illness.
- Congregate Care Setting: Residents, and staff who are not part of a non-congregate care setting outbreak and did not have an exposure to a positive household member. Congregate care settings include long-term care facilities (LTCF), assisted living facilities, group homes, or residential behavioral health (RBH) facilities.
- Corrections: Inmates who were exposed while incarcerated, and staff of a jail/prison setting who are not part of a non-corrections outbreak and did not have an exposure to a positive household member.
- Homeless/Shelter: Residents/guests, and staff who are not part of a non-shelter outbreak and did not have an exposure to a positive household member.
- Health Care: Patients who were part of nosocomial outbreaks, and staff who are not part of a non-acute health care setting outbreak and did not have an exposure to a positive household member.
- Community (known contact with confirmed case): Case has a known exposure to a positive case and does not fit into any of the previous categories.
- Community (unknown contact with confirmed case): Case has no known exposure to a positive case and does not fit into any of the previous categories.

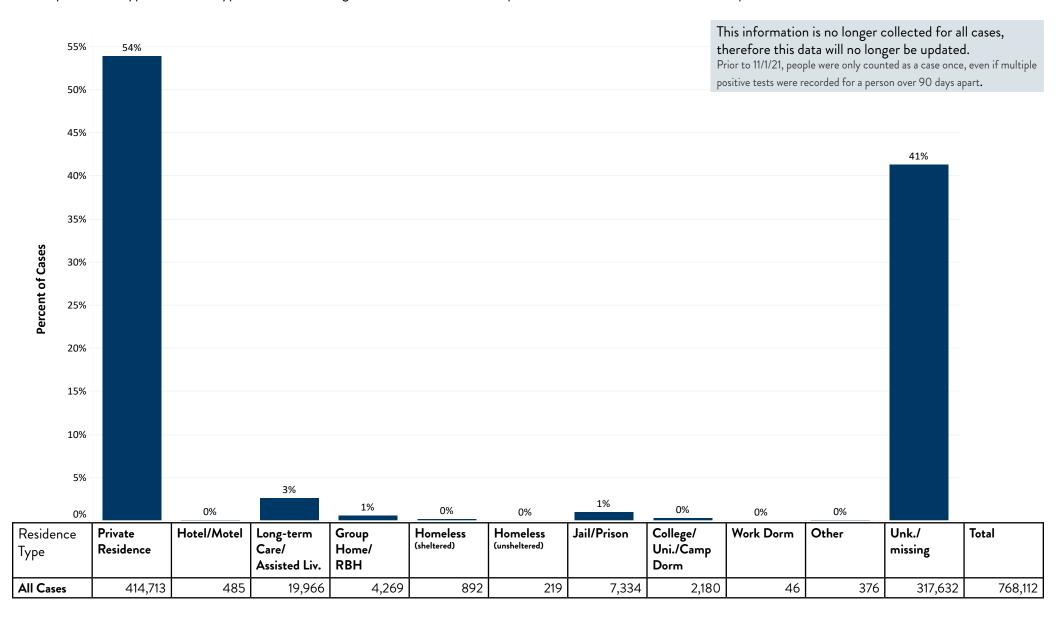
#### Cases by Likely Exposure and Specimen Collection Date (Archived)

Cases by likely exposure by specimen collection date. This chart shows how exposure to COVID-19 has changed over time during the pandemic in Minnesota. Numbers include confirmed and probable cases.



# Residence Type (Archived)

Cases by residence type. Residence type is collected during case interview and is self-reported. Numbers include confirmed and probable cases.



### Cases among Health Care Workers (Archived)

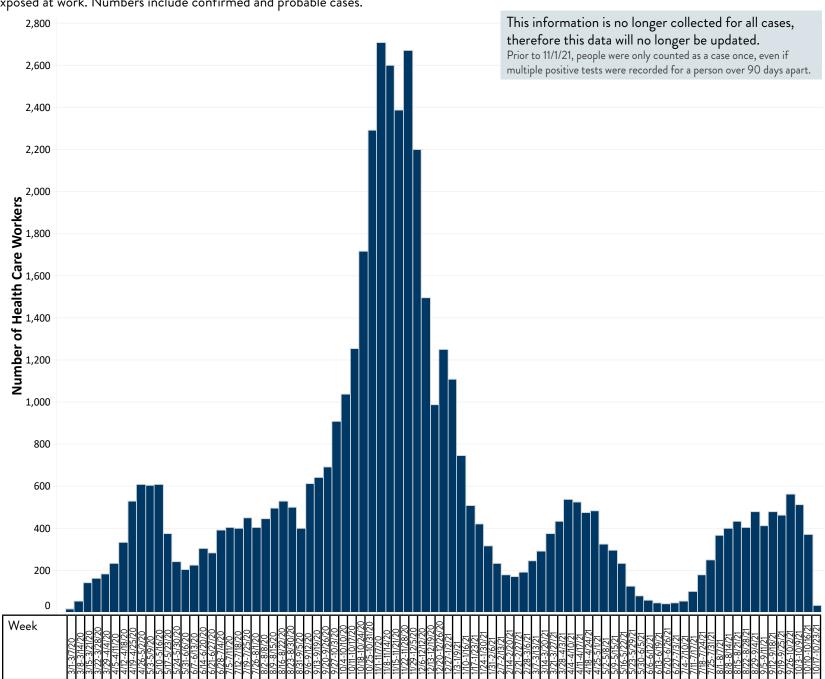
This data is for all cases who reported their occupation as health care staff in acute care or congregate care facilities. Not all cases who are health care workers were exposed at work. Numbers include confirmed and probable cases.



1,247
Total Health Care Staff Hospitalized (cumulative)

207
Total Health Care Staff Hospitalized in ICU
(cumulative)

Total Health Care Staff Deaths
(cumulative)



#### High Risk Exposures in Health Care Workers (Archived)

MDH works with health care facilities to monitor health care workers who have had high-risk exposures with known positive patients/residents, co-workers, or social contacts. This data shows high-risk exposures experienced by health care workers in Minnesota who have been in contact with individuals with confirmed COVID-19 and the percent of exposures that lead to a positive test within 14 days of high-risk exposure (coworker, household/social, patient or resident). This data does not capture the exposures of all health care workers who become COVID-19 cases.

16,816
High Risk Health Care Worker Exposures (cumulative)

The data shown here summarizes high-risk exposures that occurred from March 6, 2020 –October 20, 2021.

Health care workers had 16,816 documented high-risk exposures

52% exposures happened at home or in the community

48% of exposures occurred at work

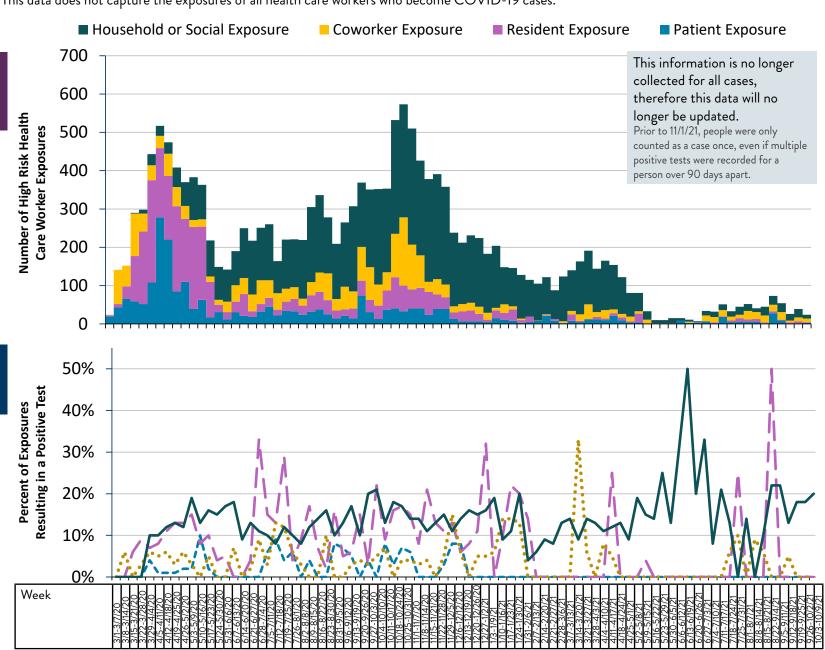
1,667

Total High Risk Health Care Worker Exposures
Reulting in a Positive Test (cumulative)

Risk of infection was highest after exposure at home or in the community

13% HCW tested positive after exposure to a positive household member or social contact

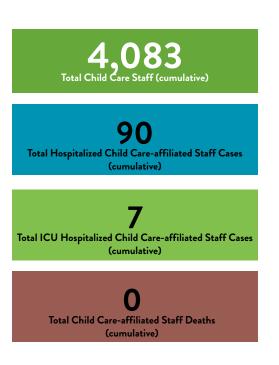
6% HCW tested positive after an exposure at work

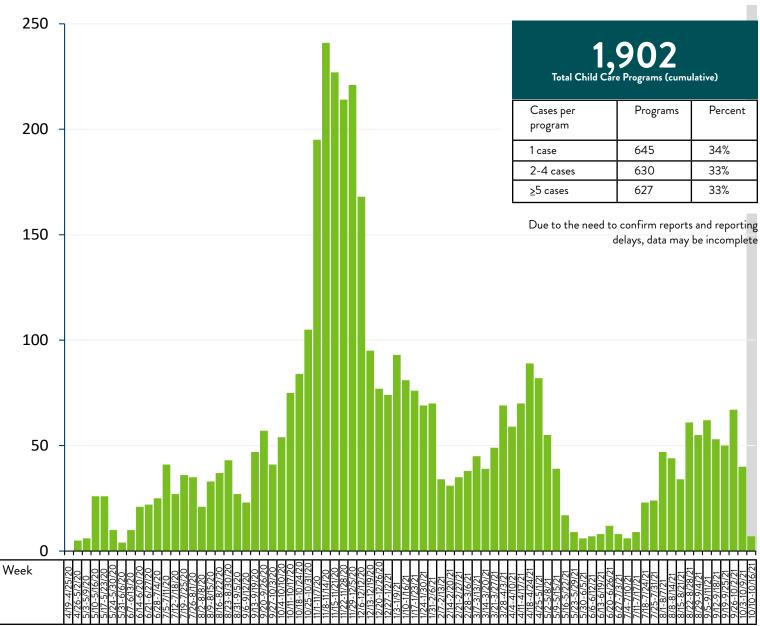


## Staff with Potential Exposure in Child Care Settings (Archived)

Cases of COVID-19 with potential exposure in child care settings by specimen collection date. Cases included staff that attended a child care program while infectious, or who test positive and attended a child care program that reported a confirmed case in the past 28 days. Child care programs included: licensed child care centers, certified centers, summer day camps, and school-age care during peacetime emergency. Does not include in-home child cares. Cases by week are by specimen collection date. Numbers include confirmed and probable cases.

This information is no longer collected for staff in child care settings.



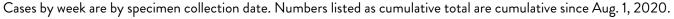


# Staff Cases Associated with Pre-K through Grade 12 School Buildings (Archived)

Cases of COVID-19 associated with school staff working in school at a prekindergarten through grade 12 building while they were able to spread COVID-19. These numbers include cases exposed in a school setting, cases exposed in other settings, and cases where the exposure setting was not confirmed. All Minnesota schools are represented including public, nonpublic, and tribal schools. Numbers include confirmed and probable cases.

This information is no longer collected for staff in Pre-K through Grade 12 Schools.

Prior to 11/1/21, people were only counted as a case once, even if multiple positive tests were recorded for a person over 90 days apart.





Total PreK-12 School Staff Cases (cumulative)

#### 235

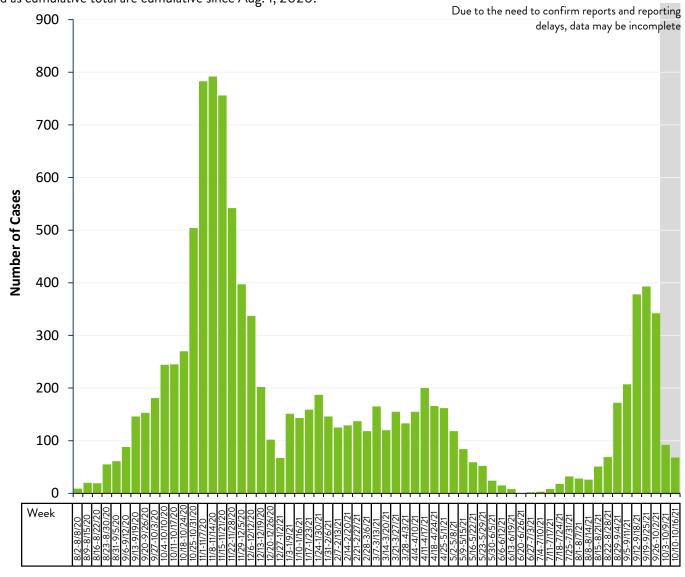
Total Hospitalized PreK-12-affiliated Staff Cases (cumulative)

47

Total ICU Hospitalized PreK-12-affiliated Staff Cases (cumulative)

13

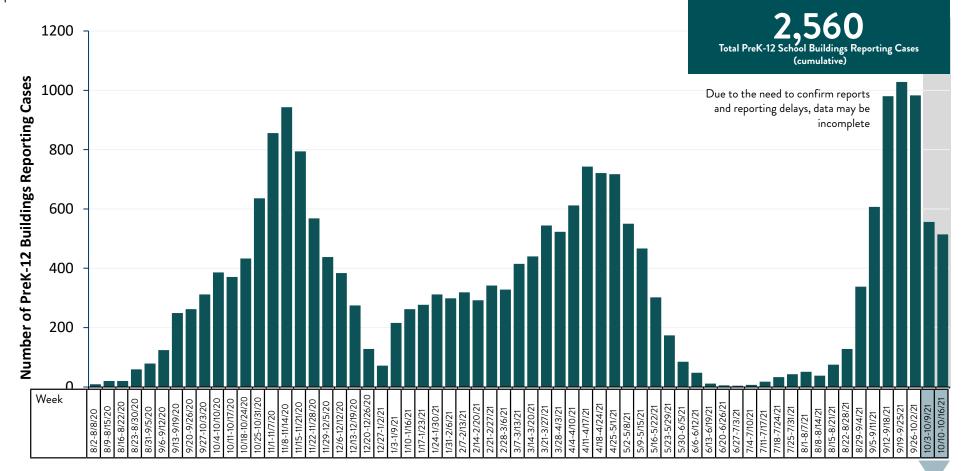
Total PreK-12-affiliated Staff Deaths (cumulative)



#### PreK-12 School Buildings Reporting Cases (Archived)

Schools included are public, non-public, and tribal schools. Number of school buildings reporting cases by week are by specimen collection date. Numbers listed as cumulative total are cumulative since Aug. 1, 2020. Numbers include confirmed and probable cases.

#### This data will no longer be updated.



Cases per building	Number of buildings reporting cases 10/3-10/16/21
1 case	405
2-4 cases	324
≥5 cases	99
Total	828

A list of School buildings reporting 5 or more cases of COVID-19 in students who were in the building while infectious during a two-week reporting period by county is available in the Minnesota Situation Update for Coronavirus Disease 2019 (https://www.health.state.mn.us/diseases/coronavirus/situation.html)

# Cases that have an Affiliation with Institutes of Higher Education (IHE) (Archived)

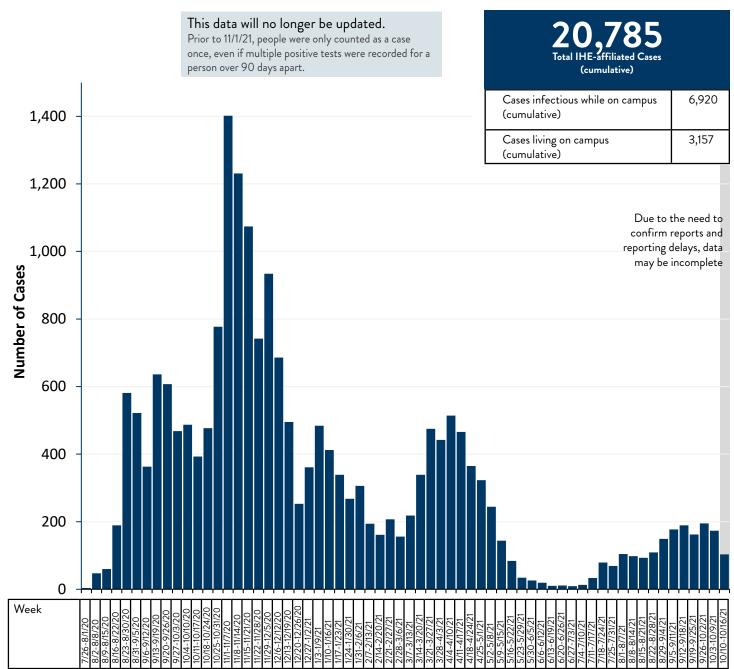
Cases of COVID-19 affiliated with faculty, staff, and students working or enrolled at a Minnesota Institute of Higher Education (IHE) while they were potentially exposed to or able to spread COVID-19. IHE include colleges, universities, and private career schools. Numbers include confirmed and probable cases.

Cases by week are by specimen collection date. Numbers listed as cumulative total are cumulative since Aug. 1, 2020.

183
Total Hospitalized IHE-affiliated Cases
(cumulative)

Total ICU Hospitalized IHE-affiliated Case (cumulative)

Total IHE-affiliated Deaths
(cumulative)



### Staff Cases Associated with Congregate Care Settings (Archived)

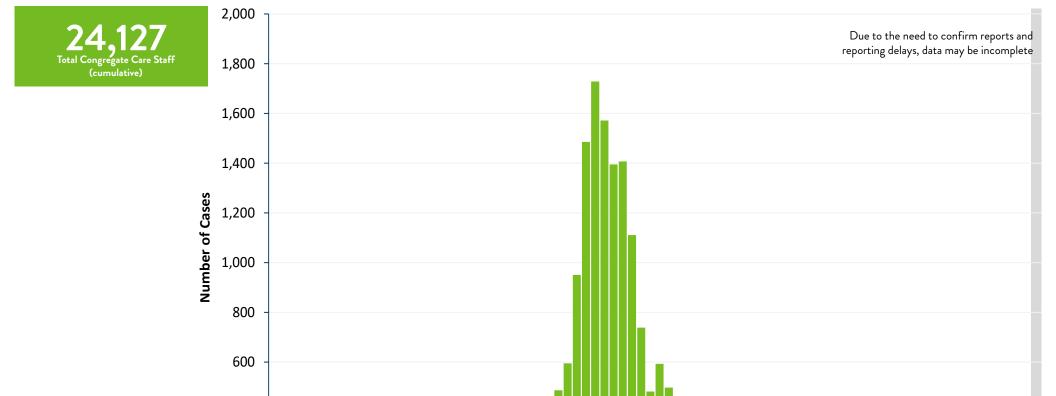
Cases of COVID-19 associated with staff living in congregate settings by specimen collection date. Congregate care settings include nursing homes, assisted living-type facilities, group homes, and other communal-living settings with a healthcare component. Numbers include confirmed and probable cases.

400

200

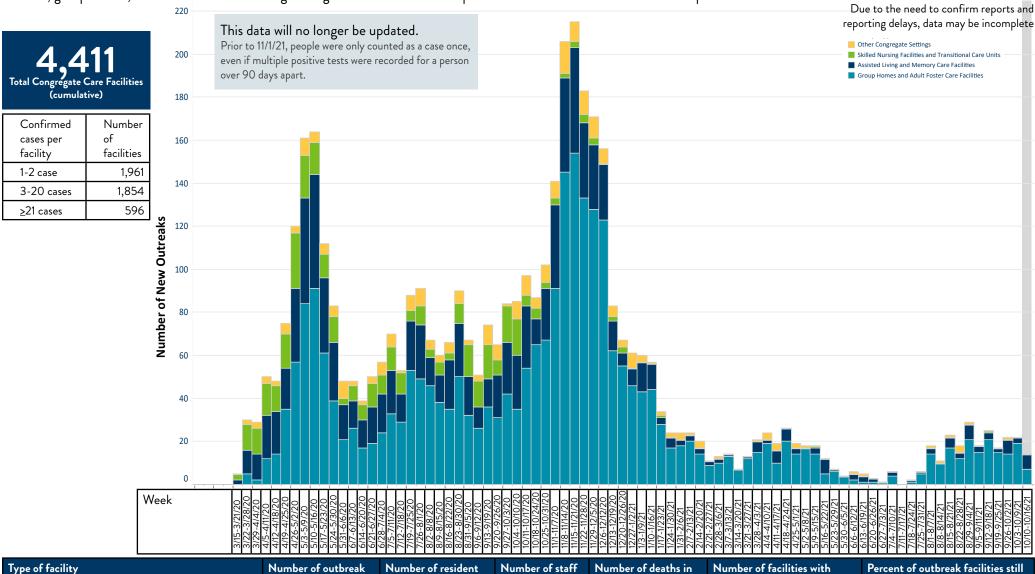
Week

This information is no longer collected for staff in Congregate Care Settings.



#### Congregate Care Facility Outbreaks (Archived)

Congregate care facilities with confirmed cases in residents, staff, and visiting providers by specimen date. Congregate care settings include nursing homes, assisted living-type facilities, group homes, and other communal-living settings with a healthcare component. Numbers include confirmed and probable cases.



Type of facility	Number of outbreak facilities	Number of resident cases	Number of staff cases	Number of deaths in resident cases	Number of facilities with active outbreaks	Percent of outbreak facilities still experiencing an active outbreak
Skilled Nursing Facilities and Transitional Care Units	368	12,715	12,395	3,110	210	57%
Assisted Living and Memory Care Facilities	1,081	8,758	7,185	1,584	209	19%
Group Homes and Adult Foster Care Facilities	2,738	2,863	4,862	116	136	5%
Other Congregate Care Settings	265	1,648	1,527	24	41	15%

A list of congregate care facilities reporting an exposure in the last 28 days from a case in a resident, staff person, or visiting provider and a cumulative list of long-term care facilities reporting a case in a resident, staff person, or visiting service provider are available on: <a href="COVID-19 Weekly Report">COVID-19 Weekly Report (https://www.health.state.mn.us/diseases/coronavirus/stats/index.html)</a>